CANTON CITY COUNCIL

President Kristen Bates Aylward

<u>Council At Large</u>: James Babcock - **Asst. Majority Leader** Louis Giavasis Crystal Smith

> Mailing Address: 218 Cleveland Ave. SW Canton, Ohio 44702 (330) 489-3223 www.CantonOhio.gov



Ward Council Members:

Greg Hawk, Ward 1 Brenda Kimbrough, Ward 2 Jason Scaglione, Ward 3 Chris Smith, Ward 4 Robert Fisher, Ward 5 Jonathan Cooks, Ward 6 John Mariol, Ward 7 - **Majority Leader** Richard Sacco, Ward 8 Frank Morris, Ward 9

Final Agenda September 30, 2024 7:00 PM

Roll Call: Eleven Members Present

Motion to Excuse Members: President Bates Alyward and Member Morris Absent

Invocation: Chris Smith, Ward 4 Council Member

Pledge of Allegiance: President Pro Tem Mariol

AGENDA CORRECTIONS & CHANGES: (Suspended Rule 22A to add 2nd Rdg O#13 - O#23; O#14 Adopted As Amended on 2nd Rdg)

PUBLIC HEARINGS: None

OLD BUSINESS: None

PUBLIC SPEAKS: Jessica Griffith, Destinee Jackson, Veronica Early, Williemeana Jackson, Cassandra White and Sierra Mason spoke about the ongoing policing incidents that are going on in the city and about a change in police policies. Tanak Ben Dikh Khlila spoke about needing financial support to compete in a championship event and was looking for resources to help. David Kerestes spoke about USC 18 Sec 242 about the unsafe living conditions that he had endured within the city. Roger Gates and Daniel Gates spoke about constitutional rights and how those rights aren't being used to support the public. Michael Eisenhauer spoke about the injustice in the municipal courts and how he was treated poorly at a police stop. Justin Nicely spoke and called out the justice system for incidents involving his freedom and children. Faten Odeh spoke about the ongoing tragedies in Gaza and asked the Council to rethink a Ceasefire Resolution.

INFORMAL RESOLUTIONS: None

COMMUNICATIONS:

1. Req statement of services for 2904 Market Ave N - 2024 Annexation. - Annexation Chairman Morris

- 2. Req statement of services for 2050 Central Ave SE 2024 Annexation. Annexation Chairman Morris
- Req D5J D6 liquor permit trf from Shulas Restaurant Canton LLC Suite 101 & Patio to HOF Village Concessions II LLC Suite 101 & Patio @ 2101 Hall of Fame Way NW, (Ward 7). - Liquor Control Div
- 4. Req new D5 liquor permit for HOF Village Concessions II LLC @ 2101 Hall of Fame Way Nw, (Ward 7). Liquor Control Div
- 5. Auth Council Clerk to certify list of unpaid and delinquent charges for board up/clean up/demolition servs to Stark County Auditor; emergency. Safety Director Perry
- 6. Req to update non-owner-occupied registration and incorporate SMHA in the registration process. Safety Director Perry
- 7. Auth Council Clerk to certify list of unpaid and delinquent charges for water, sewer, and/or sanitation servs to Stark County Auditor; emergency. Service Director Highman
- 8. Req 34th St NW area Water Main Replacement and Road Way Improvement Proj. -Change Order No. 2 - Final; emergency (Approp trsf to 4501 207067 34th St Area Wtr Mn Repl Proj. - other). - Service Director Highman
- 9. Auth receipt of Fair Housing Assistance Grant Funds fr HUD; amend O#61/2024; emergency (Supp approp to 2215 505010 Fair Housing Dept other). Serivice Director Highman

FIRST READINGS:

- 10. Auth Mayor or Serv Dir. to enter into Job Creation and Retention agrmt with Schauer Group; emergency. Community & Economic Development Committee
- 11. Amend O#10/2024 as amended, Classification Plan management & non-bargaining unit personnel (Water Dept. and WRF); emergency. Personnel Committee
- 12. Auth Mayor, Serv. Dir., or other City Official to enter contracts for exchange of real estate with the Board of Education of CCSD; emergency. Community & Economic Development and Public Safety & Thoroughfares Committee

*Ordinances and Formal Resolutions for First Reading Vote

SECOND READINGS: (SUSPENDED RULE 22A TO ADD 2ND RDG O#13 - O#23; O#14 ADOPTED AS AMENDED)

13. Amend Chpt 1131, Definitions of Title Seven and Chpt 1147, Permitted Uses -Business and Industrial Zoning Districts of Title Thirteen of Cod Ord. - JUD <u>PUB</u> <u>HRG 10/7/24 @ 7:00 pm</u>

14. **AMENDED AS**

191/2024 Amend approp O#61/2024; emergency (Various Approp Trfs and Supp Approps). – FIN*

- Auth vacating portion of 6th St NW right of way; approve replat of Lot 43540; emergency (Canton Palace Theater @ 605 Market Ave N, Ward 2). - PS&T <u>PUB</u> <u>HRG WAIVED</u>
- 16. Approve replat of Lots 17525,17526,17530,17531,17532,17533,17534, 17535, 17672, 30635, Part of Lots 17527,17528,17529, and Part of Outlots 366 and 368; emergency (Anthony Gattuso @ 1800 19th St NE, Ward 9). PS&T
- 17. Auth replat of Lots 14562, 14563, and 14564; emergency (Canton for All People @ 417 423 Brown Ave NW, Ward 1). PS&T
- 18. Auth replat of part of Lot 9298 and part of Lot 9299; emergency (Canton of All People @ 910 Fulton Rd NW, Ward 1). PS&T
- 19. Auth replat of part of Lots 24593 and 24594; emergency (Habitat for Humanity @ 300 Henrietta Ave NE, Ward 4). PS&T
- 20. Auth replat of part of Lot 4681 and all of Lots 4679 and 4680; emergency (Habitat for Humanity @ 300 Tyler Ave SE, Ward 4). PS&T
- 21. Auth replat of part of Lot 3623 and 3624; emergency (Habitat for Humanity @ 200 Tyler Ave SE, Ward 4). PS&T
- 22. Auth replat of part of Lots 3592 and 3593 and all of Lot 3594; emergency (Habitat for Humanity @ 2040 Tuscarawas St. E, Ward 4). PS&T
- 23. Auth setting salary of Adamaris Cortes, Recruitment & Marketing Specialist @ 5% above current salary; (Civil Service Dept) emergency. PER

*Ordinances and Formal Resolutions for Second Reading Vote

THIRD READINGS:

- 24. <u>**192/2024**</u> Auth resurfacing and minor bridge maintenance on several structures on US 30; emergency.
- 25. <u>**193/2024**</u> Auth Mayor or Serv. Dir. to submit substantial amend to city's 2023 & 2024 Annual Action Plan to HUD; enter contracts for timely expenditure of ESG program funds; enter contract for effective operation of prog during grant period; emergency.
- 26. <u>**194/2024**</u> Auth Mayor or Saf Dir. to advertise, receive bids, award, and enter contracts for purch of one F-450 truck and custom equip; emergency.

COMMITTEE MEETINGS:

Monday, October 7, 2024 in Council Chambers @ 6:45 PM

Community & Economic Development Committee

Personnel Committee Public Safety & Thoroughfares Committee

MISCELLANEOUS BUSINESS: None

ADJOURNMENT: 7:52 PM

THE NEXT REGULAR COUNCIL MEETING: MONDAY, OCTOBER 7, 2024 @ 7:00 PM



President of Council Kristen Bates Aylward

Councilmembers-At-Large

James Babcock, Assistant Majority Leader Louis Giavasis Crystal Smith

Ward Councilmembers

Ward 1 **Greg Hawk** Ward 2 Brenda Kimbrough Ward 3 **Jason Scaglione** Ward 4 **Chris Smith** Ward 5 **Robert Fisher** Ward 6 J. Nate Cooks Ward 7 John Mariol, Majority Leader Ward 8 **Richard Sacco** Ward 9 Frank Morris

Council Office City of Canton, Ohio 218 Cleveland Ave S.W. P.O. Box 24218 Canton, Ohio 44701-4218 September 26, 2024

To: Phil Schandel, Assistant Law Director

FROM: Frank Morris, Annexation Chairman

SUBJECT: 2904 Market Ave N-2024 Annexation

I am respectfully requesting that you initiate legislation for The Statement of Services - 2904 Market Ave N - 2024 Annexation located in Plain Township.

This will be a Type 2 Expedited Annexation by Petition.

Thank You, Frank Morris Annexation Chairman

CITY OF CANTON, OHIO



WILLIAM V. SHERER II, MAYOR

September 26, 2024

Frank Morris Annexation Chairman Canton City Council

Dear Councilman Morris:

I am respectfully requesting of you to initiate an ordinance for the Statement of Services for The 2904 Market Ave N - 2024 Annexation located in Plain Township.

This will be a Type 2 Expedited Annexation by Petition.

The Petition will be filed with the Board of County Commissioners on or about October 29, 2024.

Please address your correspondence to Assistant Law Director Phil Schandel, as he is our legal counsel for annexation.

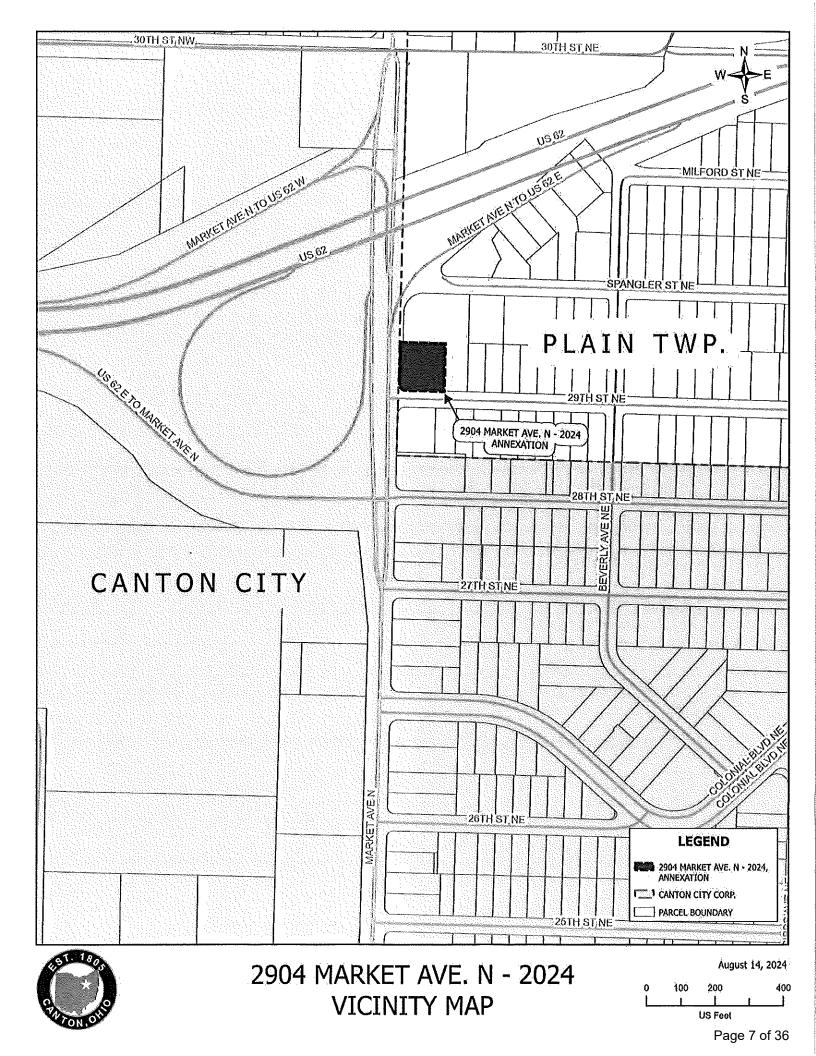
Thank you.

Sincerely,

Matt Bailey Agent for the Petitioner



218 Cleveland Ave. SW - Canton, OH 44702



130124 Ct ANALY



President of Council Kristen Bates Aylward

Councilmembers-At-Large

James Babcock, Assistant Majority Leader Louis Giavasis Crystal Smith

Ward Councilmembers

Ward 1 **Greg Hawk** Ward 2 Brenda Kimbrough Ward 3 **Jason Scaglione** Ward 4 **Chris Smith** Ward 5 **Robert Fisher** Ward 6 J. Nate Cooks Ward 7 John Mariol, Majority Leader Ward 8 **Richard Sacco** Ward 9 Frank Morris

Council Office City of Canton, Ohio 218 Cleveland Ave S.W. P.O. Box 24218 Canton, Ohio 44701-4218 September 26, 2024

To: Phil Schandel, Assistant Law Director

FROM: Frank Morris, Annexation Chairman

SUBJECT: 2050 Central Ave SE - 2024 Annexation

I am respectfully requesting that you initiate legislation for The Statement of Services – 2050 Central Ave SE – 2024 Annexation located in Canton Township.

This will be a Type 2 Expedited Annexation by Petition.

Thank You, lorris Annexation Chairman

CITY OF CANTON, OHIO



WILLIAM V. SHERER II, MAYOR

September 26, 2024

Frank Morris Annexation Chairman Canton City Council

Dear Councilman Morris:

I am respectfully requesting of you to initiate an ordinance for the Statement of Services for The 2050 Central Ave SE - 2024 Annexation located in Canton Township.

This will be a Type 2 Expedited Annexation by Petition.

The Petition will be filed with the Board of County Commissioners on or about October 29, 2024.

Please address your correspondence to Assistant Law Director Phil Schandel, as he is our legal counsel for annexation.

Thank you.


Sincerely,

Matt Bailey Agent for the Petitioner



218 Cleveland Ave. SW - Canton, OH 44702

Phone: 330.489.3283 · www.cantonohio.gov



€____ OHIO DIVISION OF LIQUOR CONTROL 6608 TUSSING ROAD, P.O. BOX 4005 REYNOLDSBURG, OHIO 43068-9005 (614)844-2360 FAX(614)844-3166

9130124 Otto

NOTICE TO LEGISLATIVE AUTHORITY

		TO
3890999	TRFO	HOF VILLAGE CONCESSIONS II LLC SUITE 101 & PATIO
02 01 2024		ZIÔI HÀLL ÔF FÀME WAY NW CANTON OH 44718
09 16 2024		CANTON ON 77715
D5J D6		
76 055 B F32	056	r
		FROM 09/18/2024
8115372 PERMIT NUMBER	. TYPE	SHULAS RESTAURANT CANTON LLC
02 01 2024		SUITE 101 & PATIO 2101 Hall of Fame Way NW -Canton oh 44718
09 16 2024		
D5J D6		·
76 055	PT ND.	



.

T a

MAILED	09/18/2024	RESPONSES MUST BE POSTMA	RED NO LATER TH	1AN. 10	/21/2024	
		IMPORTANT NO	-			
PLEASE COMPLETE AND RETURN THIS FORM TO THE DIVISION OF LIQUOR CONTROL WHETHER OR NOT THERE IS A REQUEST FOR A HEARING.						
		ALL INQUIRIES	. <u> </u>	rrfó	3890999	
I Charl And I			(TRANSACTION &	NUMBERO		
		(MUST MARK ONE OF TH	IE FOLLOWING	G)		
		DN THE ADVISABILITY OF I				HAT
	D NOT REQUEST A H DU MARK A BOX?	EARING - EAR	ONSIDERED A	LATE I	RESPONSE.	
PLEAS	E SIGN BELOW AND	MARK THE APPROPRIATE	BOX INDICATI	NG YOU	JR TITLE:	
(Signat	ure)	(Title)- Clerk of	County Commissione	r	(Date)	
		Clerk of	City Council	-		
		🔲 Township	Fiscal Officer			
	CLERK OF CAN 218 CLEVELAN CANTON OHIO	TON CITY COUNCIL D AV SW 44702				

.

.

NOTICE TO LEGISLATIVE AUTHORITY

38909990005	NEW	HOF VILLAGE CONCESSIONS II LLC
	L_IYPE_	-2101 HALL OF FAME WAY NW CANTON OH 44718
18 28 2024		
D5PERMIT_CLASSES		
	179	
		FROM 09/18/2024
PERMIT NUMBER .	TYPE	
FILING DATE		
PERMIT_CLASSES		
	IPT NO.	



RESPONSES MUST BE POSTMARKED NO LATER THAN. 10/21/2024 MAILED 09/18/2024 **IMPORTANT NOTICE** PLEASE COMPLETE AND RETURN THIS FORM TO THE DIVISION OF LIQUOR CONTROL WHETHER OR NOT THERE IS A REQUEST FOR A HEARING. 3890999-0005 R NEW REFER TO THIS NUMBER IN ALL INQUIRIES TRANSACTION & NUMBER) (MUST MARK ONE OF THE FOLLOWING) WE REQUEST A HEARING ON THE ADVISABILITY OF ISSUING THE PERMIT AND REQUEST THAT THE HEARING BE HELD IN OUR COUNTY SEAT. IN COLUMBUS. WE DO NOT REQUEST A HEARING. DID YOU MARK A BOX? IF NOT, THIS WILL BE CONSIDERED A LATE RESPONSE. PLEASE SIGN BELOW AND MARK THE APPROPRIATE BOX INDICATING YOUR TITLE: (Title) - Clerk of County Commissioner (Oate) (Signature) Clerk of City Council Township Fiscal Officer CLERK OF CANTON CITY COUNCIL 218 CLEVELAND AV SW CANTON OHIO 44702





September 25, 2024

Canton City Council Council Office Canton, OH 44702

RE: Delinquent Board Up/Clean Up/Demolition Charges

Dear Madam President and Honorable Members:

Attached is a list of unpaid and/or delinquent charges for Board Ups/Clean Ups/Demolition services owed to the City of Canton for the month of June 2024, **\$31,801.00** and August 2024, **\$28,431.00**. Notices were mailed to all property owners involved, informing them that the delinquent amounts would be certified to their property taxes if payment was not made. We are asking for **second reading** passage.

Therefore, I hereby request legislation that does the following:

- 1. Authorizes the Clerk of Council to certify the attached list of unpaid and delinquent charges for Board Ups/Clean Ups/Demolition services to the Stark County Auditor to be entered upon the tax duplicate to be a lien upon such land from the date of entry to be collected as other taxes and assessments.
- 2. Authorizes the Clerk of Council to delete any property owners' names or adjust the dollar amounts owed if applicable prior to certification to the County Auditor provided that the Director of Public Safety and/or her designee provides documentation to do so.
- 3. Authorizes the Clerk of Council to correct any typographical errors.
- 4. Declares this ordinance to be an emergency measure.

Please do not hesitate to contact me if you have any questions. Thank you for your consideration.

Respectfully,

Andros milling

Andrea Perry Director of Public Safety

cc: William V. Sherer II, Mayor Andrea Perry, Director Public Safety Charles J. Corcoran, CBO Mark Crouse, Finance Director John Slebodnik, Chief Deputy Auditor Jason Reese, Law Director J.R. Rinaldi, Chief of Staff



Phone: 330,489.3283 - www.cantonohio.gov

JUNE 2024

≥
E
lou l
ŭ
¥
g
S.
5
SU
เอ
ii
Ħ
ē
rtme
Ę
g
Ð
e
ldii
i
ЗС.
_
nton
H
, M
5
5
\geq
Ð
-

ſ												
PARCEL	LOT#	OWNER NAME	ADDRESS OR LOCATION	OWNER ADDRRESS	Ē	STATE	ZIP	Type of service	Date of service	Details of service	Invoice #	Total Charges
BOARD UPS					10 10 10 10 10 10 10.		BRANK AND					
232351	8012-50 X 102.5'NWC	Michael D Schnebelen	1344 Rowland Ave NE	P O Box 9522	Canton	R	44711	Board up	3/20/2024	Board up	7669	\$ 207.00
228878	7964- 18.57'WE;7965- 13.71'EE	Eddie H Hmeidan	1003 Sherlock Pl NE	8103 Columbus Rd	Louisville	Ю	44641	Board up	4/22/2024	Board up	7693	\$ 274.00
228287	21221 WH	Vianney Holdings LLC	1225 Concord Ave SW	223 N Broadway	New Philadelphía	Ю	44663	Board up	4/25/2024	Board up	7694	\$ 304.00
220175	17868 WH	Tom Woosnam	1435 12th St NW	334 Edmore Rd	Fairlawn	ЮН	44333	Board up	5/4/2024	Board up	7695	\$ 254.00
215274	20406 WH	Larry R Coberly	1536 Eastview Ave NE	1536 Eastview Ave NE	Canton	ы	44705	Board up	5/4/2024	Board up	7696	
225657	HM 15761	Keneth T Bailey	500 15th St NE	500 15th St NE	Canton	Ь	44714	Board up	3/5/2024	Board up	7651	
211785	8174 WG	Palladium- Broomwell Holdings LLC		7th Floor Boulton House	Manchester	NK	МІЗНҮ	Board up	5/8/2024	Board up	7698	
CLEAN UPS								1991 1287 1286 1686 1797 1797				
NONE												
							·					
DEMOS												
231140	OL 379 .19A	George A Sloneker	1671 Harrisburg Rd NE	1371 Kingsgate Dr	Carmel	NI	46032	House Demo	3/11/2024	House Demo	7655	\$ 12,170.00
205765	30071 WH	Donna M Whelan	2318 E Tuscarawas St	P O Box 130601	Carlsbad	G	92013	House Demo	3/14/2024	House Demo	7657	
220446	13044 41 X 100 SW	Lori Slicker	2921 8th ST NW	2921 8th St NW	Canton	НО	44708	House Demo	2/22/2024	House Demo	7658	\$ 14,210.00
236087	15340 40 NE	Chelle I Inman	3110 Glen Pl NW	717 The O'Jays Pkwy NE	Canton	но	44704	Demo	2/28/2024	Comm Demo	7654	\$ 42,672.00
202471	HM 1919	Elizabeth Gause	222 Hazlett Ave NW	2342 18th St SW	Canton	R	44706	Garage Demo	3/12/2024	Garage Demo	7656	\$ 2,240.00
215915	3978 10 NS;3979- 27.5 SS	Franklin Perrine & Kurt Hexamer	1326 Worley Ave NW	1720 4th St NE	Canton	ъ	44704	House Demo	3/14/2024	House Demo	7659	-
214936	22997 WH	Heidî Randell	512 Gobel Ave SE	512 Gobel Ave SE	Canton	Ю	44707	Garage Demo	3/22/2024	Garage Demo	7666	\$ 2,995.00
227626	24447 WH	Samuel Ransome	2004 Roosevelt Ave NE	15100 Oak St	Dolton	Ы	60419	House Demo	3/21/2024	House Demo	7664	\$ 9,475.00
201001	5170 WH	Kenneth & Diana Bonam	1133 Prospect Ave SW	1133 Prospect Ave SW	Canton	но	44706	Garage Demo	4/9/2024	Garage Demo	7676	\$ 2,200.00
209075	19431 WH	Otis & Jacqueline Sexton	2249 15th St NE	2427 6th St NW	Canton	но	44708	House Demo	3/28/2024	House Demo	7674	\$ 20,794.00

JUNE 2024

City of Canton Building Department Liens to Stark County

1

4

1940-60 × 99'SEGrace Newell & Eloise Woods1411 3rd St SE1408 3rd St SE1572-33X47/MPMary Turner315 Young Ave SE103 John Walker Cir #D1572-33X47/MPMary Turner315 Young Ave SE103 John Walker Cir #D0 L 217 .07ADennis & Nancy Johnstone725 Camden Ave SW9145 Georgetown St13034 & 13035William G Smith1708 Rowland Ave NE1708 Rowland Ave NE15695 WHVirgil & Estrella King2919 6th ST NW2919 6th ST NW15695 WHJuan Francisco609 Hyke Ct SE1410 Hylton Ave9391 WHFrederick D Hall415 Warner Rd SE415 Warner Rd SE6312 WHFrederick D Hall415 Warner Rd SE415 Warner Rd SE
1572-33X44'MP OL 217 .07A 13034 & 13035 - 35'SMP EA 17695 WH 9391 WH 6312 WH

Ĩ

~

AUGUST 2024

August 2024 City of Canton Building Department Liens to Stark County

;

PARCEL	*10]	OWNER NAME	ADDRESS OR LOCATION	OWNER ADDRRESS	anv	STATE	4IZ	Type of service	Date of service	Details of service	Invoice #	Total	Total Charges
BOARD UPS													
244867	11000- 12'WE;11001- 26'EE	Christopher & Monique Privara	2235 13th St NE	1113 Lawn Ave SW	Canton	НО	44706	Board up	6/15/2024	Board up	7737	ŝ	184.00
227101	2021,2022,2023- 30'MPEA	Matthew & Freda Smith	705 8th St NE	703 8th St NE	Canton	но	44704	Board up	6/14/2024	Board up	7736	\$	274.00
243294	7895-40'WE;7896- 64.5'WE;40799,4	Robert & Saily Becker	1826 2nd St SE	86 Carlton Dr	Akron	НО	44312	Board up	6/15/2024	Board up	7738	\$	169.00
229423	4004 WH	Thomas Caldwell	916 14th St NW	1160 Wildwood Dr	Orangeburg	SC	29115	Board up	6/15/2024	Board up	7742	Ş	187.00
234845	1516-35'FR WMP	Jessica Jelks	1030 Spring Ave NE	898 Woodward	Akron	но	44310	Board up	6/14/2024	Board up	7743	Ş	187.00
209451	4849-45X110'NS	Helen Coffy & Jeffrey Sams	406 Hazlett Ave NW	406 Hazlett Ave NW #1	Canton	но	44708	Board up	6/25/2024	Board up	7744	Ş	736.00
246238	1971- 11.5'SE;1972,1973 ,1974,1975	Menegay Machine & Tool Co	800 Walnut Ave NE	1716 Woodland Ave NW	Canton	Ю	44703	Board up	6/26/2024	Board up	7745	s	341.00
221697	3544 31'SMP	Premier Homes Inc	309 Bromo Ct NE	P O Box 36715	Canton	Ю	44735	Board up	7/5/2024	Board up	7751	ŝ	718.00
214052	3543-E 1/2 OF N 1/2	Tyler D Lord & Jessica R Shaw	1722 4th St NE	P O Box 9532	Phoenix	AZ	85068	Board up	7/5/2024	Board up	7752	\$	1,020.00
204061	2443 S 1/2	Lucielle Frazier	1007 Sth St NE	1007 5th St NE	Canton	НО	44704	Board up	6/26/2024	Board up	7753	Ş	187.00
235348	4708 WH	Palladium- Broomwell Holdings LLC	1225 Shorb Ave NW	7th Floor Boulton House	Manchester	Я'n	М1 З НҮ	Board up	7/16/2024	Board up	7756	\$	348.00
234600	17606 WH	David S Marks	1124 Piedmont Ave NE	1124 Piedmont Ave NE	Canton	НО	44704	Board up	7/8/2024	Board up	7761	ŝ	207.00
214052	3543-E 1/2 OF N 1/2	Tyler D Lord & Jessica R Shaw	1722 4th St NE	P O Box 9532	Phoenix	AZ	85068	Board up	7/6/2024	Board up	7762	ŝ	207.00
214697	OL 156.08A WH	Juliette Bradford	1515 Lippert Rd NE	1515 Lippert Rd NE	Canton	НО	44705	Board up	7/23/2024	Board up	7765	Ş	331.00
221913	3093-27.50'NE	Palladium- Broomwell Holdings LLC	816 High Ave NW	7th Floor Boulton House	Manchester	NK	YH S LM	Board up	7/24/2024	Board up	7766	\$	207.00
200194	21423 WH	Gary Aguridakis	1710 Superior Ave NE	1710 Superior Ave NE	Canton	но	44705	Board up	7/30/2024	Board up	7767	ŝ	359.00
CLEAN UPS													
NONE							I					L	T
								_					1

AUGUST 2024

August 2024 City of Canton Building Department Liens to Stark County

•

				The second s
Canton OH 44705	2958 Kirby Ave NE		1119 Sandal Pi NE	Javon Torrence 1119 Sandal Pl NE
E Waynesburg OH 44688	5620 Wayneburg Dr SE		1900 Tanner Ave SW	John & Mary 1900 Tanner Ave SW Gallentine
Canton OH 44703	1111 11th St NW		409 12th St NE	Shawna Becker 409 12th St NE
Canton OH 44710	2525 Grigsby Pl SW		2525 Grigsby Pl SW	Margaret L Marcrides 2525 Grigsby Pi SW
Canton OH 44709	825 36th St NW		1140 McKinley Ave SW	Richard L Everhart 1140 McKinley Ave SW
Canton OH 44709	254 19th St NW		1223 Shorb Ave NW	Joan Colmery 1223 Shorb Ave NW
Louisville DH 44641	P 0 Box 521		1917 Bryan Ave SW	Kevin S McCauley 1917 Bryan Ave SW
Canton OH 44707	5304 Cleveland Ave S	N	2106 Navarre Rd SW 5	
North Canton OH 44720	5638 Thursby Rd		907 Greenfield Ave SW	Michael Stolicny & 907 Greenfield Ave SW John & Eloise Carol
98 Houston TX 77396	4830 Wilson Rd #300-198	83	1930 7th St NE 483	
Canton OH 44705	1605 Wooster Ave NE	7	0 Wooster Ave NE 1	
		1		

.



WILLIAM V. SHERER II, MAYOR

CITY OF CANTON, OHIO



September 25, 2024

Canton City Council Council Chambers Canton, Ohio 44702

RE: Proposal to update non-owner-occupied registration and incorporate SMHA in the registration process.

Dear Madam President and Honorable Members:

The Building and Code Enforcement Department, over the last several years, has expanded inspection and enforcement for both residential and non-residential housing. The staff time and resources devoted to these activities are insufficient to offset the cost, given the age of the housing stock and volume of inspections and enforcement activities. We are proposing reasonable increases in the registration fees.

Additionally, experience has demonstrated that there is a significant drain on resources for the inspection and enforcement of city code on properties owned and maintained by Stark County Metropolitan Housing (SMHA). We feel a full exemption of fees is no longer justified.

Therefore, I hereby request legislation that does the following:

- 1. Adjust the non-owner-occupied registration from \$80.00 to \$110.00 per unit.
- 2. Remove the SMHA exemption from non-owner-occupied registration.
- 3. Implement non-owner-occupied registration fee of \$80.00 per unit for SMHA owned properties.

Please do not hesitate to contact me if you have any questions. Thank you for your consideration.

Respectfully,

10100 h peny Andrea M. Perry

Director of Public Safety

cc: William V. Sherer II, Mayor Jason Reese, Law Director John Slebodnik, Chief Deputy Auditor Charles J. Corcoran, Chief Building Official J.R. Rinaldi, Chief of Staff



Phone: 330.489.3283 - www.cantonohio.gov





September 20, 2024

Canton City Council Council Office Canton, OH 44702

RE: Delinquent Charges for Water, Sewer, and/or Sanitation Services Certified to the County Auditor

Dear Madam President and Honorable Members:

Attached is a list of unpaid and/or delinquent charges for water, sewer, and/or sanitation services that are owed to the City of Canton. This includes both active and inactive accounts. Notices were mailed to all property owners involved, informing them that the delinquent amounts would be certified to their property taxes if payment was not made. The Stark County Auditor has requested that the final list of accounts to certify be submitted to them no later than November 29, 2024. The Utility Billing Office is working to get all accounts on a payment plan or paid in full. Those accounts that are paid in full, or on an approved plan, will be removed from the final certification list. Additionally, please note that this is the fourth year that we are now able to certify sanitation charges when the amount owed is greater than \$250.00.

Therefore, I hereby request legislation that does the following:

- 1. Authorizes the Clerk of Council to certify the attached list of unpaid and delinquent charges for water, sanitation and sewer services to the Stark County Auditor to be entered upon the tax duplicate to be a lien upon such land from the date of entry to be collected as other taxes and assessments.
- 2. Authorizes the Clerk of Council to delete any property owners' names or adjust the dollar amounts owed if applicable prior to certification to the County Auditor provided that the Director of Public Service and/or his designee provides documentation to do so.
- 3. Authorizes the Clerk of Council to correct any typographical errors.
- 4. Declares this ordinance to be an emergency measure.

Please do not hesitate to contact me if you have any questions. Thank you for your consideration.

Respectfully John M. Highman, Jr.

Director of Public Service

cc: William V. Sherer II, Mayor Tyler Converse, Superintendent of Water John Slebodnik, Chief Deputy Auditor Jason Reese, Law Director



Phone: 330,489.3283 - www.cantonohio.gov

9150124 CTI

WILLIAM V. SHERER II, MAYOR

Acct	Owner
27260-002 13810-007	12TH AND MARKET LLC 1832 14TH ST STRATEGIC MANAGEMENT AND INVESTMENTS
9554135-001	
47461-004	22 DEGREES EAST LLC
19776-005 44250-004	2401 TUSCARAWAS LLC 301 TUSCARAWAS LLC
44250-004	301 TOSCARAWAS LLC 305 PROPERTY MANAGEMENT LLC
53432-002	400 MCKINLEY AVE LAND TRUST
34144-002	429 PROPERTIES LLC
22801-005	444 TEAM LLC
26804-005 967-003	4TH STREET HOLDINGS LLC 885OREGON LLC
9195-003	885OREGON LLC
14021-007	AAA VISION ENTERPRISE INC
10586-006 16479-003	AARON BARTOW AARON CULBERTSON
1711-002	AARON WESTRICH
5097-003	AARON WESTRICH
3219-002	AARON WOOLF
6987-003 21570-006	ABSOLUTE BEST INVESTMENTS LLC ACM PRIME PROPERTIES
16694-005	ACORN ASSET INVESTMENTS LLC
6065-005	ACORN ASSET INVESTMENTS LLC
	ACORN ASSET INVESTMENTS LLC
31146-003 28857-002	ADAM BOLYARD ADAM FULTZ
3274-005	ADCP LP
3791-007	ADCP LP
22906-002	ADDIE ALLAN
28345-003 5837-002	ADELPHIA PROPERTIES LLC ADRIAN BURT
30622-003	AKP PROPERTIES LLC
38336-001	ALDINO DIMASSIMO
10087-001	ALDINO DIMASSIMO
40884-001 10037-001	ALDINO DIMASSIMO ALDINO DIMASSIMO
10085-002	ALDINO DIMASSIMO
10183-005	ALEJANDRO CARDENAS
5229-003	ALEXA FLORES
878-003 31956-001	ALEXIS PATTERSON ALFRED HAIDET
1420-002	ALICE ERB
17635-002	ALICE MCLEOD
1188-007 3700-003	ALISHA MCMILLAN ALPINE VENTURES LLC
39549-003	ALYSSA CAPUANO
24093-004	AMANDA DEPASQUALE
35537-005	AMANDA DRAKE
21896-006 4776-002	AMANDA LUCCHESI AMANDA MILLER
15907-004	AMAZING GRACE PROPERTIES LLC
19057-004	AMAZING GRACE PROPERTIES LLC
15307-005	AMAZING GRACE PROPERTIES LLC
15908-004 4859-008	AMAZING GRACE PROPERTIES LLC AMBER ALLEN
8936-002	AMBER BUCHER
38128-004	AMIE HORNING
22258-007	AMOS L KAUFFMAN TRUSTEES
2875-002 22242-002	ANDERSON BREWSTER ANDREA ASBERRY
23661-006	ANDREA BANDI-CAIN
17492-003	ANDREA PAUMIER
8009-002	ANGELA KIRKMAN
39992-002 14067-006	ANGELA NEAL ANIAH CORNER
1822-002	ANIKA TOOTLE-SMITH
22439-005	ANITA DOLAN
19567-002	ANN GATES
21910-002 32832-004	ANN WATTS ANNA LAEMMERT
25244-002	ANNIE WALLACE
25957-003	ANTHONY ASH
23979-003	ANTHONY BECHER
16638-004 47227-007	ANTHONY BILLINGS ANTHONY BROWN
27911-004	ANTHONY COSENTINO
11077-003	ANTHONY SCHOOLEY III
26665-003 21343-001	ANTHONY WEST ANTIONETTE MERANDES
21343-001 16589-003	ANTONIO MALDONADO
34032-005	APERTA PROPERTIES LLC
31359-005	
11916-004	APRIL ARCHER-BAILEY

Serv_Add	Serv_CityStateZip			SWR 21.12	SAN 0
114 12TH ST NE 1832 14TH ST SE	CANTON OH 44704 CANTON OH 44707	210.89 114.52	186.37 28.78	21.12	0
1852 1411 31 3E 1851 STEINWAY BLVD SE	CANTON OH 44707	540	375	20,40	ő
1904 EASTBRANCH CIR NE	CANTON OH 44705	358.1	238.35	0	0
2401 TUSCARAWAS ST E	CANTON OH 44707	708.54	44.29	49.81	607,64
3001 TUSCARAWAS ST W	CANTON OH 44708	971.57	246,45	39.37	645.65
1505 ST ELMO AVE NE	CANTON OH 44705	343.82	50.77	65.47	0
400 MCKINLEY AVE NW APT A	CANTON OH 44702	109.19	32.51	44.29	0
1607 KOLP PL NW	CANTON OH 44709	218.23	25.54	35,69	0
2438 INDIANA WAY NE	CANTON OH 44705	105.87	35.52	43.08	0 0
1015 4TH ST NW	CANTON OH 44703 CANTON OH 44706	402.61 1327.8	42.49 174.82	57.02 281.63	860.26
600 DUEBER AVE SW 1714 7TH ST NW-16	CANTON OH 44708	620.88	70.55	90.91	000.20
1717 5TH ST SE	CANTON OH 44707	301.22	102.45	109.28	õ
1001 BROAD AVE NW	CANTON OH 44708	91.01	15.59	21.6	o
1219 17TH ST NE	CANTON OH 44705	88.64	13.64	19.27	0
233 LAWN AVE SW	CANTON OH 44706	343.72	65.63	85.63	C
1538 FREDERICK AVE SW	CANTON OH 44705	289.76	49.45	47.97	0
621 INGRAM AVE SW	CANTON OH 44710	158.02	59.09	71.77	0
4865 ARBOR RD SW	CANTON OH 44710	758.44	627.31	0	0
2109 INDIANA WAY NE	CANTON OH 44705	25.4	8.23	9.91	0
1602 SPRING AVE NE	CANTON OH 44714 CANTON OH 44710	384.58 316.85	38.73 55.24	50.59 69.97	0
1307 ROSLYN AVE SW 1414 PIPER CT NW	CANTON OH 44703	199,42	50.26	65.81	ő
1428 MCGREGOR AVE NW	CANTON OH 44703	425.46	112.27	120.26	0
906 22ND ST NW	CANTON OH 44709	472.88	71	86.9	0
528 MARYLAND AVE SW	CANTON OH 44710	421.06	70.03	78.12	0
914 SHADYSIDE AVE SW	CANTON OH 44710	329.51	33,78	45.1	0
2537 INDIANA WAY NE	CANTON OH 44705	570,76	105.36	126.67	323.45
612 ALTA PL NW	CANTON OH 44703	647.44	193.01	229.56	0
1460 HOUSELAVE SE	CANTON OH 44707	60.58	13.19	17,56	0
1426 LOUISIANA AVE NW	CANTON OH 44703	175.07	22.81	31.92	0
3907 TUSCARAWAS ST W	CANTON OH 44708	796.4	330.8 249.99	460.5 344.54	0
115 AULTMAN AVE NW 3907 TUSCARAWAS ST W SAN-S	CANTON OH 44708 CANTON OH 44708	597.93 396.56	243.55	0	396.56
122 POPLAR AVE NW 24	CANTON OH 44708	243,46	32.37	37,24	0
121 AULTMAN AVE NW	CANTON OH 44708	236.49	51.54	63.93	0
203 LINCOLN AVE NW	CANTON OH 44708	4905.13	1545.44	1992.86	1338.08
1707 STARK AVE SW	CANTON OH 44706	284.97	26.5	35.54	0
612 PROSPECT AVE SW	CANTON OH 44705	84.57	21,61	27.3	0
608 WILSON PL NW	CANTON OH 44703	44.76	6.89	9.73	0
1237 GREENFIELD AVE SW	CANTON OH 44706	386.27	69.96	79.87	0
1662 SHRIVER AVE NE	CANTON OH 44705	264.87	23.24	31.64	0
1022 DUEBER AVE SW	CANTON OH 44706	81.16	12.5	17.24	0
927 MARYLAND AVE SW	CANTON OH 44710 CANTON OH 44708	134.23 39,45	43,1 37,75	37.89 0	ŏ
4833 17TH ST NW 2534 KIRBY AVE NE	CANTON OH 44705	690.47	199.19	225.91	253.01
706 32ND ST NW	CANTON OH 44709	65.65	17.24	21,91	0
1700 EDWARDS AVE NE	CANTON OH 44705	336.45	74.14	77.45	0
1534 STARK AVE SW	CANTON OH 44706	43.11	6.65	9.18	0
628 LAWRENCE RD NE	CANTON OH 44704	1044.84	464.28	570.36	0
1920 MAPLE AVE NE	CANTON OH 44714	376.65	82.97	89.95	0
1427 7TH ST NE	CANTON OH 44704	197.69	36.89	29.73	0
624 LAWRENCE RD NE	CANTON OH 44704	25	15	10	0
1653 HAMMOND AVE SW	CANTON OH 44706	262.37	52.91	69.9	0
1238 MANOR AVE SW	CANTON OH 44710	461.19		0 31.2	0
1408 VIOŁA PKWY NW 1908 TAFT AVE NE	CANTON OH 44708 CANTON OH 44705	208.79 575.24	101.3	124.48	ŏ
1145 CLARENDON AVE SW	CANTON OH 44710	479.52		113,04	260.63
2322 21ST ST NE	CANTON OH 44705	168,12			0
3322 DIVISION ST NE	CANTON OH 44705	163.92		56.67	0
1123 27TH ST NE	CANTON OH 44714	358.73		62.9	D
4907 PICCADILLY ST SW	CANTON OH 44706	359.43	145.6	0	0
4600 14TH ST NW	CANTON OH 44708	128.83	177.46	0	0
506 WARNER RD SE	CANTON OH 44707	180.25		61.31	0
209 SMITH AVE SW	CANTON OH 44706	593.82		198.2	0
2112 23RD ST NE	CANTON OH 44705	425.27		70.79	0
1945 2ND ST NE	CANTON OH 44704	226.81			0
1700 TAFT AVE NE 2425 45TH ST NW	CANTON OH 44705 CANTON OH 44709	133.65 18.08			
3816 ROOT AVE NE	CANTON OH 44705	349.91			
4735 TANGLEWOOD CIR NE	CANTON OR 44714	57.29		16.91	ŏ
2654 DALEFORD AVE NE	CANTON OH 44705	229.21		31.92	
1606 CHERRY AVE NE	CANTON OH 44714	183,98			
4124 TANNYBROOKE LN NW UNIT A	CANTON OH 44718	123.04			
245 21ST ST NW	CANTON OH 44709	74.12	20.72	26,13	Ô
2918 2ND ST NW	CANTON OH 44708	599.59			
1216 4TH ST NW	CANTON OH 44703	1289.27			
2931 GILBERT AVE NE	CANTON OH 44705	361.52		84.3	
1201 14TH ST NE	CANTON OH 44705	318.07			0
1711 OAKMONT ST NW	CANTON OH 44709	81.16			
1224 DOUGHERTY PL NW	CANTON OH 44703 CANTON OH 44708	283.19 233.5			
2705 NICHOLAS PL NW	CHILDIT 011 44/08	200.0	20.04	25,50	v

25691-005	ARCH STONE DEVELOPMENT LLC	2552 CATHY DR NE	CANTON OH 44705	145.2	73.68	0
		2501 45TH ST NW		158.65	262,52	0
32815-002	ARCH STONE PROPERTIES LLC		CANTON OH 44709			
48597-002	ARCH STONE REAL ESTATE LLC	6222 MIDDLEBRANCH AVE NE	CANTON OH 44721	373.87	344.82	0
23200-004	ARKADIAN GROUP LLC	2505 WILLOWROW AVE NE	CANTON OH 44705	89.52	13.78	19.46
32244-005	ARKADIUSZ BIALOBREZESKI	1111 7TH ST NW	CANTON OH 44703	303.61	66.64	44.29
13302-003	ARON SHANKLE	4925 TIOGA ST NW	CANTON OH 44708	357.24	178.03	0
	ASHARAE TRAVIS	715 HARRIET AVE NW	CANTON OH 44703	490.23	85,33	85.18
32400-010						
18564-008	ASHAWNTE MCDEW	1331 MAPLE AVE NE	CANTON OH 44705	432.49	72.84	99.05
24219-004	ASHAWNTE MCDEW	2536 AVALON AVE NE	CANTON OH 44705	396.86	67.11	70.01
19528-006	ASHLEY SMITH	110 MONROE AVE NE	CANTON OH 44704	458	149.24	188.65
		1148 HAWTHORNE AVE SW	CANTON OH 44710	363.81	87.01	90.04
7753-004	ASHLEY WILLIAMS					
5262-003	ASSET PROPERTIES MGMT CO LLC	1721 HAMMOND AVE SW	CANTON OH 44706	248.02	59,98	63.61
30747-002	AUGUSTINE WADIAN	816 14TH ST NW	CANTON OH 44703	291.2	59.72	69.75
27495-004	AUSTIN LARGUSA	501 11TH ST NW	CANTON OH 44703	92.48	14.43	19.93
42487-004	AUSTIN LARGUSA	503 11TH ST NW	CANTON OH 44703	44.78	13.97	17.37
						28.98
29041-006	AUSTIN LARGUSA	2040 SHORB AVE NW	CANTON OH 44709	133,12	21.63	
32862-006	AYDRIK FORD	2504 WINTON PL NW	CANTON OH 44709	276.83	263.23	0
14279-003	BABB TONE	2028 TUSCARAWAS ST E	CANTON OH 44707	821.04	135.79	147.44
25738-001	BARBARA DANIELS	2527 CATHY DR NE	CANTON OH 44705	652.67	433.05	0
		321 GIRARD AVE NE	CANTON OH 44704	56.74	13.63	16,92
19969-003	BARBARA NELSON					
52358-002	BARBARA RIDLEY	937 GARFIELD AVE SW	CANTON OH 44706	253.85	61.83	80.2
18102-005	BARBARELLA NICHOLAS	1615 OLIVE PL NE	CANTON OH 44705	468.87	70.17	87.62
4799-006	BARKHEIMER REALTY LTD	1513 16TH ST SW	CANTON OH 44706	414.76	56.9	75.87
		410 47TH ST NW	CANTON OH 44709	261.87	48,33	61.29
44114-001	BEAU CROXTON					
39636-004	BEAU LINDESMITH	1840 WEXFORD CIR NW	CANTON OH 44708	106.76	101.66	0
8369-007	BENJAMIN LUKE	3906 215T ST SW	CANTON OH 44706	224.74	212.02	0
23365-001	BERNARD ROSS JR	2233 MORRIS AVE NE	CANTON OH 44705	411.83	76.13	82.17
14051-001	BERNICE SISTRUNK	1804 5TH ST SE	CANTON OH 44707	390.43	140.04	169.42
						158.06
16034-004	BETH HARSHBERGER	1202 HIGHLAND RD NE	CANTON OH 44704	574.51	129.55	
21422-001	BETTY BONNER	2954 ELLIS AVE NE	CANTON OH 44705	926.85	370.85	495.39
1095-002	BETTY AUVIL	1015 PROSPECT AVE SW	CANTON OH 44706	267.72	23,15	31.87
54805-001	BG CUSTOM HOMES	794 FAIR VISTA CIR SW	HARTVILLE OH 44632	77.75	70.95	0
				497.05	111.74	117.23
42487-005	BIG PALM COMPANY LLC	503 11TH ST NW	CANTON OH 44703			
27495-005	BIG PALM COMPANY LLC	501 11TH ST NW	CANTON OH 44703	268.38	52.14	45.43
2849-007	BILLY GRIFFITH	909 CLARENDON AVE SW	CANTON OH 44710	314.47	120.34	145.17
30336-004	BLACKHORN PROPERTIES LLC	1410 16TH ST NW-12	CANTON OH 44703	50.8	23,68	27.12
30335-005	BLACKHORN PROPERTIES LLC	1414 16TH ST NW-16	CANTON OH 44703	6.35	1.08	1.42
25666-003	BLANCHE JONES	2956 SAHARA AVE NE	CANTON OH 44705	263.5	25.87	35.51
13790-001	BLANCHE WILLIAMS	1302 WARNER RD SE	CANTON OH 44707	362.04	68.12	89.53
44050-002	8LUE LAKE SOUTH LLC	910 LIPPERT RD NE	CANTON OH 44704	546,36	88.25	111.61
44164-001	BLUE LAKE SOUTH LLC	717 YOUNG AVE NE	CANTON OH 44704	530.46	61.53	83.49
						44.03
45638-001	BLUE LAKE SOUTH LLC	1031 ROWLAND AVE NE	CANTON OH 44705	333.11	32.4	
45441-001	BLUE LAKE SOUTH LLC	835 CORRELL AVE NE	CANTON OH 44704	306.98	185.67	224.44
32178-004	BONAVENTURE UGONWA	703 NEWTON AVE NW	CANTON OH 44703	692.14	214.9	153.33
19315-003	BONITA ARMSTEAD	1308 4TH ST NE	CANTON OH 44704	124.16	30.83	31.12
			CANTON OH 44708	255.88	44.64	40.43
11631-004	BPDM PROPERTIES 2018-1 LLC	2510 10TH ST NW				
33828-002	BRAD KLOTZ	1905 DENNISON PL NW	CANTON OH 44709	449.28	151.98	183.42
32656-002	BRADLEY KRESS	1236 HOMEDALE AVE NW	CANTON OH 44708	43.11	6.66	9.18
11786-003	BRADY STEINECK	2617 4TH ST NW	CANTON OH 44708	277.81	24.15	32.85
5387-003	BRANDEN BROWN	2017 BRYAN AVE SW	CANTON OH 44706	358,18	79.22	86.4
35388-004	BRANDON RHODES	838 37TH ST NW	CANTON OH 44709	44.76	6.89	9,73
38079-002	BRENADETTE TURNER	2520 HELEN PL NW	CANTON OH 44708	38,2	34.8	0
4768-005	BRENDA HUFF	1616 STARK AVE SW	CANTON OH 44706	347.42	36.8	48,37
29310-002	BRENNAN BYERLY	2411 MYRTLE AVE NW	CANTON OH 44709	255.88	44.64	40.43
37476-003	BRETT MCKEOWN	1502 EDMEYER AVE NW	CANTON OH 44708	245.59	78.75	43.95
15619-003	BRIAN BOGGS	919 SPRING AVE NE	CANTON OH 44704	58.77	17.22	21.1
1188-006	BRIAN DRAY	1022 DUEBER AVE SW	CANTON OH 44706	131.81	35,73	37.46
10603-003	BRIAN FRALEY	1117 WERTZ AVE NW	CANTON OH 44708	36.37	13.7	19.27
26271-002	BRIAN OLIVER	1215 WALLACE AVE SE	CANTON OH 44707	556.52	10.34	420.21
			NAVARRE OH 44662	157.59	150.79	0
44546-001	BRIAN ROSSOW	5156 EMIL AVE SW				
44547-001	BRIAN ROSSOW	5158 EMIL AVE SW	NAVARRE OH 44662	116.4	107.9	0
177-002	BRIAN SHACKELFORD	1015 STH ST SW	CANTON OH 44707	347.33	43.26	57,36
175-002	BRIAN SHACKLEFORD	1021 5TH ST SW	CANTON OH 44707	394.41	43.53	58.73
16080-005	8ROCK MCALLISTER	727 HIGHLAND RD NE	CANTON OH 44704	96.08	15,24	20.46
18487-002		1935 ROWLAND AVE NE	CANTON OH 44714	308.01	52.79	50.84
	BRUCE SCHORSTEN REAL ESTATE MGMT LLC					
20850-002	BRYAN BURTON	2218 15TH ST NE	CANTON OH 44705	217.1	39,18	33.32
2246-002	BRYAN FORD	2318 STRASSER PL SW	CANTON OH 44706	1746.98	343.01	401.47
5000-005	BRYAN LINCOLN REAL ESTATE	1520 BRYAN AVE SW	CANTON OH 44706	43,11	6.66	9.18
19516-005	BRYAN LINCOLN REAL ESTATE	1929 TUSCARAWAS ST E	CANTON OH 44707	72.24	16.19	21.1
			CANTON OH 44708	828.95	423.65	537.54
9287-003	BSMK LLC	3127 GLEN PL NW				
22072-005	BSMK LLC	1825 ROOSEVELT AVE NE	CANTON OH 44705	431.93	47.67	65.05
53989-001	BSMK LLC	1224 18TH ST NW DUPLEX-UP	CANTON OH 44703	274.22	33.9	45.82
2984-004	BUCKEYE STATE HOLDINGS LLC	1231 DARTMOUTH AVE SW	CANTON OH 44710	165,54	51.16	45.28
18857-004	BUSINESS CREDIT SOLUTIONS OF OHIO LLC	1915 MAPLE AVE NE	CANTON OH 44714	178.3	67.98	66.73
27201-005	BUSINESS CREDIT SOLUTIONS OF OHIO LLC	1024 REX AVE NE	CANTON OH 44704	90.58	36.25	28.62
19109-004	BUSINESS CREDIT SOLUTIONS OF ORIO LLC	1711 BONNOT PL NE	CANTON OH 44705	40.58	30	20
27510-004	BW P&L HOLDINGS LLC	515 10TH ST NW	CANTON OH 44703	375.35	75.85	78.93
20208-008	BYRON GARNER JR	342 WEBSTER AVE NE	CANTON OH 44704	263,69	23.07	31.42
			CANTON OH 44710	329.5	63.67	62.04
3492-006	CAMERON PROROK	3024 9TH ST SW				
45950-003	CANTON ARIES SHOPPING PLAZA LLC	3038 CROMER AVE NW	CANTON OH 44709	375.31	237.55	124.16
6001-007	CANTON HOMES LLC	1304 MARYLAND AVE SW	CANTON OH 44710	334.36	63.19	54.14
22348-009	CANTON HOUSES LLC	2208 ROOSEVELT AVE NE	CANTON OH 44705	365.44	53.81	73.16
21883-003	CANTON HOUSES LLC	1717 EDWARDS AVE NE	CANTON OH 44705	340.08	58.94	74.37
6201-006	CANTON PROPERTIES LLC	1357 MARYLAND AVE SW	CANTON OH 44710	489.37	86.42	108.44

30542-003	CANTON RENTALS LLC
31220-005	CANTON RENTALS LLC
16535-004	CANTON RENTALS LLC
30596-003	CANTON RENTALS LLC
865-008	CAPSTONE 72 PROPERTIES LLC
5692-002	CARLJACKSON
31503-004	CARLEE NUNEZ
5410-002 36548-002	CARLYLE RANDLE CAROL HORTON
22119-001	CAROL MOORE
10210-003	CAROLINE MBOBI
4452-005	CAROLINE MBOBI
29211-002	CASCADE FUNDING MORTGAGE TRUST HB 2
17970-006	CASEY KAUFMAN
51460-003	CASSANDRA CHEEK
3713-007	CASSANDRA CONOVER
	CASSANDRA WILLIAMS
5627-005	CATHERINE TAVARES
31860-003	CATHY MAYLE CBC PROPERTY COMPANY LLC
42157-003 10878-003	CCSN PROPERTIES LLC
19174-004	CELENA AGBROKO
49660-002	CHARLES EATON
25774-001	CHARLES GOSHEN
5610-002	CHARLES LEASURE
17131-001	CHARLES MCCALL
32809-002	CHARLES MITCHELL JR
16641-007	CHARLES PHILLIPS
22651-003	CHARLES STEVENS
1136-001 18233-003	CHARLIE MORELAND CHARLOTTE THARP
15252-003	CHELLE INMAN
15293-002	CHELLE INMAN
15253-005	CHELLE INMAN
34417-001	CHERYL FOCKLER
35448-002	CHERYL STEWART
	CHRIS ROCHESTER
13860-001 14765-003	CHRIS ROCHESTER CHRIS ROCHESTER
11777-003	CHRISTEL RYPIEN
15463-004	CHRISTIAN ALSTON
15473-003	CHRISTIAN ALSTON
23621-005	CHRISTIAN KRUCKER
39613-001	CHRISTINA KEIM
54247-001	CHRISTOPHER CONNER
24037-005 49164-002	CHRISTOPHER COX CHRISTOPHER HUGHES
53234-001	CHRISTOPHER MATTERN
4644-004	CHRISTOPHER RAPER
39998-003	CHRISTOPHER ROHRER
31641-004	CHRISTOPHER RUDD
18678-003	CHRISTOPHER VITALE
1744-002	CHRISTOS GRAMMENIDIS
23288-003 826-003	CIERRA ECKARD CINDY BURKHALTER
54371-002	CINNAMON TRAUGOTT
7311-002	CJB RENTAL PROPERTIES LLC
31362-001	CLAIRE GATTI TRUSTEE
44578-003	CLAIRE HOBBS
	CLARENCE BURNEY IV
50068-004	CLAUDIA CUELLAR
13864-004	CLAYTON PINNACLE PROPERTIES LLC
9164-005 21884-002	CLEARVIEW PROPERTIES LLC CLEARVIEW PROPERTIES LLC
32584-003	CLEARVIEW PROPERTIES LLC
	CLG ENTERPRISES LLC
20578-005	CMN REALTY LLC
	CMN REALTY LLC
35555-003	COBLENTZ PROPERTY MANAGEMENT LLC
15904-002	CODY ULLMAN
6205-007 21212-004	COLE-BY INVESTMENT PROPERTIES LLC COLE-BY INVESTMENT PROPERTIES LLC
49929-001	COLONIAL CLUB APTS
4602-002	CONNOR COSTELLO-BURLINGAME
1019-004	CONSTANCE TOULSON
16910-002	COREY BALL
	CORINNE FOSTER
14398-004	CORTEZ TOLBERT
5805-005 5560-005	CORVALLIS LLC CORV DILLON
1193-007	COURTNEY BURNS
	COURTNEY SUTER
	CP REAL ESTATE HOLDINGS LLC
28743-002	CRAIG ROONEY

					-	
1417 HOMER AVE NW	CANTON OH 44703	469.36	155.04	173.8	0	
1222 MCGREGOR AVE NW	CANTON OH 44703	349.9	54,28	71.09	0	
1127 15TH ST NE	CANTON OH 44705	250.97	25.87	35,51	C	
1201 14TH ST NW	CANTON OH 44703	228.27	128.11	158.11	0	
710 PROSPECT AVE SW	CANTON OH 44706	90.54	14.16	19.28	0	
308 MERRIMAN PL SE	CANTON OH 44707	668.14	318.85	236.94	0	
1517 11TH ST NW	CANTON OH 44703	107.53	35,95	43.98	0	
1308 17TH ST SW	CANTON OH 44706	336.08	38.62	51,96	0	
2804 MIDVALE RD NW	CANTON OH 44708	47.21	45.48	0	0	
2018 19TH ST NE	CANTON OH 44705	361	47.33	63.34	0	
515 LINCOLN AVE NW	CANTON OH 44708	541.42	156.33	178.83	0	
1361 HENRY AVE SW	CANTON OH 44706	356.28	66.99	85.96	ō	
				29,18	ŏ	
1558 24TH ST NW	CANTON OH 44709	93.11	36.66			
1401 22ND ST NE	CANTON OH 44714	99,13	15.83	21.11	0	
402 HAMILTON AVE NE	CANTON OH 44704	1622.22	280.76	352.65	0	
3115 11TH ST SW	CANTON OH 44710	138.75	21.53	30.16	0	
1503 5TH ST NE	CANTON OH 44704	509.65	107.22	134.25	0	
3221 ALLENFORD DR SE	CANTON OH 44707	705.56	674.89	0	O	
1119 10TH ST NW	CANTON OH 44703	352.51	68,09	80.24	0	
227 MARKET AVE N-REAR	CANTON OH 44702	291.66	133.73	149.43	0	
2509 3RD ST NW	CANTON OH 44708	303.75	63.67	88.76	0	
1425 TUSCARAWAS ST E	CANTON OH 44707	16.57	6.25	8.62	0	
1206 BELLVIEW ST NE	CANTON OH 44721	206.69	198.19	0	ō	
3833 REGENTVIEW AVE NE	CANTON OH 44705	21,01	19.31	ŏ	ō	
	CANTON OH 44707	374.15	78.38	93,78	õ	
1779 CLEVELAND AVE SW					0	
1108 29TH ST NE	CANTON OH 44714	127.27	79.15	41.32		
2427 45TH ST NW	CANTON OH 44709	109.11	66.03	0	0	
1603 ESTHER CT NE	CANTON OH 44714	298.13	27.43	38.25	0	
2123 HARMON ST NE	CANTON OH 44705	288.92	277.31	0	0	
907 GARFIELD AVE SW	CANTON OH 44706	267.71	23.14	31.87	0	
1920 MIAMI CT NE	CANTON OH 44714	310.47	37.21	51.53	0	
710 SPRING AVE NE	CANTON OH 44704	764.77	186.29	230,26	0	
717 THE O JAYS PKWY NE	CANTON OH 44704	331.04	43.01	53.66	0	
701 7TH ST NE	CANTON OH 44704	162.41	36,64	39.62	0	
4621 FAIRHAVEN AVE NW	CANTON OH 44709	43.11	6.66	9.18	0	
1112 35TH ST NW	CANTON OH 44709	40.58	6.25	8.62	ō	
1900 14TH ST SE	CANTON OH 44703	532.12	109.76	136,45	ő	
	CANTON OH 44707	401.95	88.09	105	o	
1423 14TH ST SE					ŏ	
9211 6TH ST SE	CANTON OH 44707	199.59	132.07	0		
502 BEDFORD AVE NW	CANTON OH 44708	202.9	40.97	54.14	0	
1418 LIPPERT RD NE	CANTON OH 44705	268,32	23.22	32.05	0	
1509 LIPPERT RD NE	CANTON OH 44705	702.3	147.64	179.92	455	
2325 AVALON AVE NE	CANTON OH 44705	348.37	67.52	78.86	0	
1614 WOODLAWN AVE NW	CANTON OH 44708	135.12	82.86	0	0	
712 IRONWOOD ST SW	CANTON OH 44706	292.49	183.22	0	0	
	CANTON OH 44706 CANTON OH 44705			0 9.18	0 0	
712 IRONWOOD ST SW 2649 ELLIS AVE NE	CANTON OH 44705	292.49 43.11	183.22 6.66			
712 IRONWOOD ST SW 2649 ELLIS AVE NE 5237 TANAGER AVE NE	CANTON OH 44705 CANTON OH 44705	292.49 43.11 353.72	183.22 6.66 361.4	9.18 0	0 0	
712 IRONWOOD ST SW 2649 ELLIS AVE NE 5237 TANAGER AVE NE 4831 KIRBY AVE NE	CANTON OH 44705 CANTON OH 44705 CANTON OH 44705	292.49 43.11 353.72 152.48	183.22 6.66 361.4 88.73	9.18 0 0	0 0 0	
712 IRONWOOD ST SW 2649 ELLIS AVE NE 5237 TANAGER AVE NE 4831 KIRBY AVE NE 1802 NAVARRE RD SW	CANTON OH 44705 CANTON OH 44705 CANTON OH 44705 CANTON OH 44706	292.49 43.11 353.72 152.48 2061.44	183.22 6.66 361.4 88.73 881.96	9.18 0 0 1175.08	0 0 0	
712 IRONWOOD ST SW 2649 ELLIS AVE NE 5237 TANAGER AVE NE 4831 KIRBY AVE NE 1802 NAVARRE RD SW 4658 14TH ST NW	CANTON OH 44705 CANTON OH 44705 CANTON OH 44705 CANTON OH 44706 CANTON OH 44708	292.49 43.11 353.72 152.48 2061.44 339.7	183.22 6.66 361.4 88.73 881.96 229.14	9.18 0 0 1175.08 0	0 0 0 0	
712 IRONWOOD ST SW 2649 ELLIS AVE NE 5237 TANAGER AVE NE 4831 KIRBY AVE NE 1802 NAVARRE RD SW 4658 14TH ST NW 935 RIDGE RD NW	CANTON OH 44705 CANTON OH 44705 CANTON OH 44705 CANTON OH 44705 CANTON OH 44708 CANTON OH 44703	292.49 43.11 353.72 152.48 2061.44 339.7 43.11	183.22 6.66 361.4 88.73 881.96 229.14 6.66	9.18 0 1176.08 0 9.18	0 0 0 0 0	
712 IRONWOOD ST SW 2649 ELLIS AVE NE 5237 TANAGER AVE NE 4831 KIRBY AVE NE 1802 NAVARRE RD SW 4658 14TH ST NW 935 RIDGE RD NW 1517 IOWA PL NE	CANTON OH 44705 CANTON OH 44705 CANTON OH 44705 CANTON OH 44705 CANTON OH 44708 CANTON OH 44703 CANTON OH 44705	292.49 43.11 353.72 152.48 2061.44 339.7 43.11 397.13	183.22 6.66 361.4 88.73 881.96 229.14 6.66 34.92	9.18 0 1176.08 0 9,18 47.94	0 0 0 0 0 0	
712 IRONWOOD ST SW 2649 ELLIS AVE NE 5237 TANAGER AVE NE 4831 KIRBY AVE NE 1802 NAVARRE RD SW 4658 14TH ST NW 935 RIOGE RD NW 1517 IOWA PL NE 138 HARRISON AVE SW	CANTON OH 44705 CANTON OH 44705 CANTON OH 44705 CANTON OH 44706 CANTON OH 44708 CANTON OH 44703 CANTON OH 44705 CANTON OH 44705	292.49 43.11 353.72 152.48 2061.44 339.7 43.11 397.13 391.87	183.22 6.66 361.4 88.73 881.96 229.14 6.66 34.92 103.33	9.18 0 1175.08 0 9.18 47.94 111.16	0 0 0 0 0 0 0	
712 IRONWOOD ST SW 2649 ELLIS AVE NE 5237 TANAGER AVE NE 4831 KIRBY AVE NE 1802 NAVARRE RD SW 4658 14TH ST NW 935 RIDGE RD NW 1517 IOWA PL NE	CANTON OH 44705 CANTON OH 44705 CANTON OH 44705 CANTON OH 44705 CANTON OH 44708 CANTON OH 44703 CANTON OH 44705	292.49 43.11 353.72 152.48 2061.44 339.7 43.11 397.13 391.87 294.78	183.22 6.66 361.4 88.73 881.96 229.14 6.66 34.92 103.33 202.99	9.18 0 1176.08 0 9.18 47.94 111.16 0	0 0 0 0 0 0 0 0	
712 IRONWOOD ST SW 2649 ELLIS AVE NE 5237 TANAGER AVE NE 4831 KIRBY AVE NE 1802 NAVARRE RD SW 4658 14TH ST NW 935 RIOGE RD NW 1517 IOWA PL NE 138 HARRISON AVE SW 2722 MAXINE AVE NE 1239 WELLS AVE SW	CANTON OH 44705 CANTON OH 44705 CANTON OH 44705 CANTON OH 44706 CANTON OH 44708 CANTON OH 44703 CANTON OH 44705 CANTON OH 44705	292.49 43.11 353.72 152.48 2061.44 339.7 43.11 397.13 391.87 294.78 326.93	183.22 6.66 361.4 88.73 881.96 229.14 6.66 34.92 103.33 202.99 91.31	9.18 0 1176.08 0 9.18 47.94 111.16 0 104.67	0 0 0 0 0 0 0 0 0 0 0	
712 IRONWOOD ST SW 2649 ELLIS AVE NE 5237 TANAGER AVE NE 4831 KIRBY AVE NE 1802 NAVARRE RD SW 4658 14TH ST NW 933 RIOGE RD NW 1517 IOWA PL NE 138 HARRISON AVE SW 2722 MAXINE AVE NE	CANTON OH 44705 CANTON OH 44705 CANTON OH 44705 CANTON OH 44706 CANTON OH 44708 CANTON OH 44703 CANTON OH 44705 CANTON OH 44705 CANTON OH 44705	292.49 43.11 353.72 152.48 2061.44 339.7 43.11 397.13 391.87 294.78	183.22 6.66 361.4 88.73 881.96 229.14 6.66 34.92 103.33 202.99	9.18 0 0 1176.08 0 9.18 47.94 111.16 0	0 0 0 0 0 0 0 0	
712 IRONWOOD ST SW 2649 ELLIS AVE NE 5237 TANAGER AVE NE 4831 KIRBY AVE NE 1802 NAVARRE RD SW 4658 14TH ST NW 935 RIOGE RD NW 1517 IOWA PL NE 138 HARRISON AVE SW 2722 MAXINE AVE NE 1239 WELLS AVE SW	CANTON OH 44705 CANTON OH 44705 CANTON OH 44705 CANTON OH 44705 CANTON OH 44708 CANTON OH 44703 CANTON OH 44705 CANTON OH 44705 CANTON OH 44705 CANTON OH 44705	292.49 43.11 353.72 152.48 2061.44 339.7 43.11 397.13 391.87 294.78 326.93	183.22 6.66 361.4 88.73 881.96 229.14 6.66 34.92 103.33 202.99 91.31	9.18 0 1176.08 0 9.18 47.94 111.16 0 104.67	0 0 0 0 0 0 0 0 0 0 0	
712 IRONWOOD ST SW 2649 ELLIS AVE NE 5237 TANAGER AVE NE 4831 KIRBY AVE NE 1802 NAVARRE RD SW 4658 14TH ST NW 935 RIDGE RD NW 1517 IOWA PL NE 138 HARRISON AVE SW 2722 MAXINE AVE NE 1239 WELLS AVE SW 3191 WICKER ST NE	CANTON OH 44705 CANTON OH 44705 CANTON OH 44705 CANTON OH 44705 CANTON OH 44708 CANTON OH 44703 CANTON OH 44705 CANTON OH 44705 CANTON OH 44705 CANTON OH 44707 CANTON OH 44721	292.49 43.11 353.72 152.48 2061.44 339.7 43.11 397.13 391.87 294.78 326.93 39.45	183.22 6.66 361.4 88.73 881.96 229.14 6.66 34.92 103.33 202.99 91.31 37.75	9.18 0 1176.08 0 9.18 47.94 111.16 0 104.67 0	0 0 0 0 0 0 0 0 0 0 0 0 0	
712 IRONWOOD ST SW 2649 ELLIS AVE NE 5237 TANAGER AVE NE 4831 KIRBY AVE NE 1802 NAVARRE RD SW 4658 14TH ST NW 935 RIDGE RD NW 1517 IOWA PL NE 138 HARRISON AVE SW 2722 MAXINE AVE NE 1239 WELLS AVE SW 3191 WICKER ST NE 1610 CEDARCREST AVE SW	CANTON OH 44705 CANTON OH 44705 CANTON OH 44705 CANTON OH 44705 CANTON OH 44708 CANTON OH 44703 CANTON OH 44705 CANTON OH 44705 CANTON OH 44707 CANTON OH 44707 CANTON OH 44721 MASSILLON OH 44646	292.49 43.11 353.72 152.48 2061.44 339.7 43.11 397.13 391.87 294.78 326.93 39.45 138.36	183.22 6.66 361.4 88.73 881.96 229.14 6.66 34.92 103.33 202.99 91.31 37.75 115.53	9.18 0 0 1176.08 0 9.18 47.94 111.16 0 104.67 0 0	0 0 0 0 0 0 0 0 0 0 0 0 0 0 0 0 0 0	
712 IRONWOOD ST SW 2649 ELLIS AVE NE 5237 TANAGER AVE NE 4831 KIRBY AVE NE 1802 NAVARRE RD SW 4658 14TH ST NW 935 RIDGE RD NW 1517 IOWA PL NE 138 HARRISON AVE SW 2722 MAXINE AVE NE 1239 WELLS AVE SW 3191 WICKER ST NE 1610 CEDARCREST AVE SW 1223 DOUGHERTY PL NW	CANTON OH 44705 CANTON OH 44705 CANTON OH 44705 CANTON OH 44705 CANTON OH 44708 CANTON OH 44703 CANTON OH 44705 CANTON OH 44705 CANTON OH 44705 CANTON OH 44707 CANTON OH 44707 CANTON OH 44721 MASSILLON OH 44646 CANTON OH 44703	292.49 43.11 353.72 152.48 2061.44 339.7 43.11 397.13 391.87 294.78 326.93 39.45 138.36 193.34	183.22 6.66 361.4 88.73 881.96 229.14 6.66 34.92 103.33 202.99 91.31 37.75 115.53 69.18	9.18 0 1176.08 0 9.18 47.94 111.16 0 104.67 0 0 90.6	0 0 0 0 0 0 0 0 0 0 0 0 0 0 0 0 0 0 0	
712 IRONWOOD ST SW 2649 ELLIS AVE NE 5237 TANAGER AVE NE 4831 KIRBY AVE NE 1802 NAVARRE RD SW 4658 14TH ST NW 935 RIOGE RD NW 1517 IOWA PL NE 138 HARRISON AVE SW 2722 MAXINE AVE NE 1239 WELLS AVE SW 3191 WICKER ST NE 1610 CEDARCREST AVE SW 1223 DOUGHERTY PL NW 2140 HUNTING VALLEY ST NW	CANTON OH 44705 CANTON OH 44705 CANTON OH 44705 CANTON OH 44705 CANTON OH 44708 CANTON OH 44703 CANTON OH 44703 CANTON OH 44705 CANTON OH 44705 CANTON OH 44705 CANTON OH 44707 CANTON OH 44703 M CANTON OH 44703 N CANTON OH 44720	292.49 43.11 353.72 152.48 2061.44 339.7 43.11 397.13 391.87 294.78 326.93 39.45 138.36 193.34 110.24	183.22 6.66 361.4 88.73 881.96 229.14 6.66 34.92 103.33 202.99 91.31 37.75 115.53 69.18 105.14	9.18 0 0 1175.08 0 9.18 47.94 111.16 0 104.67 0 0 90.6 0	0 0 0 0 0 0 0 0 0 0 0 0 0 0 0 0 0 0 0	
712 IRONWOOD ST SW 2649 ELLIS AVE NE 5237 TANAGER AVE NE 4831 KIRBY AVE NE 1802 NAVARRE RD SW 4658 14TH ST NW 935 RIDGE RD NW 1517 IOWA PL NE 138 HARRISON AVE SW 2722 MAXINE AVE NE 1239 WELLS AVE SW 3191 WICKER ST NE 1610 CEDARCREST AVE SW 1223 DOUGHERT PL NW 2140 HUNTING VALLEY ST NW 1328 ST ELMO AVE NE 2414 GLENMONT DR NW	CANTON OH 44705 CANTON OH 44705 CANTON OH 44705 CANTON OH 44705 CANTON OH 44708 CANTON OH 44703 CANTON OH 44703 CANTON OH 44705 CANTON OH 44705 CANTON OH 44707 CANTON OH 44707 CANTON OH 44721 MASSILLON OH 44703 N CANTON OH 44705 CANTON OH 44705 CANTON OH 44705 CANTON OH 44705	292.49 43.11 353.72 152.48 2061.44 339.7 43.11 397.13 391.87 294.78 326.93 39.45 138.36 193.34 110.24 43.11 157.3	183.22 6.66 301.4 88.73 881.96 229.14 6.66 34.92 103.33 202.99 91.31 37.75 115.53 69.18 105.14 6.66 88.98	9.18 0 1176.08 9.18 47.94 111.16 0 104.67 0 90.6 0 9.18 0	0 0 0 0 0 0 0 0 0 0 0 0 0 0 0 0 0 0 0	
712 IRONWOOD ST SW 2649 ELLIS AVE NE 5237 TANAGER AVE NE 4831 KIRBY AVE NE 1802 NAVARRE RD SW 4658 14TH ST NW 935 RIDGE RD NW 1517 IOWA PL NE 138 HARRISON AVE SW 2722 MAXINE AVE NE 1239 WELLS AVE SW 3191 WICKER ST NE 1610 CEDARCREST AVE SW 1223 DOUGHERTY PL NW 2140 HUNTING VALLEY ST NW 1328 ST ELMO AVE NE 2414 GLENMONT DR NW 1512 147H ST SE	CANTON OH 44705 CANTON OH 44705 CANTON OH 44705 CANTON OH 44705 CANTON OH 44708 CANTON OH 44703 CANTON OH 44703 CANTON OH 44705 CANTON OH 44705 CANTON OH 44707 CANTON OH 44707 CANTON OH 44703 N CANTON OH 44703 N CANTON OH 44705 CANTON OH 44705 CANTON OH 44705 CANTON OH 44708 CANTON OH 44708	292.49 43.11 353.72 152.48 2061.44 339.7 43.11 397.13 391.87 294.78 326.93 39.45 138.36 193.34 110.24 43.11 157.3 706.77	183.22 6.66 361.4 881.96 229.14 6.66 34.92 103.33 202.99 91.31 37.75 115.53 69.18 105.14 6.66 88.98 141.16	9.18 0 1176.08 9.13 47.94 111.16 0 104.67 0 0 90.6 0 90.6 0 9.18 0 158.01	0 0 0 0 0 0 0 0 0 0 0 0 0 0 0 0 0 0 0	
712 IRONWOOD ST SW 2649 ELLIS AVE NE 5237 TANAGER AVE NE 4831 KIRBY AVE NE 1802 NAVARRE RD SW 4658 14TH ST NW 935 RIOGE RD NW 1517 IOWA PL NE 138 HARRISON AVE SW 2722 MAXINE AVE NE 1239 WELLS AVE SW 3191 WICKER ST NE 1610 CEDARCREST AVE SW 1223 DOUGHERTY PL NW 2140 HUNTING VALLEY ST NW 1328 ST ELMO AVE NE 2414 GLENMONT DR NW 1512 14TH ST SE 310 HAZLETT AVE NW	CANTON OH 44705 CANTON OH 44705 CANTON OH 44705 CANTON OH 44705 CANTON OH 44705 CANTON OH 44703 CANTON OH 44703 CANTON OH 44705 CANTON OH 44705 CANTON OH 44707 CANTON OH 44703 N CANTON OH 44720 CANTON OH 44705 CANTON OH 44705 CANTON OH 44705 CANTON OH 44705 CANTON OH 44707 CANTON OH 44707	292.49 43.11 353.72 152.48 2061.44 339.7 43.11 397.13 391.87 294.78 326.93 39.45 138.36 193.34 110.24 43.11 157.3 706.77 823.29	183.22 6.66 361.4 88.73 881.96 229.14 6.66 33.92 103.33 202.99 91.31 37.75 115.53 69.18 105.14 6.66 88.99 8141.16	9.18 0 1176.08 9.18 47.94 111.16 0 104.67 0 0 90.6 0 9.18 0 0 158.01 254.78	0 0 0 0 0 0 0 0 0 0 0 0 0 0 0 0 0 0 0	
712 IRONWOOD ST SW 2649 ELLIS AVE NE 5237 TANAGER AVE NE 4831 KIRBY AVE NE 1802 NAVARRE RD SW 4658 14TH ST NW 935 RIOGE RD NW 1517 IOWA PL NE 138 HARRISON AVE SW 2722 MAXINE AVE NE 1239 WELLS AVE SW 3191 WICKER ST NE 1610 CEDARCREST AVE SW 1223 DOUGHERTY PL NW 2140 HUNTING VALLEY ST NW 1328 ST ELMO AVE NE 2414 GLENMONT DR NW 1512 14TH ST SE 310 HAZLETT AVE NW 1727 EDWARDS AVE NE	CANTON OH 44705 CANTON OH 44705 CANTON OH 44705 CANTON OH 44705 CANTON OH 44705 CANTON OH 44703 CANTON OH 44703 CANTON OH 44705 CANTON OH 44705 CANTON OH 44707 CANTON OH 44703 N CANTON OH 44703 N CANTON OH 44703 CANTON OH 44705 CANTON OH 44705 CANTON OH 44708 CANTON OH 44708 CANTON OH 44708	292.49 43.11 353.72 152.48 2061.44 339.7 43.11 391.87 294.78 326.93 39.45 138.36 193.34 110.24 43.11 157.3 706.77 823.29 375.3	183.22 6.66 361.4 88.73 881.96 229.14 6.66 34.92 103.33 202.99 91.31 37.75 115.53 69.18 105.14 6.66 88.98 141.16 221.65 82.78	9.18 0 1175.08 9.13 47.94 111.16 0 104.67 0 90.6 0 9.18 0 91.8 0 158.01 254.78 89.51	0 0 0 0 0 0 0 0 0 0 0 0 0 0 0 0 0 0 0	
712 IRONWOOD ST SW 2649 ELLIS AVE NE 5237 TANAGER AVE NE 4831 KIRBY AVE NE 1802 NAVARRE RD SW 465B 14TH ST NW 935 RIDGE RD NW 1517 IOWA PL NE 138 HARRISON AVE SW 2722 MAXINE AVE NE 1239 WELLS AVE SW 3191 WICKER ST NE 1610 CEDARCREST AVE SW 1223 DOUGHERTY PL NW 1224 OHUNTING VALLEY ST NW 1328 ST ELMO AVE NE 2414 GLENMONT DR NW 1512 14TH ST SE 310 HAZLETT AVE NW 1727 EDWARDS AVE NE 1321 4TH ST NW	CANTON OH 44705 CANTON OH 44705 CANTON OH 44705 CANTON OH 44705 CANTON OH 44708 CANTON OH 44703 CANTON OH 44703 CANTON OH 44705 CANTON OH 44705 CANTON OH 44705 CANTON OH 44707 CANTON OH 44703 N CANTON OH 44705 CANTON OH 44705 CANTON OH 44708 CANTON OH 44705 CANTON OH 44705	292.49 43.11 353.72 152.48 2061.44 339.7 43.11 397.13 391.87 294.78 326.93 39.45 138.36 193.34 110.24 43.11 157.3 706.77 823.29 375.3 205.88	183.22 6.66 361.4 88.73 229.14 6.66 34.92 103.33 202.99 91.31 37.75 115.53 69.18 105.14 6.66 88.99 141.16 221.66 82.78 23.25	9.18 0 1175.08 47.94 111.16 0 104.67 0 90.6 0 90.6 0 9.18 0 158.01 254.78 89.51 32.1	0 0 0 0 0 0 0 0 0 0 0 0 0 0 0 0 0 0 0	
712 IRONWOOD ST SW 2649 ELLIS AVE NE 5237 TANAGER AVE NE 4831 KIRBY AVE NE 1802 NAVARRE RD SW 4658 14TH ST NW 935 RIDGE RD NW 1517 IOWA PL NE 138 HARRISON AVE SW 2722 MAXINE AVE NE 1239 WELLS AVE SW 3191 WICKER ST NE 1610 CEDARCREST AVE SW 1223 DOUGHERST AVE SW 12240 HUNTING VALLEY ST NW 1328 ST ELMO AVE NE 2414 GLENMONT DR NW 1512 14TH ST SE 310 HAZLETT AVE NW 1727 EDWARDS AVE NE 1321 4TH ST NW 3062 TUSCARAWAS ST W	CANTON OH 44705 CANTON OH 44705 CANTON OH 44705 CANTON OH 44705 CANTON OH 44708 CANTON OH 44703 CANTON OH 44703 CANTON OH 44705 CANTON OH 44705 CANTON OH 44707 CANTON OH 44707 CANTON OH 44703 N CANTON OH 44705 CANTON OH 44703 CANTON OH 44703 CANTON OH 44703	292.49 43.11 353.72 152.48 2061.44 339.7 43.11 397.13 391.87 294.78 326.93 39.45 138.36 193.34 110.24 43.11 157.3 706.77 823.29 375.3 205.88 163.92	183.22 6.66 301.4 88.73 881.96 229.14 6.65 34.92 103.33 202.93 91.31 37.75 115.53 69.18 105.14 6.66 88.98 141.16 221.65 82.76 82.75 42.33	9.18 0 1176.08 47.94 111.16 0 104.67 0 90.6 0 90.6 0 9.18 0 158.01 254.78 89.51 32.1 56.67	0 0 0 0 0 0 0 0 0 0 0 0 0 0 0 0 0 0 0	
712 IRONWOOD ST SW 2649 ELLIS AVE NE 5237 TANAGER AVE NE 4831 KIRBY AVE NE 1802 NAVARRE RD SW 4658 14TH ST NW 935 RIOGE RD NW 1517 IOWA PL NE 138 HARRISON AVE SW 2722 MAXINE AVE NE 1239 WELLS AVE SW 2123 DUGHERTY PL NW 1610 CEDARCREST AVE SW 1223 DOUGHERTY PL NW 2140 HUNTING VALLEY ST NW 1328 ST ELMO AVE NE 2414 GLESMONT DR NW 1512 14TH ST SE 310 HAZLETT AVE NW 1727 EDWARDS AVE NE 1321 4TH ST NW 3062 TUSCARAWAS ST W 1817 PENN PL NE	CANTON OH 44705 CANTON OH 44705 CANTON OH 44705 CANTON OH 44705 CANTON OH 44708 CANTON OH 44708 CANTON OH 44703 CANTON OH 44705 CANTON OH 44705 CANTON OH 44707 CANTON OH 44707 CANTON OH 44703 N CANTON OH 44703 N CANTON OH 44705 CANTON OH 44705 CANTON OH 44705 CANTON OH 44705 CANTON OH 44708 CANTON OH 44708 CANTON OH 44703 CANTON OH 44703 CANTON OH 44703 CANTON OH 44703 CANTON OH 44703 CANTON OH 44703 CANTON OH 44703	292.49 43.11 353.72 152.48 2061.44 339.7 43.11 397.13 391.87 294.78 326.93 39.45 138.36 193.34 110.24 43.11 157.3 706.77 823.29 375.3 205.88 163.92 531.67	183.22 6.66 361.4 88.73 881.96 229.14 6.65 34.92 103.33 202.99 91.31 37.75 115.53 69.18 105.14 6.66 88.99 141.16 221.65 82.78 23.25 42.33 63.19	9.18 0 1176.08 47.94 111.16 0 104.67 0 90.6 0 90.6 0 9.18 0 158.01 254.78 89.51 32.1 55.67 84	0 0 0 0 0 0 0 0 0 0 0 0 0 0 0 0 0 0 0	
712 IRONWOOD ST SW 2649 ELLIS AVE NE 5237 TANAGER AVE NE 4831 KIRBY AVE NE 1802 NAVARRE RD SW 4658 14TH ST NW 935 RIOGE RD NW 1517 IOWA PL NE 138 HARRISON AVE SW 2722 MAXINE AVE SW 2722 MAXINE AVE NE 1239 WELLS AVE SW 3191 WICKER ST NE 1610 CEDARCREST AVE SW 1223 DOUGHERTY PL NW 2140 HUNTING VALLEY ST NW 1328 ST ELMO AVE NE 2414 GLENMONT DR NW 1512 14TH ST SE 310 HAZLETT AVE NW 1727 EDWARDS AVE NE 1321 4TH ST NW 3062 TUSCARAWAS ST W 1817 PENN PL NE 2117 MAPLE AVE NE	CANTON OH 44705 CANTON OH 44705 CANTON OH 44705 CANTON OH 44705 CANTON OH 44706 CANTON OH 44708 CANTON OH 44703 CANTON OH 44705 CANTON OH 44705 CANTON OH 44707 CANTON OH 44707 CANTON OH 44703 N CANTON OH 44703 CANTON OH 44708 CANTON OH 44708 CANTON OH 44703 CANTON OH 44703 CANTON OH 44703 CANTON OH 44703 CANTON OH 44703 CANTON OH 44704	292.49 43.11 353.72 152.48 2061.44 339.7 43.11 391.87 294.78 326.93 39.45 138.36 193.34 110.24 43.11 157.3 706.77 823.29 375.3 205.88 163.92 531.67 508.71	183.22 6.66 361.4 88.73 881.96 229.14 6.65 34.92 103.33 202.99 91.31 37.75 115.53 69.18 105.14 6.66 88.98 141.16 221.65 82.78 23.25 42.33 63.19 80.75	9.18 0 0 1175.08 0 9.18 47.94 111.16 0 104.67 0 0 0 90.6 0 90.6 0 93.18 0 0 93.18 0 0 93.18 0 158.01 254.78 89.51 32.1 56.67 84 102.71	0 0 0 0 0 0 0 0 0 0 0 0 0 0 0 0 0 0 0	
712 IRONWOOD ST SW 2649 ELLIS AVE NE 5237 TANAGER AVE NE 4831 KIRBY AVE NE 1802 NAVARRE RD SW 4658 14TH ST NW 935 RIOGE RD NW 1517 IOWA PL NE 138 HARRISON AVE SW 2722 MAXINE AVE NE 1239 WELLS AVE SW 3191 WICKER ST NE 1610 CEDARCREST AVE SW 1223 DOUGHERTY PL NW 2140 HUNTING VALLEY ST NW 1328 ST ELMO AVE NE 2414 GLENMONT DR NW 1512 14TH ST SE 310 HAZLETT AVE NW 1727 EDWARDS AVE NE 1321 4TH ST NW 3062 TUSCARAWAS ST W 1817 PENN PL NE 2117 MAPLE AVE NE	CANTON OH 44705 CANTON OH 44705 CANTON OH 44705 CANTON OH 44705 CANTON OH 44705 CANTON OH 44703 CANTON OH 44703 CANTON OH 44705 CANTON OH 44705 CANTON OH 44705 CANTON OH 44707 CANTON OH 44707 CANTON OH 44703 N CANTON OH 44703 CANTON OH 44708 CANTON OH 44708	292.49 43.11 353.72 152.48 2061.44 339.7 43.11 397.13 391.87 294.78 326.93 39.45 193.34 110.24 43.11 157.3 706.77 823.29 375.3 205.88 163.92 531.67 508.71 205.88	183.22 6.66 361.4 88.73 881.96 229.14 6.66 34.92 103.33 202.99 91.31 37.75 115.53 69.18 105.14 6.66 88.98 141.16 221.65 82.78 23.25 42.33 63.19 80.75 23.25	9.18 0 1175.08 9.13 47.94 111.16 0 104.67 0 0 90.6 0 9.18 0 9.158.01 254.78 89.51 32.1 56.67 84 4 102.71 32.1	0 0 0 0 0 0 0 0 0 0 0 0 0 0 0 0 0 0 0	
712 IRONWOOD ST SW 2649 ELLIS AVE NE 5237 TANAGER AVE NE 4831 KIRBY AVE NE 1802 NAVARRE RD SW 465B 14TH ST NW 935 RIDGE RD NW 1517 IOWA PL NE 138 HARRISON AVE SW 2722 MAXINE AVE NE 1239 WELLS AVE SW 3191 WICKER ST NE 1610 CEDARCREST AVE SW 1223 DOUGHERTY PL NW 1240 HUNTING VALLEY ST NW 1328 ST ELMO AVE NE 2414 GLENMONT DR NW 1512 14TH ST SE 310 HAZLETT AVE NW 1727 EDWARDS AVE NE 1321 4TH ST NW 3062 TUSCARAWAS ST W 1817 PENN PL NE 2117 MAPLE AVE NE 314 WOODLAND AVE NW 718 LAWRENCE RD NE	CANTON OH 44705 CANTON OH 44705 CANTON OH 44705 CANTON OH 44705 CANTON OH 44705 CANTON OH 44703 CANTON OH 44703 CANTON OH 44705 CANTON OH 44705 CANTON OH 44705 CANTON OH 44707 CANTON OH 44703 CANTON OH 44703 CANTON OH 44705 CANTON OH 44704	292.49 43.11 353.72 152.48 2061.44 339.7 43.11 397.13 391.87 294.78 326.93 39.45 138.36 193.34 110.24 43.11 157.3 706.77 823.29 375.3 205.88 163.92 531.67 508.71 205.88 466.27	183.22 6.66 361.4 88.73 229.14 6.66 34.92 103.33 202.99 91.31 37.75 115.53 69.18 105.14 6.66 88.99 141.16 221.65 82.78 23.25 42.33 63.19 80.75 23.25 158.09	9.18 0 1175.08 47.94 111.16 0 104.67 0 0 90.6 0 9.18 0 158.01 254.78 89.51 32.1 56.67 84 102.71 84,102.11 121,121 183.75	0 0 0 0 0 0 0 0 0 0 0 0 0 0 0 0 0 0 0	
712 IRONWOOD ST SW 2649 ELLIS AVE NE 5237 TANAGER AVE NE 4831 KIRBY AVE NE 1802 NAVARRE RD SW 4658 14TH ST NW 935 RIOGE RD NW 1517 IOWA PL NE 138 HARRISON AVE SW 2722 MAXINE AVE NE 1239 WELLS AVE SW 3191 WICKER ST NE 1610 CEDARCREST AVE SW 1223 DOUGHERTY PL NW 2140 HUNTING VALLEY ST NW 1328 ST ELMO AVE NE 2414 GLENMONT DR NW 1512 14TH ST SE 310 HAZLETT AVE NW 1727 EDWARDS AVE NE 1321 4TH ST NW 3062 TUSCARAWAS ST W 1817 PENN PL NE 2117 MAPLE AVE NE	CANTON OH 44705 CANTON OH 44705 CANTON OH 44705 CANTON OH 44705 CANTON OH 44705 CANTON OH 44703 CANTON OH 44703 CANTON OH 44705 CANTON OH 44705 CANTON OH 44705 CANTON OH 44707 CANTON OH 44707 CANTON OH 44703 N CANTON OH 44703 CANTON OH 44708 CANTON OH 44708	292.49 43.11 353.72 152.48 2061.44 339.7 43.11 397.13 391.87 294.78 326.93 39.45 138.36 193.34 110.24 43.11 157.3 706.77 823.29 375.3 205.88 163.92 531.67 508.71 205.88 465.27 373.72	183.22 6.66 301.4 88.73 881.96 229.14 6.65 34.92 103.33 202.93 91.31 37.75 115.53 69.18 105.14 6.66 88.98 141.16 221.65 82.78 23.25 42.33 63.19 80.75 23.25 158.09 186.07	9.18 0 1176.08 47.94 111.16 0 104.67 0 0 90.6 0 9.18 0 158.01 254.78 89.51 32.1 56.67 84 102.71 32.1 183.75 219.65	0 0 0 0 0 0 0 0 0 0 0 0 0 0 0 0 0 0 0	
712 IRONWOOD ST SW 2649 ELLIS AVE NE 5237 TANAGER AVE NE 4831 KIRBY AVE NE 1802 NAVARRE RD SW 465B 14TH ST NW 935 RIDGE RD NW 1517 IOWA PL NE 138 HARRISON AVE SW 2722 MAXINE AVE NE 1239 WELLS AVE SW 3191 WICKER ST NE 1610 CEDARCREST AVE SW 1223 DOUGHERTY PL NW 1240 HUNTING VALLEY ST NW 1328 ST ELMO AVE NE 2414 GLENMONT DR NW 1512 14TH ST SE 310 HAZLETT AVE NW 1727 EDWARDS AVE NE 1321 4TH ST NW 3062 TUSCARAWAS ST W 1817 PENN PL NE 2117 MAPLE AVE NE 314 WOODLAND AVE NW 718 LAWRENCE RD NE	CANTON OH 44705 CANTON OH 44705 CANTON OH 44705 CANTON OH 44705 CANTON OH 44705 CANTON OH 44703 CANTON OH 44703 CANTON OH 44705 CANTON OH 44705 CANTON OH 44705 CANTON OH 44707 CANTON OH 44703 CANTON OH 44703 CANTON OH 44705 CANTON OH 44704	292.49 43.11 353.72 152.48 2061.44 339.7 43.11 397.13 391.87 294.78 326.93 39.45 138.36 193.34 110.24 43.11 157.3 706.77 823.29 375.3 205.88 163.92 531.67 508.71 205.88 466.27	183.22 6.66 361.4 88.73 881.96 229.14 6.66 34.92 91.31 37.75 115.53 69.18 105.14 6.66 88.98 141.16 221.65 82.78 23.25 42.33 63.19 80.75 23.25 158.09 186.07 32.61	9.18 0 1176.08 47.94 111.16 0 104.67 0 90.6 0 90.6 0 90.6 0 9.18 89.51 32.1 155.67 84 102.71 32.1 183.75 219.65 43.41	0 0 0 0 0 0 0 0 0 0 0 0 0 0 0 0 0 0 0	
712 IRONWOOD ST SW 2649 ELLIS AVE NE 5237 TANAGER AVE NE 4831 KIRBY AVE NE 1802 NAVARRE RD SW 4658 14TH ST NW 935 RIDGE RD NW 1517 IOWA PL NE 138 HARRISON AVE SW 2722 MAXINE AVE NE 1239 WELLS AVE SW 3191 WICKER ST NE 1610 CEDARCREST AVE SW 1223 DOUGHERST AVE SW 1224 OHUNTING VALLEY ST NW 1328 ST ELMO AVE NE 2414 GLENMONT DR NW 1512 14TH ST SE 310 HAZLETT AVE NW 1727 EDWARDS AVE NE 1321 4TH ST NW 3062 TUSCARAWAS ST W 1817 PENN PL NE 2140 WOODLAND AVE NW 718 LAWRENCE RD NE 1337 MARYLAND AVE SW	CANTON OH 44705 CANTON OH 44705 CANTON OH 44705 CANTON OH 44705 CANTON OH 44705 CANTON OH 44708 CANTON OH 44703 CANTON OH 44705 CANTON OH 44705 CANTON OH 44707 CANTON OH 44707 CANTON OH 44703 N CANTON OH 44705 CANTON OH 44703 CANTON OH 44703 CANTON OH 44703 CANTON OH 44704 CANTON OH 44704 CANTON OH 44704 CANTON OH 44704	292.49 43.11 353.72 152.48 2061.44 339.7 43.11 397.13 391.87 294.78 326.93 39.45 138.36 193.34 110.24 43.11 157.3 706.77 823.29 375.3 205.88 163.92 531.67 508.71 205.88 465.27 373.72	183.22 6.66 301.4 88.73 881.96 229.14 6.65 34.92 103.33 202.93 91.31 37.75 115.53 69.18 105.14 6.66 88.98 141.16 221.65 82.78 23.25 42.33 63.19 80.75 23.25 158.09 186.07	9.18 0 1176.08 47.94 111.16 0 104.67 0 0 90.6 0 9.18 0 158.01 254.78 89.51 32.1 56.67 84 102.71 32.1 183.75 219.65	0 0 0 0 0 0 0 0 0 0 0 0 0 0 0 0 0 0 0	
712 IRONWOOD ST SW 2649 ELLIS AVE NE 5237 TANAGER AVE NE 4831 KIRBY AVE NE 1802 NAVARRE RD SW 4658 14TH ST NW 935 RIOGE RD NW 1517 IOWA PL NE 138 HARRISON AVE SW 2722 MAXINE AVE NE 139 WICKER ST NE 1610 CEDARCREST AVE SW 1223 DOUGHERTY PL NW 2140 HUNTING VALLEY ST NW 1328 ST ELMO AVE NE 2414 GLENMONT DR NW 1512 14TH ST SE 310 HAZLETT AVE NW 1727 EDWARDS AVE NE 1321 4TH ST NU 3062 TUSCARAWAS ST W 1817 PENN PL NE 2117 MAPLE AVE NE 3140 WOODLAND AVE NW 718 LAWRENCE RD NE 1337 MARYLAND AVE SW 2245 16TH ST NE	CANTON OH 44705 CANTON OH 44705 CANTON OH 44705 CANTON OH 44705 CANTON OH 44705 CANTON OH 44708 CANTON OH 44703 CANTON OH 44705 CANTON OH 44705 CANTON OH 44707 CANTON OH 44707 CANTON OH 44707 CANTON OH 44703 N CANTON OH 44703 N CANTON OH 44705 CANTON OH 44705 CANTON OH 44705 CANTON OH 44708 CANTON OH 44708 CANTON OH 44708 CANTON OH 44708 CANTON OH 44708 CANTON OH 44708 CANTON OH 44703 CANTON OH 44703 CANTON OH 44704 CANTON OH 44704	292.49 43.11 353.72 152.48 2061.44 339.7 43.11 391.87 294.78 326.93 39.45 138.36 193.34 110.24 43.11 157.3 706.77 823.29 375.3 205.88 163.92 531.67 508.71 205.88 465.27 373.72 274.16	183.22 6.66 361.4 88.73 881.96 229.14 6.66 34.92 91.31 37.75 115.53 69.18 105.14 6.66 88.98 141.16 221.65 82.78 23.25 42.33 63.19 80.75 23.25 158.09 186.07 32.61	9.18 0 1176.08 47.94 111.16 0 104.67 0 90.6 0 90.6 0 90.6 0 9.18 89.51 32.1 155.67 84 102.71 32.1 183.75 219.65 43.41	0 0 0 0 0 0 0 0 0 0 0 0 0 0 0 0 0 0 0	
712 IRONWOOD ST SW 2649 ELLIS AVE NE 5237 TANAGER AVE NE 4831 KIRBY AVE NE 1802 NAVARRE RD SW 4658 14TH ST NW 935 RIOGE RD NW 1517 IOWA PL NE 138 HARRISON AVE SW 2722 MAXINE AVE NE 139 WELLS AVE SW 3191 WICKER ST NE 1610 CEDARCREST AVE SW 1223 DOUGHERTY PL NW 2140 HUNTING VALLEY ST NW 1328 ST ELMO AVE NE 2144 GLENMONT DR NW 1512 14TH ST SE 310 HAZLETT AVE NW 1522 14TH ST SE 310 HAZLETT AVE NW 1522 14TH ST SE 310 HAZLETT AVE NW 1727 EDWARDS AVE NE 1321 4TH ST NW 3062 TUSCARAWAS ST W 1817 PENN PL NE 2117 MAPLE AVE NE 3140 WOODLAND AVE NW 718 LAWRENCE RD NE 1337 MARYLAND AVE SW 2245 IGTH ST NE 4828 CRANBERRY AVE NW	CANTON OH 44705 CANTON OH 44705 CANTON OH 44705 CANTON OH 44705 CANTON OH 44705 CANTON OH 44703 CANTON OH 44703 CANTON OH 44705 CANTON OH 44705 CANTON OH 44705 CANTON OH 44707 CANTON OH 44707 CANTON OH 44703 CANTON OH 44705 CANTON OH 44705 CANTON OH 44705 CANTON OH 44708 CANTON OH 44708 CANTON OH 44708 CANTON OH 44708 CANTON OH 44708 CANTON OH 44708 CANTON OH 44704 CANTON OH 44705 CANTON OH 44705	292.49 43.11 353.72 152.48 2061.44 339.7 43.11 391.87 294.78 326.93 39.45 138.36 193.34 110.24 43.11 157.3 706.77 823.29 375.3 205.88 163.92 531.67 508.71 205.88 465.27 373.72 274.16 131.26	183.22 6.66 361.4 88.73 881.96 229.14 6.66 34.92 103.33 202.99 91.31 37.75 115.53 69.18 105.14 6.66 88.98 105.14 6.66 81.41.16 221.65 82.78 23.25 42.33 63.19 80.75 23.25 158.09 186.09 18.09	9.18 0 0 1175.08 0 9.18 47.94 111.16 0 104.67 0 0 90.6 0 90.6 0 91.8 0 158.01 254.78 89.51 32.1 55.67 84 4 102.71 32.1 183.75 219.657 84.41 81.69	0 0 0 0 0 0 0 0 0 0 0 0 0 0 0 0 0 0 0	
712 IRONWOOD ST SW 2649 ELLIS AVE NE 5237 TANAGER AVE NE 4831 KIRBY AVE NE 1802 NAVARRE RD SW 4658 14TH ST NW 935 RIDGE RD NW 1517 IOWA PL NE 138 HARRISON AVE SW 2722 MAXINE AVE NE 1239 WELLS AVE SW 3191 WICKER ST NE 1610 CEDARCREST AVE SW 1223 DOUGHERTY PL NW 2140 HUNTING VALLEY ST NW 1328 ST ELMO AVE NE 2414 GLENMONT DR NW 1512 14TH ST SE 310 HAZLETT AVE NW 1727 EDWARDS AVE NE 1321 4TH ST NW 3062 TUSCARAWAS ST W 1817 PENN PL NE 2117 MAPLE AVE NE 3140 WOODLAND AVE NW 718 LAWRENCE RD NE 1337 MARYLAND AVE SW 2245 16TH ST NE 4828 CRANBERRY AVE NW 1351 GARFIELD AVE SW	CANTON OH 44705 CANTON OH 44705 CANTON OH 44705 CANTON OH 44705 CANTON OH 44705 CANTON OH 44703 CANTON OH 44703 CANTON OH 44705 CANTON OH 44705 CANTON OH 44705 CANTON OH 44707 CANTON OH 44707 CANTON OH 44703 CANTON OH 44705 CANTON OH 44708 CANTON OH 44708 CANTON OH 44705 CANTON OH 44704 CANTON OH 44714 CANTON OH 44704 CANTON OH 44704 CANTON OH 44705 CANTON OH 44704 CANTON OH 44704 CANTON OH 44705 CANTON OH 44705 CANTON OH 44704 CANTON OH 44705 CANTON OH 44705	292.49 43.11 353.72 152.48 2061.44 339.7 43.11 397.13 391.87 294.78 326.93 39.45 193.34 110.24 43.11 157.3 205.88 163.92 375.3 205.88 163.92 531.67 508.71 205.88 466.27 373.72 274.16 131.26 557.7	183.22 6.66 361.4 88.73 881.96 229.14 6.66 34.92 103.33 202.99 91.31 37.75 115.53 60.19 105.14 6.66 88.99 141.16 221.65 82.78 23.25 42.33 63.19 80.75 23.25 158.09 186.07 32.61 62.99 128.32	9.18 0 1175.08 47.94 111.16 0 104.67 0 0 90.6 0 90.6 0 9.18 0 158.01 32.1 55.67 84 89.51 32.1 56.67 82.1 183.75 219.65 43.41 81.69 139.96	0 0 0 0 0 0 0 0 0 0 0 0 0 0 0 0 0 0 0	
712 IRONWOOD ST SW 2649 ELLIS AVE NE 5237 TANAGER AVE NE 4831 KIRBY AVE NE 1802 NAVARRE RD SW 4658 14TH ST NW 935 RIOGE RD NW 1517 IOWA PL NE 138 HARRISON AVE SW 2722 MAXINE AVE NE 1239 WELLS AVE SW 2123 WELLS AVE SW 1231 UICKER ST NE 1610 CEDARCREST AVE SW 1223 DOUGHERTY PL NW 2140 HUNTING VALLEY ST NW 1328 ST ELMO AVE NE 2414 GLENMONT DR NW 1512 14TH ST SE 310 HAZLETT AVE NW 1512 14TH ST SE 310 HAZLETT AVE NW 1512 14TH ST SE 310 HAZLETT AVE NW 1727 EDWARDS AVE NE 1321 4TH ST NU 3062 TUSCARAWAS ST W 1817 PENN PL NE 2117 MAPLE AVE NE 3140 WOODLAND AVE NW 718 LAWRENCE RD NE 1337 MARYLAND AVE SW 2245 16TH ST NE 4828 CRANBERRY AVE NW 1315 I GARFIELD AVE SW 902 19TH ST NE	CANTON OH 44705 CANTON OH 44705 CANTON OH 44705 CANTON OH 44705 CANTON OH 44708 CANTON OH 44703 CANTON OH 44703 CANTON OH 44705 CANTON OH 44705 CANTON OH 44707 CANTON OH 44707 CANTON OH 44707 CANTON OH 44703 CANTON OH 44705 CANTON OH 44705 CANTON OH 44705 CANTON OH 44705 CANTON OH 44705 CANTON OH 44705 CANTON OH 44703 CANTON OH 44703 CANTON OH 44703 CANTON OH 44703 CANTON OH 44704 CANTON OH 44705 CANTON OH 44704 CANTON OH 44704 CANTON OH 44705 CANTON OH 44705	292.49 43.11 353.72 152.48 2061.44 339.7 43.11 391.87 294.78 326.93 39.45 138.36 193.34 110.24 43.11 157.3 706.77 823.29 375.3 205.88 163.92 531.67 508.71 205.88 465.27 373.72 274.16 131.26 557.7 1425.12	183.22 6.66 361.4 88.73 881.96 229.14 6.65 34.92 91.31 37.75 115.53 69.18 105.14 6.66 88.99 8.8.98 23.25 42.33 63.19 80.75 23.25 158.07 32.61 62.99 128.32 961.51 58.75	9.18 0 1176.08 47.94 111.16 0 104.67 0 0 90.6 0 90.6 0 9.18 0 158.01 254.78 89.51 32.1 56.67 84 102.71 32.1 183.75 219.65 43.41 81.69 139.96 525.5 78.86	0 0 0 0 0 0 0 0 0 0 0 0 0 0 0 0 0 0 0	
712 IRONWOOD ST SW 2649 ELLIS AVE NE 5237 TANAGER AVE NE 4831 KIRBY AVE NE 1802 NAVARRE RD SW 4658 14TH ST NW 935 RIOGE RD NW 1517 IOWA PL NE 138 HARRISON AVE SW 2722 MAXINE AVE NE 1239 WELLS AVE SW 2191 WICKER ST NE 1610 CEDARCREST AVE SW 1232 DOUGHERTY PL NW 2140 HUNTING VALLEY ST NW 1228 ST ELMO AVE NE 2414 GLENMONT DR NW 1512 14TH ST SE 310 HAZLETT AVE NW 1512 14TH ST SE 310 HAZLETT AVE NW 1512 14TH ST SE 310 WOODLAND AVE NE 1321 4TH ST NU 3062 TUSCARAWAS ST W 1817 PENN PL NE 2117 MAPLE AVE NE 314 OWOODLAND AVE NW 718 LAWRENCE RD NE 1337 MARYLAND AVE SW 2245 16TH ST NE 4828 CRANBERRY AVE NW 1313 GARFIELD AVE SW 902 19TH ST NE 427 VALLEYVIEW AVE NW	CANTON OH 44705 CANTON OH 44705 CANTON OH 44705 CANTON OH 44705 CANTON OH 44705 CANTON OH 44703 CANTON OH 44703 CANTON OH 44705 CANTON OH 44705 CANTON OH 44705 CANTON OH 44707 CANTON OH 44707 CANTON OH 44703 N CANTON OH 44703 CANTON OH 44703 CANTON OH 44705 CANTON OH 44703 CANTON OH 44703 CANTON OH 44703 CANTON OH 44703 CANTON OH 44703 CANTON OH 44704 CANTON OH 44704 CANTON OH 44704 CANTON OH 44704 CANTON OH 44705 CANTON OH 44704 CANTON OH 44705 CANTON OH 44706 CANTON OH 44714	292.49 43.11 353.72 152.48 2061.44 339.7 43.11 391.87 294.78 326.93 39.45 138.36 193.34 110.24 43.11 157.3 706.77 823.29 375.3 205.88 163.92 331.67 508.71 205.88 466.27 373.72 274.16 131.26 557.7 1425.12 462.72 115.48	183.22 6.66 361.4 88.73 881.96 229.14 6.65 34.92 103.33 202.99 91.31 37.75 115.53 69.18 105.14 6.66 88.98 105.14 6.66 81.16 221.65 82.78 23.25 42.33 63.19 80.75 23.25 158.09 138.607 32.61 62.99 128.32 961.51 58.75 72.44	9.18 0 0 1175.08 0 9.18 47.94 111.16 0 104.67 0 0 90.6 0 90.6 0 9.18 0 0 9.18 0 0 9.18 0 0 9.18 0 158.01 254.78 89.51 32.1 556.67 84 102.71 32.1 183.75 219.667 84.341 81.69 139.96 525.5 78.86 641.34	0 0 0 0 0 0 0 0 0 0 0 0 0 0 0 0 0 0 0	
712 IRONWOOD ST SW 2649 ELLIS AVE NE 5237 TANAGER AVE NE 4831 KIRBY AVE NE 1802 NAVARRE RD SW 4658 14TH ST NW 935 RIOGE RD NW 1517 IOWA PL NE 138 HARRISON AVE SW 2722 MAXINE AVE NE 1239 WELLS AVE SW 3191 WICKER ST NE 1610 CEDARCREST AVE SW 1223 DOUGHERTY PL NW 2140 HUNTING VALLEY ST NW 1328 ST ELMO AVE NE 2144 GLENMONT DR NW 1512 147H ST SE 310 HAZLETT AVE NW 1522 147H ST SE 310 HAZLETT AVE NW 1727 EDWARDS AVE NE 1321 4TH ST NW 3062 TUSCARAWAS ST W 1817 PENN PL NE 2117 MAPLE AVE NE 3140 WOODLAND AVE NW 718 LAWRENCE RD NE 1337 MARYLAND AVE SW 2245 167H ST NE 4828 CRANBERRY AVE NW 1351 GARFIELD AVE SW 902 19TH ST NE 427 VALLEYVIEW AVE NW 2034 TUSCARAWAS ST E	CANTON OH 44705 CANTON OH 44705 CANTON OH 44705 CANTON OH 44705 CANTON OH 44705 CANTON OH 44703 CANTON OH 44703 CANTON OH 44705 CANTON OH 44705 CANTON OH 44705 CANTON OH 44705 CANTON OH 44707 CANTON OH 44703 N CANTON OH 44703 CANTON OH 44708 CANTON OH 44703 CANTON OH 44704 CANTON OH 44704 CANTON OH 44704 CANTON OH 44705 CANTON OH 44705 CANTON OH 44704 CANTON OH 44705 CANTON OH 44706 CANTON OH 44708 CANTON OH 44708	292.49 43.11 353.72 152.48 2061.44 339.7 43.11 391.87 294.78 326.93 39.45 193.34 110.24 43.11 157.3 706.77 823.29 375.3 205.88 163.92 531.67 508.71 205.88 466.27 373.72 274.16 131.26 557.7 1425.12 462.72 115.48 293.83	183.22 6.66 361.4 88.73 881.96 229.14 6.66 34.92 103.33 202.99 91.31 37.75 115.53 69.18 105.14 6.66 88.918 105.14 6.66 82.78 23.25 42.33 63.19 80.75 23.25 158.09 186.07 32.61 62.99 128.32 961.51 58.72 24.45 58.48	9.18 0 1175.08 9.13 47.94 111.16 0 104.67 0 0 90.6 0 90.6 0 9.18 0 158.01 254.78 89.51 32.1 55.67 84 4 102.71 32.1 183.75 219.65 43.41 81.69 139.96 525.5 78.86 41.34 67.1	0 0 0 0 0 0 0 0 0 0 0 0 0 0 0 0 0 0 0	
712 IRONWOOD ST SW 2649 ELLIS AVE NE 5237 TANAGER AVE NE 4831 KIRBY AVE NE 1802 NAVARRE RD SW 4658 14TH ST NW 935 RIDGE RD NW 1537 IOWA PL NE 138 HARRISON AVE SW 2722 MAXINE AVE NE 1239 WELLS AVE SW 3191 WICKER ST NE 1610 CEDARCREST AVE SW 1223 DOUGHERTY PL NW 1240 HUNTING VALLEY ST NW 1328 ST ELMO AVE NE 2414 GLENMONT DR NW 1512 14TH ST SE 310 HAZLETT AVE NW 1727 EDWARDS AVE NE 1321 4TH ST NW 3062 TUSCARAWAS ST W 1817 PENN PL NE 2117 MAPLE AVE NE 3140 WOODLAND AVE NW 718 LAWRENCE RD NE 1337 MARYLAND AVE SW 2245 16TH ST NE 427 VALLEY VE WW 1351 GARFIELD AVE SW 902 CLINTON AVE SW 902 CLINTON AVE SW 902 LIST NE 427 VALLEY VEW AVE NW 2034 TUSCARAWAS ST E 1465 ALLEN AVE SE	CANTON OH 44705 CANTON OH 44705 CANTON OH 44705 CANTON OH 44705 CANTON OH 44708 CANTON OH 44703 CANTON OH 44703 CANTON OH 44705 CANTON OH 44705 CANTON OH 44705 CANTON OH 44707 CANTON OH 44703 CANTON OH 44703 CANTON OH 44705 CANTON OH 44708 CANTON OH 44708 CANTON OH 44703 CANTON OH 44703 CANTON OH 44703 CANTON OH 44705 CANTON OH 44704 CANTON OH 44709 CANTON OH 44709 CANTON OH 44709 CANTON OH 44709 CANTON OH 44705 CANTON OH 44707	292.49 43.11 353.72 152.48 2061.44 339.7 43.11 397.13 391.87 294.78 326.93 39.45 138.36 193.34 110.24 43.11 157.3 205.88 163.92 531.67 508.71 205.88 465.27 373.72 274.16 131.26 557.7 1425.12 462.72 115.48 293.83 420.17	183.22 6.66 361.4 88.73 229.14 6.66 34.92 103.33 202.99 91.31 37.75 115.53 69.18 40.29 91.31 37.75 115.53 69.18 202.99 91.31 37.75 115.53 69.18 202.99 91.31 202.99 20.99 20	9.18 0 1175.08 47.94 111.16 0 104.67 0 90.6 0 90.6 0 9.18 0 158.01 32.1 56.67 84.9.51 32.1 56.67 84.9.51 32.1 158.07 82.5 76.65 43.41 81.69 139.96 525.5 78.86 41.34 81.67 139.96	0 0 0 0 0 0 0 0 0 0 0 0 0 0 0 0 0 0 0	
712 IRONWOOD ST SW 2649 ELLIS AVE NE 5237 TANAGER AVE NE 4831 KIRBY AVE NE 1802 NAVARRE RD SW 4658 14TH ST NW 935 RIOGE RD NW 1517 IOWA PL NE 138 HARRISON AVE SW 2722 MAXINE AVE NE 1239 WELLS AVE SW 2123 DUGHERTY PL NW 1400 EDDARCREST AVE SW 1223 DOUGHERTY PL NW 2140 HUNTING VALLEY ST NW 1328 ST ELMO AVE NE 2140 HUNTING VALLEY ST NW 1512 14TH ST SE 310 HAZLETT AVE NW 1512 14TH ST SE 310 HAZLETT AVE NW 1727 EDWARDS AVE NE 1217 MAPLE AVE NE 3140 WOODLAND AVE NW 1817 PENN PL NE 2117 MAPLE AVE NE 3140 WOODLAND AVE SW 2245 16TH ST NE 4828 CRANBERRY AVE NW 1351 GARFIELD AVE SW 902 19TH ST NE 427 VALLEYVIEW AVE NW 2034 TUSCARAWAS ST E 1465 ALLEN AVE SE 327 MILLS SW	CANTON OH 44705 CANTON OH 44705 CANTON OH 44705 CANTON OH 44705 CANTON OH 44708 CANTON OH 44703 CANTON OH 44703 CANTON OH 44703 CANTON OH 44705 CANTON OH 44705 CANTON OH 44707 CANTON OH 44707 CANTON OH 44703 CANTON OH 44705 CANTON OH 44706 CANTON OH 44705 CANTON OH 44707 CANTON OH 44707 CANTON OH 44707	292.49 43.11 353.72 152.48 2061.44 339.7 43.11 391.87 294.78 326.93 39.45 138.36 193.34 110.24 43.11 157.3 706.77 823.29 375.3 205.88 163.92 531.67 508.71 205.88 163.92 531.67 508.71 205.88 466.27 373.72 274.16 131.26 557.7 1425.12 462.72 115.48 293.83 420.17 91.83	183.22 6.66 361.4 88.73 881.96 229.14 6.65 34.92 91.31 37.75 115.53 69.18 105.14 6.66 88.99 81.41.16 221.65 82.78 23.25 15.25 158.07 32.61 62.99 128.32 961.51 58.75 72.44 58.48 91.554	9.18 0 0 1176.08 47.94 111.16 0 104.67 0 0 90.6 0 9.18 0 158.01 254.78 89.51 32.1 56.67 84 102.71 82.1 183.75 219.65 43.41 81.69 139.96 525.5 78.86 41.34 67.19 4.49 4.49 4.49 4.49 4.41 52.15	0 0 0 0 0 0 0 0 0 0 0 0 0 0 0 0 0 0 0	
712 IRONWOOD ST SW 2649 ELLIS AVE NE 5237 TANAGER AVE NE 4831 KIRBY AVE NE 1802 NAVARRE RD SW 4658 14TH ST NW 935 RIOGE RD NW 1517 IOWA PL NE 138 HARRISON AVE SW 2722 MAXINE AVE NE 1239 WELLS AVE SW 2191 WICKER ST NE 1610 CEDARCREST AVE SW 1232 DOUGHERTY PL NW 2140 HUNTING VALLEY ST NW 1328 ST ELMO AVE NE 2141 GLENMONT DR NW 1512 14TH ST SE 310 HAZLETT AVE NW 1522 TAYL ST SE 310 HAZLETT AVE NW 1522 14TH ST SE 310 HAZLETT AVE NW 1727 EDWARDS AVE NE 1321 4TH ST NW 3062 TUSCARAWAS ST W 1817 PENN PL NE 2117 MAPLE AVE NE 3140 WOODLAND AVE SW 2245 16TH ST NE 4226 CRANBERRY AVE NW 1351 GARFIELD AVE SW 902 19TH ST NE 427 VALLEYVIEW AVE NW 2034 TUSCARAWAS ST E 1465 ALLEN AVE SE 327 MILL ST SW 936 DUEBER AVE SW	CANTON OH 44705 CANTON OH 44705 CANTON OH 44705 CANTON OH 44705 CANTON OH 44708 CANTON OH 44703 CANTON OH 44703 CANTON OH 44705 CANTON OH 44705 CANTON OH 44705 CANTON OH 44707 CANTON OH 44703 N CANTON OH 44703 CANTON OH 44703 CANTON OH 44703 CANTON OH 44705 CANTON OH 44705 CANTON OH 44705 CANTON OH 44705 CANTON OH 44705 CANTON OH 44705 CANTON OH 44704 CANTON OH 44704 CANTON OH 44704 CANTON OH 44704 CANTON OH 44704 CANTON OH 44705 CANTON OH 44705 CANTON OH 44704 CANTON OH 44705 CANTON OH 44705 CANTON OH 44705 CANTON OH 44705 CANTON OH 44705 CANTON OH 44705 CANTON OH 44706 CANTON OH 44707 CANTON OH 44707	292.49 43.11 353.72 152.48 2061.44 339.7 43.11 391.87 294.78 326.93 39.45 138.36 193.34 110.24 43.11 157.3 706.77 823.29 375.3 205.88 163.92 531.67 508.71 205.88 465.27 373.72 274.16 131.26 557.7 1425.12 462.72 115.48 293.83 420.17 91.83	183.22 6.66 361.4 88.73 881.96 229.14 6.65 34.92 91.31 37.75 115.53 69.18 105.14 6.66 88.99 13.1 221.65 82.78 23.25 158.09 186.07 32.61 62.99 128.32 961.51 58.75 72.44 58.78 89.22	9.18 0 0 1176.08 0 9.18 47.94 111.16 0 104.67 0 0 90.6 0 90.6 0 9.18 0 0 9.18 0 0 9.18 0 0 9.18 0 0 9.18 0 0 9.18 0 0 9.18 0 0 9.18 158.01 254.78 89.51 32.1 158.01 254.78 89.51 32.1 183.75 219.65 219.65 52.55 78.86 41.34 67.1 9.45 53.54	0 0 0 0 0 0 0 0 0 0 0 0 0 0 0 0 0 0 0	
712 IRONWOOD ST SW 2649 ELLIS AVE NE 5237 TANAGER AVE NE 4831 KIRBY AVE NE 1802 NAVARRE RD SW 4658 14TH ST NW 935 RIOGE RD NW 1517 IOWA PL NE 138 HARRISON AVE SW 2722 MAXINE AVE NE 139 WELLS AVE SW 3191 WICKER ST NE 1610 CEDARCREST AVE SW 1223 DOUGHERTY PL NW 2140 HUNTING VALLEY ST NW 1328 ST ELMO AVE NE 2144 GLENMONT DR NW 1512 14TH ST SE 310 HAZLETT AVE NW 1727 EDWARDS AVE NE 1321 4TH ST NW 3062 TUSCARAWAS ST W 1817 PENN PL NE 2117 MAPLE AVE NE 3140 WOODLAND AVE NW 718 LAWRENCE RD NE 1337 MARYLAND AVE SW 2245 IGTH ST NE 4828 CRANBERRY AVE NW 1313 GARFIELD AVE SW 902 19TH ST NE 427 VALLEYVIEW AVE NW 2034 TUSCARAWAS ST E 1465 ALLEN AVE SE 327 MILL ST SW 936 DUEBER AVE SW 1344 DUNKEITH DR NW	CANTON OH 44705 CANTON OH 44705 CANTON OH 44705 CANTON OH 44705 CANTON OH 44705 CANTON OH 44703 CANTON OH 44703 CANTON OH 44703 CANTON OH 44705 CANTON OH 44705 CANTON OH 44705 CANTON OH 44707 CANTON OH 44703 N CANTON OH 44703 CANTON OH 44705 CANTON OH 44708 CANTON OH 44708 CANTON OH 44708 CANTON OH 44708 CANTON OH 44708 CANTON OH 44708 CANTON OH 44704 CANTON OH 44704 CANTON OH 44704 CANTON OH 44704 CANTON OH 44705 CANTON OH 44705 CANTON OH 44704 CANTON OH 44704 CANTON OH 44705 CANTON OH 44707 CANTON OH 44707 CANTON OH 44707 CANTON OH 44705 CANTON OH 44707 CANTON OH 44705	292.49 43.11 353.72 152.48 2061.44 339.7 43.11 391.87 294.78 326.93 39.45 138.36 193.34 110.24 43.11 157.3 706.77 823.29 375.3 205.88 163.92 531.67 508.71 205.88 465.27 373.72 274.16 131.26 557.7 1425.12 462.72 115.48 293.83 420.17 91.83	183.22 6.66 361.4 88.73 881.96 229.14 6.66 34.92 103.33 202.99 91.31 37.75 115.53 69.18 105.14 6.66 88.93 105.14 6.66 81.91 221.65 82.78 23.25 158.09 186.07 32.61 62.99 128.32 961.51 58.75 58.75 58.75 58.75 58.75 15.87 58.75 15.87 58.75 15.87 58.75 15.87 58.75 12.83 12.	9.18 0 0 1175.08 0 9.18 47.94 111.16 0 0 104.67 0 0 90.6 0 90.6 0 9.18 0 0 9.18 0 158.01 254.78 89.51 32.1 554.78 89.51 32.1 183.75 219.657 84 4 102.71 32.1 183.75 219.657 84 4 34.1 81.69 139.96 555.55 78.86 41.34 67.1 94.49 21.755 63.55 63.55 63.55 63.55 63.55 63.55 63.55 78.86 78.86 78.85 78.86 78.85 78.86 78.85 78.55 78.85 78	0 0 0 0 0 0 0 0 0 0 0 0 0 0 0 0 0 0 0	
712 IRONWOOD ST SW 2649 ELLIS AVE NE 5237 TANAGER AVE NE 4831 KIRBY AVE NE 1802 NAVARRE RD SW 4658 14TH ST NW 935 RIOGE RD NW 1517 IOWA PL NE 138 HARRISON AVE SW 2722 MAXINE AVE NE 1239 WELLS AVE SW 3191 WICKER ST NE 1610 CEDARCREST AVE SW 1223 DOUGHERTY PL NW 2140 HUNTING VALLEY ST NW 1328 ST ELMO AVE NE 2144 GLENMONT DR NW 1512 14TH ST SE 310 HAZLETT AVE NW 1727 EDWARDS AVE NE 1321 4TH ST NW 3062 TUSCARAWAS ST W 1817 PENN PL NE 2117 MAPLE AVE NE 3140 WOODLAND AVE NW 718 LAWRENCE RD NE 1337 MARYLAND AVE SW 2245 16TH ST NE 4828 CRANBERRY AVE NW 1351 GARFIELD AVE SW 902 CLINTON AVE SW 903 GDUEBER AVE SW 1344 DUNKETH DR NW 1836 MAPLE AVE NE	CANTON OH 44705 CANTON OH 44705 CANTON OH 44705 CANTON OH 44705 CANTON OH 44703 CANTON OH 44703 CANTON OH 44703 CANTON OH 44705 CANTON OH 44705 CANTON OH 44705 CANTON OH 44705 CANTON OH 44707 CANTON OH 44703 N CANTON OH 44705 CANTON OH 44705 CANTON OH 44708 CANTON OH 44709 CANTON OH 44709 CANTON OH 44709 CANTON OH 44705 CANTON OH 44706 CANTON OH 44707 CANTON OH 44707 CANTON OH 44707 CANTON OH 44705 CANTON OH 44705 CANTON OH 44705 CANTON OH 44706 CANTON OH 44706 CANTON OH 44705	292.49 43.11 353.72 152.48 2061.44 339.7 43.11 397.13 391.87 294.78 326.93 39.45 193.34 110.24 43.11 157.3 706.77 823.29 375.3 205.88 163.92 531.67 508.71 205.88 465.27 373.72 274.16 131.26 557.7 1425.12 462.72 214.5 131.26 557.7 1425.12 462.72 214.6 131.26 557.7	183.22 6.66 361.4 88.73 881.96 229.14 6.66 34.92 103.33 202.99 91.31 37.75 115.53 69.18 105.14 6.66 88.98 141.16 221.65 82.78 23.25 42.33 63.19 80.75 23.25 158.09 186.07 32.61 62.99 128.32 961.51 58.75 128.32 961.51 58.75 128.32 961.51 58.75 128.32 961.51 58.75 128.32 961.51 58.75 128.32 961.51 58.75 128.32 961.51 58.75 128.32 961.51 58.75 128.32 961.51 58.75 128.32 961.51 58.75 128.32 128.3	9.18 0 1175.08 47.94 111.16 0 104.67 0 0 90.6 0 90.6 0 9.18 0 158.01 254.78 88.951 32.1 55.67 84 102.71 183.75 219.65 43.41 83.55 219.65 43.41 81.69 139.96 525.5 78.86 41.34 67.1 94.49 21.75 63.54 0 0	0 0 0 0 0 0 0 0 0 0 0 0 0 0 0 0 0 0 0	
712 IRONWOOD ST SW 2649 ELLIS AVE NE 5237 TANAGER AVE NE 4831 KIRBY AVE NE 1802 NAVARRE RD SW 4658 14TH ST NW 935 RIOGE RD NW 1517 IOWA PL NE 138 HARRISON AVE SW 2722 MAXINE AVE NE 139 WELLS AVE SW 3191 WICKER ST NE 1610 CEDARCREST AVE SW 1223 DOUGHERTY PL NW 2140 HUNTING VALLEY ST NW 1328 ST ELMO AVE NE 2144 GLENMONT DR NW 1512 14TH ST SE 310 HAZLETT AVE NW 1727 EDWARDS AVE NE 1321 4TH ST NW 3062 TUSCARAWAS ST W 1817 PENN PL NE 2117 MAPLE AVE NE 3140 WOODLAND AVE NW 718 LAWRENCE RD NE 1337 MARYLAND AVE SW 2245 IGTH ST NE 4828 CRANBERRY AVE NW 1313 GARFIELD AVE SW 902 19TH ST NE 427 VALLEYVIEW AVE NW 2034 TUSCARAWAS ST E 1465 ALLEN AVE SE 327 MILL ST SW 936 DUEBER AVE SW 1344 DUNKEITH DR NW	CANTON OH 44705 CANTON OH 44705 CANTON OH 44705 CANTON OH 44705 CANTON OH 44705 CANTON OH 44703 CANTON OH 44703 CANTON OH 44703 CANTON OH 44705 CANTON OH 44705 CANTON OH 44705 CANTON OH 44707 CANTON OH 44703 N CANTON OH 44703 CANTON OH 44705 CANTON OH 44708 CANTON OH 44708 CANTON OH 44708 CANTON OH 44708 CANTON OH 44708 CANTON OH 44708 CANTON OH 44704 CANTON OH 44704 CANTON OH 44704 CANTON OH 44704 CANTON OH 44705 CANTON OH 44705 CANTON OH 44704 CANTON OH 44704 CANTON OH 44705 CANTON OH 44707 CANTON OH 44707 CANTON OH 44707 CANTON OH 44705 CANTON OH 44707 CANTON OH 44705	292.49 43.11 353.72 152.48 2061.44 339.7 43.11 391.87 294.78 326.93 39.45 138.36 193.34 110.24 43.11 157.3 706.77 823.29 375.3 205.88 163.92 531.67 508.71 205.88 465.27 373.72 274.16 131.26 557.7 1425.12 462.72 115.48 293.83 420.17 91.83	183.22 6.66 361.4 88.73 881.96 229.14 6.66 34.92 103.33 202.99 91.31 37.75 115.53 69.18 105.14 6.66 88.93 105.14 6.66 81.91 221.65 82.78 23.25 158.09 186.07 32.61 62.99 128.32 961.51 58.75 58.75 58.75 58.75 58.75 15.87 58.75 15.87 58.75 15.87 58.75 15.87 58.75 12.83 12.	9.18 0 0 1175.08 0 9.18 47.94 111.16 0 0 104.67 0 0 90.6 0 90.6 0 9.18 0 0 9.18 0 158.01 254.78 89.51 32.1 554.78 89.51 32.1 183.75 219.657 84 4 102.71 32.1 183.75 219.657 84 4 34.1 81.69 139.96 555.55 78.86 41.34 67.1 94.49 21.755 63.55 63.55 63.55 63.55 63.55 63.55 63.55 78.86 78.86 78.85 78.86 78.85 78.86 78.85 78.55 78.85 78	0 0 0 0 0 0 0 0 0 0 0 0 0 0 0 0 0 0 0	

	CREECO HOLDINGELLC
30400-002 1047-005	CRESCO HOLDINGS LLC CRESCO HOLDINGS LLC
19033-006	CRESCO HOLDINGS LLC
30688-003	CRESCO HOLDINGS LLC
35438-006	CRYSTAL COPE
23893-001	CRYSTAL DICKERHOFF
12724-003	CYNTHIA PAPPAS
25861-002	D/T T PROPERTIES LLC
21813-002	DALE SECKLER
23061-002	DAMIEN FOSTER
41836-005	DAMON OPREAN
34152-004	DAMON OPREAN
41837-004	DAMON OPREAN
14491-002	DAN DEWALT
1444-002	DANDI HEASLEY
14597-001	DANIEL BAILEY
14596-002	DANIEL BAILEY
23397-003	DANIEL BILLETER
39317-003	DANIEL DOYLE
4444-005	DANIEL MARTIN
14191-003	DANIEL MAYLE
43691-006	DANIEL RITCHEY
18812-005	DANIEL WILSON
34143-002	DANIEL YINGLING
7406-004	DANIELLE NICHOLSON
38686-002	DANIELLE PEREZ
21466-004	DAVCO SYSTEMS INC
18811-003	DAVID ADKINS
19354-004	DAVID ALKIRE
12055-002	DAVID BRODY
33040-002	DAVID DENNISON
12605-003	DAVID GEIBEL
12605-002	DAVID GEIBEL
30631-002	DAVID HALL
39700-002 31947-002	DAVID JAMES DAVID KRAKORA
20933-003	DAVID KRAKORA
3986-002	DAVID LYON
14519-002	DAVID SEYMOUR
16103-004	DAVID SEAMOOR
34615-001	DAWN JONES
30687-004	DEANTE MONTGOMERY
51-001	DEBORAH MASON
3423-002	DEBRA BUTCHER
3494-001	DEBRA EARLEY
1043-004	DEBRA SMITH
1043-004 6753-002	DEBRA SMITH DEBRA YORK
6753-002	DEBRA YORK
6753-002 2541-002	DEBRA YORK DELADEAYE EARLEY
6753-002 2541-002 22135-005	DEBRA YORK DELADEAYE EARLEY DELORIS MAYLE
6753-002 2541-002 22135-005 9604-001	DEBRA YORK DELADEAYE EARLEY DELORIS MAYLE DELORIS SHULL
6753-002 2541-002 22135-005 9604-001 41661-003	DEBRA YORK DELADEAYE EARLEY DELORIS MAYLE DELORIS SHULL DEMITREOS ARMATAS
6753-002 2541-002 22135-005 9604-001 41661-003 18008-006	DEBRA YORK DELADEAYE EARLEY DELORIS MAYLE DELORIS SHULL DEMITREOS ARMATAS DENISE AU DENISE JOHNSON DENISE MUCCI
6753-002 2541-002 22135-005 9604-001 41661-003 18008-006 11710-004	DEBRA YORK DELADEAYE EARLEY DELORIS MAYLE DELORIS SHULL DEMITREOS ARMATAS DENISE AU DENISE JOHNSON DENISE MUCCI DENIS SNYDER
6753-002 2541-002 22135-005 9604-001 41661-003 18008-006 11710-004 27824-003	DEBRA YORK DELADEAYE EARLEY DELORIS MAYLE DECORIS SHULL DEMITREOS ARMATAS DENISE AU DENISE JOHNSON DENISE MUCCI DENNIS SNYDER DENYCE TYSON
5753-002 2541-002 22135-005 9604-001 41661-003 18008-006 11710-004 27824-003 25476-002 19465-001 35909-002	DEBRA YORK DELADEAYE EARLEY DELORIS MAYLE DELORIS SHULL DEMITREOS ARMATAS DENISE AU DENISE JOHNSON DENISE JOHNSON DENISE SMUCEI DENNIS SNYDER DENYCE TYSON DERKE ZERBE
5753-002 2541-002 22135-005 9604-001 41661-003 18008-006 11710-004 27824-003 25476-002 19465-001 35909-002 21517-003	DEBRA YORK DELADEAYE EARLEY DELORIS MAYLE DELORIS SHUIL DEMITREOS ARMATAS DENISE AU DENISE JOHNSON DENISE MUCCI DENIS SMYDER DENYCE TYSON DERKE ZERBE DEVON EDWARDS
6753-002 2541-002 22135-005 9604-001 41661-003 18008-006 11710-004 27824-003 25476-002 19465-001 35909-002 21517-003 19502-005	DEBRA YORK DELADEAYE EARLEY DELORIS MAYLE DEMISTREOS ARMATAS DENISE AU DENISE JOHNSON DENISE MUCCI DENISS MYDER DENYCE TYSON DERKZ ERBE DEVON EOWARDS DIAMOND HALL
5753-002 2541-002 22135-005 9604-001 41661-003 18008-006 11710-004 27824-003 25476-002 19465-001 35909-002 21517-003 19502-005 28581-006	DEBRA YORK DELADEAYE EARLEY DELORIS MAYLE DENIS SHULL DEMITREOS ARMATAS DENISE AU DENISE JOHNSON DENISE MUCCI DENNIS SNYDER DENYE TYSON DERKZ ZERBE DEVOR EOWARDS DIAMOND HALL DIANE BEYMER
6753-002 2541-002 22135-005 9604-001 41661-003 18008-006 11710-004 27824-003 25476-002 19465-001 35909-002 21517-003 19502-005 3592-004	DEBRA YORK DELADEAYE EARLEY DELORIS MAYLE DEURIS SHULL DEMITREOS ARMATAS DENISE AU DENISE JOHNSON DENISE MUCCI DENNIS SNYDER DENYCE TYSON DEREK ZERBE DEVON EOWARDS DIAMOND HALL DIANE BEYMER DIANE WALKER
6753-002 2541-002 22135-005 9604-001 41661-003 18008-006 11710-004 27824-003 25476-002 19465-001 35909-002 21517-003 19502-005 28581-006 3592-004 12389-001	DEBRA YORK DELADEAYE EARLEY DELORIS MAYLE DELORIS SHULL DEMITREOS ARMATAS DENISE AU DENISE JOHNSON DENISE JOHNSON DENISE MUCCI DENNIS SNYDER DENYCE TYSON DEREK ZERBE DEVON EDWARDS DIAMOND HALL DIANE BEYMER DIANE WALKER DIANE WALKER
6753-002 2541-002 22135-005 9604-001 41661-003 18008-006 11710-004 27824-003 25476-002 19465-001 35509-002 21517-003 19502-005 28581-006 3592-004 12389-001 25775-005	DEBRA YORK DELADEAYE EARLEY DELORIS MAYLE DELORIS SHULL DEMITREOS ARMATAS DENISE AU DENISE JOHNSON DENISE MUCCI DENISE MUCCI DENIS SNYDER DENYCE TYSON DERKE ZERBE DEVON EDWARDS DIAMOND HALL DIANE BEYMER DIANE WALKER DIANE WEISBURN DIALTON
6753-002 2541-002 22135-005 9604-001 41661-003 18008-006 11710-004 27824-003 25476-002 19465-001 35590-002 21517-003 19502-005 28581-006 3592-004 12389-001 25775-005 16482-007	DEBRA YORK DELADEAYE EARLEY DELORIS MAYLE DENIS SHULL DEMITREOS ARMATAS DENISE AU DENISE JOHNSON DENISE MUCCI DENNIS SNYDER DENYCE TYSON DEREY ZERBE DEVON EOWARDS DIAMOND HALL DIANE BEYMER DIANE WALKER DIANE WEISBURN DILLION DALTON DILMITREOS ARMATAS
6753-002 2541-002 22135-005 9604-001 41661-003 18008-006 11710-004 27824-003 25476-002 19465-001 35909-002 21517-003 19502-005 28581-006 3592-004 12389-001 25775-005 16482-007 38030-004	DEBRA YORK DELADEAYE EARLEY DELORIS MAYLE DELORIS SHULL DEMITREOS ARMATAS DENISE AU DENISE JOHNSON DENISE JOHNSON DENISE SNYDER DENYCE TYSON DEREK ZERBE DEVON EOWARDS DIAMOND HALL DIANE BEYMER DIANE WALKER DIANE WEISBURN DILLION DALTON DIMITREOS ARMATAS DIMITREOS ARMATAS
6753-002 2541-002 22135-005 9604-001 41661-003 18008-006 11710-004 27824-003 25476-002 19465-001 35909-002 21517-003 19502-005 28581-006 3592-004 12389-001 25775-005 16482-007 38030-004 34161-003	DEBRA YORK DELADEAYE EARLEY DELORIS MAYLE DELORIS SHULL DEMITREOS ARMATAS DENISE AU DENISE JOHNSON DENISE JOHNSON DENISE MUCCI DENNIS SNYDER DENYCE TYSON DEREK ZERBE DEVON EDWARDS DIAMOND HALL, DIANE BEYMER DIANE WALKER DIANE WEISBURN DILION DALTON DIMITREOS ARMATAS DIMITREOS ARMATAS
6753-002 2541-002 22135-005 9604-001 41661-003 18008-006 11710-004 27824-003 25476-002 19465-001 35909-002 21517-003 19502-005 28581-006 3592-004 12389-001 25775-005 16482-007 38030-004 34161-003 5632-002	DEBRA YORK DELADEAYE EARLEY DELORIS MAYLE DELORIS SHULL DEMITREOS ARMATAS DENISE AU DENISE JOHNSON DENISE JOHNSON DENISE MUCCI DENNIS SNYDER DENYCE TYSON DEREK ZERBE DEVON EDWARDS DIAMEMER DIANE WEISBURN DIANE WEISBURN DILLION DALTON DIMITREOS ARMATAS DIMITREOS ARMATAS DIMITREOS ARMATAS
6753-002 2541-002 22135-005 9604-001 41661-003 18008-006 11710-004 27824-003 25476-002 19465-001 35909-002 21517-003 19502-005 28581-006 3592-004 12389-001 25775-005 16482-007 38030-004 34161-003 5632-002 4444-006	DEBRA YORK DELADEAYE EARLEY DELORIS MAYLE DENISE MAYLE DENISE SHUIL DEMITREOS ARMATAS DENISE AU DENISE JOHNSON DENISE MUCCI DENNIS SNYDER DENYCE TYSON DEREK ZERBE DEVON EDWARDS DIAMOND HALL DIANE BEYMER DIANE WALKER DIANE WEISBURN DIANE WEISBURN DIANE WEISBURN DIANE MEISBURN DIMITREOS ARMATAS DIMITREOS ARMATAS DIMITREOS ARMATAS DIMITREOS ARMATAS DIMITREOS ARMATAS DIMITREOS ARMATAS DIMITREOS ARMATAS
6753-002 2541-002 22135-005 9604-001 41661-003 18008-006 11710-004 27824-003 25476-002 19465-001 35909-002 21517-003 19502-005 28581-006 3592-004 12389-001 25775-005 16482-007 38030-004 34161-003 5632-002 4444-006 17115-003	DEBRA YORK DELADEAYE EARLEY DELORIS MAYLE DEORIS SHULL DEMITREOS ARMATAS DENISE AU DENISE JOHNSON DENISE MUCCI DENNIS SNYDER DENYCE TYSON DERKE ZERBE DEVON EOWARDS DIAMOND HALL DIANE BEYMER DIANE WEISBURN DILLION DALTON DIMITREOS ARMATAS DIMITREOS ARMATAS DIMITREOS ARMATAS DIMITREOS ARMATAS DIMITREOS ARMATAS
6753-002 2541-002 22135-005 9604-001 41661-003 18008-006 11710-004 27824-003 25476-002 19465-001 35909-002 21517-003 19502-005 28581-006 3592-004 12389-001 25775-005 16482-007 38030-004 34161-003 5632-002 4444-006	DEBRA YORK DELADEAYE EARLEY DELORIS MAYLE DELORIS SHULL DEMITREOS ARMATAS DENISE AU DENISE JOHNSON DENISE JOHNSON DENISE NYDER DENYCE TYSON DEREK ZERBE DEVON EOWARDS DIAMOND HALL DIANE BEYMER DIANE WALKER DIANE WALKER DIANE WEISBURN DILION DALTON DIMITREOS ARMATAS DIMITREOS ARMATAS
6753-002 2541-002 22135-005 9604-001 41661-003 18008-006 11710-004 27824-003 25476-002 19465-001 35909-002 21517-003 19502-005 28581-006 3592-004 12389-001 25775-005 16482-007 38030-004 34161-003 5632-002 4444-006 17115-003 18176-002	DEBRA YORK DELADEAYE EARLEY DELORIS MAYLE DEORIS SHULL DEMITREOS ARMATAS DENISE AU DENISE JOHNSON DENISE MUCCI DENNIS SNYDER DENYCE TYSON DERKE ZERBE DEVON EOWARDS DIAMOND HALL DIANE BEYMER DIANE WEISBURN DILLION DALTON DIMITREOS ARMATAS DIMITREOS ARMATAS DIMITREOS ARMATAS DIMITREOS ARMATAS DIMITREOS ARMATAS
6753-002 2541-002 22135-005 9604-001 41661-003 18008-006 11710-004 27824-003 25476-002 19465-001 35909-002 21517-003 19502-005 28581-006 3592-004 12389-001 25775-005 16482-007 38030-004 34161-003 5632-002 4444-006 17115-003 18176-002 6947-001	DEBRA YORK DELADEAYE EARLEY DELORIS MAYLE DELORIS SHULL DEMITREOS ARMATAS DENISE AU DENISE JOHNSON DENISE JOHNSON DENISE SMUDCI DENNCE TYSON DEREK ZERBE DEVOR EDWARDS DIAMOND HALL, DIANE BEYMER DIANE WALKER DIANE WEISBURN DILION DALTON DIMITREOS ARMATAS DIMITREOS ARMATAS DOMINIC VINAS
6753-002 2541-002 22135-005 9604-001 41661-003 18008-006 11710-004 27824-003 25476-002 19465-001 35909-002 21517-003 19502-005 28581-006 25775-005 16482-007 38030-004 34161-003 5632-002 4444-006 17115-003 18176-002 6947-001 24847-001	DEBRA YORK DELADEAYE EARLEY DELORIS MAYLE DELORIS SHULL DEMITREOS ARMATAS DENISE AU DENISE JOHNSON DENISE JOHNSON DENISE MUCCI DENNIS SNYDER DENYCE TYSON DEREK ZERBE DEVON EDWARDS DIANE WEISBURN DIANE BEYMER DIANE WEISBURN DILLION DALTON DIMITREOS ARMATAS DIMITREOS ARMATAS
6753-002 2541-002 22135-005 9604-001 41661-003 18008-006 11710-004 27824-003 25476-002 19465-001 35909-002 21517-003 19502-005 28581-006 3592-004 12389-001 25775-005 16482-007 38030-004 34161-003 5632-002 4444-006 17115-003 18176-002 6947-001 22887-001	DEBRA YORK DELADEAYE EARLEY DELORIS MAYLE DENISE MAYLE DENISE SHUIL DEMITREOS ARMATAS DENISE AU DENISE JOHNSON DENISE MUCCI DENNIS NYDER DENYCE TYSON DEREK ZERBE DEVON EOWARDS DIAME MAYLER DIANE MAYLER DIANE WAYLER DIANE WEISBURN DILLION DALTON DIMITREOS ARMATAS DIMITREOS ARMATAS
6753-002 2541-002 22135-005 9604-001 41661-003 18008-006 11710-004 27824-003 25476-002 19465-001 35909-002 21517-003 19502-005 28581-006 3592-004 12389-001 25775-005 16482-007 38030-004 34161-003 5632-002 4444-006 17115-003 18176-002 6947-001 24847-001 24847-001 24847-001	DEBRA YORK DELADEAYE EARLEY DELORIS MAYLE DELORIS SHULL DEMITREOS ARMATAS DENISE AU DENISE JOHNSON DENISE JOHNSON DENISE MUCCI DENNIS SNYDER DENYCE TYSON DEREK ZERBE DEVON EOWARDS DIAMON HALL DIANE BEYMER DIANE WAIKER DIANE WAIKER DIANE WAIKER DIANE WEISBURN DILLION DALTON DIMITREOS ARMATAS DIMITREOS ARMATAS DOMANSITY LLC DOMINIC VINAS DOMINICA SANCHEZ DONALD BOYER DONALD JACKSON
6753-002 2541-002 22135-005 9604-001 41661-003 18008-006 11710-004 27824-003 25476-002 19465-001 35909-002 21517-003 19502-005 21517-003 19502-004 12389-001 25775-005 16482-007 36030-004 34161-003 5632-002 4444-006 17115-003 18176-002 6947-001 24847-001 52801-002	DEBRA YORK DELADEAYE EARLEY DELORIS MAYLE DELORIS SHULL DEMITREOS ARMATAS DENISE AU DENISE JOHNSON DENISE JOHNSON DENISE MUCCI DENNIS SNYDER DENYCE TYSON DEREK ZERBE DEVON EOWARDS DIAMOND HALL DIANE BEYMER DIANOND HALL DIANE BEYMER DIANE WALKER DIANE WALKER DIANE WEISBURN DILION DALTON DIMITREOS ARMATAS DIMITREOS ARMATAS DOMINICA SANCHEZ DOMALD BLAZER DONALD BAZER DONALD JACKSON DONNA MASALKO
6753-002 2541-002 22135-005 9604-001 41661-003 18008-006 11710-004 27824-003 25476-002 19465-001 35909-002 21517-003 19502-005 28581-006 3592-004 12389-001 25775-005 16482-007 3632-002 4444-006 17115-003 18176-002 6947-001 24847-001 52801-002 5435-003 36461-003 25274-003	DEBRA YORK DELADEAYE FARLEY DELORIS MAYLE DELORIS SHULL DEMITREOS ARMATAS DENISE JOHNSON DENISE JOHNSON DENISE JOHNSON DENISE SYDDER DENISE SYDDER DENISE SYDDER DENISE SYDDER DENISE SYDDER DENISE TYSON DEREK ZERBE DEVON FOWARDS DIANE WEISBURN DIANE BEYMER DIANE WALKER DIANE WEISBURN DILION DALTON DIMITREOS ARMATAS DIMITREOS ARMATAS DOMINIC VINAS DOMINIC VINAS DOMINICA SANCHEZ DONALD JACKSON DONNA MASALKO DONTE BELL DORA DUCK
6753-002 2541-002 22135-005 9604-001 41661-003 18008-006 11710-004 27824-003 25476-002 19465-001 35909-002 21517-003 19502-005 28581-006 3592-004 12389-001 25775-005 16482-007 38030-004 34161-003 26947-001 24847-001 24847-001 25274-003 2652-003 26524-003 25274-003 26242-003	DEBRA YORK DELADEAYE FARLEY DELORIS MAYLE DELORIS SHULL DEMITREOS ARMATAS DENISE AU DENISE JOHNSON DENISE JOHNSON DENISE MUCCI DENNIS SNYDER DENYCE TYSON DEREK ZERBE DEVON EDWARDS DIANE WEISBURN DIANE BEYMER DIANE WEISBURN DILLION DALTON DIMITREOS ARMATAS DIMITREOS ARMATAS
6753-002 2541-002 22135-005 9604-001 41661-003 18008-006 11710-004 27824-003 25476-002 19465-001 35909-002 21517-003 19502-005 28581-006 3592-004 12389-001 25775-005 16482-007 38030-004 34161-003 18176-002 6947-001 22801-002 5435-003 364610	DEBRA YORK DELADEAYE EARLEY DELORIS MAYLE DEURIS SHULL DEMITREOS ARMATAS DENISE AU DENISE JOHNSON DENISE MUCCI DENNIS SNYDER DENYCE TYSON DEREK ZERBE DEVON EOWARDS DIAMOND HALL DIANE BEYMER DIANE WALKER DIANE WALKER DIANE WALKER DIANE WEISBURN DILLION DALTON DIMITREOS ARMATAS DIMITREOS ARMATAS
6753-002 2541-002 22135-005 9604-001 41661-003 18008-006 11710-004 27824-003 25476-002 19465-001 35909-002 21517-003 19502-005 28581-006 3592-004 12389-001 2575-005 16482-007 38030-004 34161-003 2632-002 4444-006 17115-003 18176-002 6947-001 24847-001 24847-001 25435-003 36461-003 25274-003 24213-001 24848-001 54685-002	DEBRA YORK DELADEAYE EARLEY DELORIS MAYLE DELORIS SHULL DEMITREOS ARMATAS DENISE AU DENISE JOHNSON DENISE JOHNSON DENISE SNYDER DENYCE TYSON DEREK ZERBE DEVON EOWARDS DIAMOND HALL DIANE BEYMER DIANE WALKER DIANE WALKER DIANE WALKER DIANE WEISBURN DILION DALTON DIMITREOS ARMATAS DIMITREOS ARMATAS DOMINICA SANCHEZ DONALD BAZER DONALD BAZER DONALD JACKSON DONNA MASALKO DONTE BELL DORA DUCK DORINA BAXTER DOROTHA BAXTER DOROTHA BAXTER
6753-002 2541-002 22135-005 9604-001 41661-003 18008-006 11710-004 27824-003 25476-002 19465-001 35909-002 21517-003 19502-005 2632-004 12389-001 25775-005 16482-007 38030-004 34161-003 5632-002 4444-006 17115-003 18176-002 6947-001 24847-001 25435-003 36461-003 25274-003 24213-001 41844-001 54685-002 19685-001	DEBRA YORK DELADEAYE EARLEY DELORIS MAYLE DELORIS SHULL DEMITREOS ARMATAS DENISE AU DENISE JOHNSON DENISE JOHNSON DENISE SMUDCI DENNIS SNYDER DENYCE TYSON DEREK ZERBE DEVON EOWARDS DIAMOND HALL DIANE BEYMER DIANE WALKER DIANE WALKER DIANE WEISBURN DILION DALTON DIMITREOS ARMATAS DIMITREOS ARMATAS DOMINIC VINAS DOMINIC VINAS
6753-002 2541-002 22135-005 9604-001 41661-003 18008-006 11710-004 27824-003 25476-002 19465-001 35909-002 21517-003 19502-005 28581-006 3592-004 12389-001 25775-005 16482-007 38030-004 34161-003 5632-002 4444-006 17115-003 18176-002 6947-001 24847-001 24847-001 25435-003 36461-003 25274-003 24213-001 41844-001 54685-002 19685-001 27506-004	DEBRA YORK DELADEAYE FARLEY DELORIS MAYLE DELORIS SHULL DEMITREOS ARMATAS DENISE JUHNSON DENISE JUHNSON DENISE JUHNSON DENISE SHUCCI DENNIS SNYDER DENYCE TYSON DEREK ZERBE DEVON EDWARDS DIAMEWALKER DIANE WALKER DIANE WALKER DIMITREOS ARMATAS DIMITREOS ARMATAS DOMINIC VINAS DOMINIC VINAS
6753-002 2541-002 22135-005 9604-001 41661-003 18008-006 11710-004 27824-003 25476-002 19465-001 35909-002 21517-003 19502-005 28581-006 3592-004 12389-001 25775-005 16482-007 38030-004 34161-003 16482-007 38030-004 34161-003 18176-002 6947-001 24847-001 24847-001 24847-001 24847-001 24847-001 24847-001 24847-001 24213-001 41844-001 34685-002 19685-001 27506-004 29531-004	DEBRA YORK DELADEAYE EARLEY DELORIS MAYLE DELORIS SHULL DEMITREOS ARMATAS DENISE AU DENISE AU DENISE MULCI DENNIS SNYDER DENYCE TYSON DERKE ZERBE DEVON EOWARDS DIAMOND HALL DIANE BEYMER DIANE WEISBURN DIANE WEISBURN DILLION DALTON DIMITREOS ARMATAS DIMITREOS ARMATAS DOMINICA SANCHEZ DONALD BAZER DONALD BAZER

1129 AUBURN PL NW	CANTON OH 44703	301.98	95,37	119.55	0
1519 11TH ST SW	CANTON OH 44706	291.44	90.8	113,92	0
2316 DOVER AVE NE	CANTON OH 44714	286.67	57.28	75.09	0
816 OBY PL NW	CANTON OH 44703	84.66	15,42	21.51	0
1001 35TH ST NW	CANTON OH 44709	301.7	64.37	76.88	0
2933 DALEFORD AVE NE	CANTON OH 44705	95,16	35.23	35.05	e
				0 0	ő
169 ANNA AVE NW	CANTON OH 44708	189.57	91.27		
3911 MIDDLEBRANCH AVE NE	CANTON OH 44705	190.18	118.95	0	0
4800 BEVERLY AVE NE	CANTON OH 44714	67.77	17,76	22.74	0
2308 BOLLINGER AVE NE	CANTON OH 44705	161.9	35.61	46.76	0
1634 KOLP PL NW	CANTON OH 44709	532.03	187.24	208.32	0
1632 KOLP PL NW	CANTON OH 44709	98.18	18.5	25,14	0
1636 KOLP PL NW	CANTON OH 44709	81.8	12.64	17.42	0
318 GIRARD AVE SE-REAR	CANTON OH 44707	931.43	135	163.24	424.7
		139.31	31.17	39.1	0
1021 GREENFIELD AVE SW	CANTON OH 44706				
3231 4TH ST SE	CANTON OH 44707	37.19	35,49	0	0
3219 4TH ST SE	CANTON OH 44707	18.08	16.38	0	0
2207 MARTHA AVE NE	CANTON OH 44705	27,71	6.66	8.26	0
2933 19TH ST NW	CANTON OH 44708	101.27	94.01	0	0
1449 HENRY AVE SW	CANTON OH 44706	325.66	53.45	69.21	0
1310 HAWK PL SE	CANTON OH 44707	210.23	81,33	0	0
5111 13TH ST NE	E CANTON OH 44730	191.15	114.42	0	0
1623 25TH ST NE	CANTON OH 44714	296.1	38.42	50.23	0
					õ
1611 KOLP PL NW	CANTON OH 44709	26.2	15.72	10,48	
5155 14TH ST SW	CANTON OH 44710	0	103.84	0	0
2605 CLEARVIEW AVE NW	CANTON OH 44718	97.95	66.7	0	0
2930 KIRBY AVE NE	CANTON OH 44705	43.11	6.66	9,18	0
1633 25TH ST NE	CANTON OH 44714	86,22	13.32	18.36	0
1431 5TH ST NE	CANTON OH 44704	12.7	5.92	6.78	0
153 MILES AVE NW	CANTON OH 44708	7.4	7.08	0	0
4040 VINAL AVE NW	CANTON OH 44709	357.16	170.85	ō	ō
					o
322 ADELE AVE NW	CANTON OH 44708	431.19	420.99	0	
320 ADELE AVE NW	CANTON OH 44708	288.08	281.28	0	0
1427 SHORB AVE NW	CANTON OH 44703	97.57	18.65	25,1	0
4603 20TH ST NW	CANTON OH 44708	134.34	82.09	0	0
947 HIGH AVE NW	CANTON OH 44703	1547.3	622,86	723.76	0
2227 13TH ST NE	CANTON OH 44705	228.18	68.64	56.43	0
1021 ROSLYN AVE SW	CANTON OH 44710	401.64	67,49	81.4	0
511 GIRARD AVE SE	CANTON OH 44707	241.45	38.33	51,42	0
			63.48		0
806 12TH ST NE	CANTON OH 44704	367.04		72.92	
3715 EDGEFIELD AVE NW	CANTON OH 44709	43.11	6,66	9,18	0
1244 SHORB AVE NW	CANTON OH 44703	587.65	198.82	219.96	0
211 NEWTON AVE SW	CANTON OH 44707	150.54	29,16	29.28	0
808 LINWOOD AVE SW	CANTON OH 44710	128.69	34.85	36.74	0
3016 9TH ST SW	CANTON OH 44710	885.34	225.71	257.39	0
1037 CLINTON AVE SW	CANTON OH 44706	517.66	76.36	98,4	0
3219 ARBOR RD SW	CANTON OH 44710	171.68	98.78	18.36	0
2401 12TH ST SW	CANTON OH 44710	858.61	492,13	557.43	ő

2008 ENDROW AVE NE	CANTON OH 44705	43.11	6.66	9,18	0
147 GRANDVIEW AVE NW	CANTON OH 44708	104.79	34,17	33.79	0
3106 WOODRIDGE AVE NW	CANTON OH 44718	200.28	158,16	0	0
1316 24TH ST NE	CANTON OH 44714	379.52	37.75	51.17	0
2403 LAKEROAD BLVD NW	CANTON OH 44708	345.64	25.75	36	0
2230 UNIVERSITY AVE NW	CANTON OH 44709	81,43	30.98	17.18	0
2549 30TH ST NE	CANTON OH 44705	40.11	36.71	o	0
	CANTON OH 44704	364,91	110.66	130.66	0
1718 4TH ST NE					
517 33RD ST NW	CANTON OH 44709	67.77	17.76	22.74	0
2336 INDIANA WAY NE	CANTON OH 44705	331.72	75.35	90.89	0
1840 4TH ST NE	CANTON OH 44704	691.04	136,49	170.01	259.99
816 18TH ST NW	CANTON OH 44703	402.61	42.49	57.02	0
914 CONCORD AVE SW	CANTON OH 44710	79.22	19.36	24.71	0
4530 MARCELLUS ST NW	CANTON OH 44708	32.05	30,35	0	0
3825 REGENTVIEW AVE NE	CANTON OH 44705	320,4	89.74	0	0
1233 17TH ST NE	CANTON OH 44705	297.96	54,18	43,32	0
2915 38TH ST NW	CANTON OH 44718	176,72	135.2	0	ŏ
					ő
3732 CLEVELAND AVE NW	CANTON OH 44709	140.5	40.87	46.11	
336 TUSCARAWAS ST E	CANTON OH 44702	61.84	29.16	29.28	0
1449 HENRY AVE SW	CANTON OH 44706	417.36	79.2	93.55	0
118 29TH ST NE	CANTON OH 44714	222.47	85.74	46.03	0
712 21ST ST NE	CANTON OH 44714	138,81	22.97	31.75	0
4835 14TH ST SW	CANTON OH 44710	19.1	17.4	0	0
1607 33RD ST NE	CANTON OH 44714	146,82	83.07	0	0
4256 14TH ST NE	E CANTON OH 44730	2473.13	786.01	0	ō
		608.19	191.14	226.42	ő
2103 HENRY AVE SW	CANTON OH 44705				
3428 ENFIELD RD NW	CANTON OH 44708	146.16	108.25	0	0
2311 38TH ST NE	CANTON OH 44705	165.95	86.01	0	0
2610 AVALON AVE NE	CANTON OH 44705	253.02	77.28	97.04	0
1717 WEAVER ST SW	CANTON OH 44706	18.73	17.03	0	0
735 MEADOW LN SW	HARTVILLE OH 44632	1.91	1.91	0	0
1915 4TH ST NE	CANTON OH 44704	59.87	14.39	17.86	0
1116 MCKINLEY AVE NW	CANTON OH 44703	141.64	13.93	19,2	ů.
1432 RIDGEWAY PL NW	CANTON OH 44703	194,24	14.64	62.36	0
					0
4205 TANNYBROOKE LN NW APT A	CANTON OH 44718	21.01	19.31	0	
1401 WESTERN AVE SW	CANTON OH 44710	123.49	59.58	0	0

44615-004	DRAKE HARBERT
10857-003	DREW HUNT
8438-004	DRG HOLDINGS LTD
87-007	D-RUFF HOMES LLC
28518-005 19424-001	DSV SPV1 LLC DUANE WALKER
20497-002	DUSTAN HOGAN
32126-006	DUTERNA MERVIL
53313-001	D'VERON HARRIS
16121-003	DWYONE HILL
12419-003	DYLAN BOLTZ
16900-001	EARNESTINE WASHINGTON
6140-004	EASTERN STARK REALTY MANAGEMENT LTD
19709-004 42421-001	EDDIE HMEIDAN EDDIE HMEIDAN
5865-006	EDDIE HMEIDAN
31011-002	EOITH KEEFER
19710-001	EDNA COGAN
21453-005	EDWARD FLETCHER
24776-001	EDWARD MEHAFFIE
8206-001	EDWARD ROHR
6960-001 14209-004	EDWARD SABAKA EDWARD SCOTT
19685-002	ELDRIDGE SETTLES
27425-008	ELEIZER DIAZ CEDILLO
13973-004	ELI MONGOLD REAL ESTATE LLC
26820-004	ELI MONGOLD REAL ESTATE LLC
3499-005	ELIZABETH BURICK
17002-003	ELLIE BALL
5103-003	ELLIS MICHAEL HEALTHCARE SERVICES
10923-003 18322-003	ELSIE LYONS ELSY CASTILLO
26789-004	EMERALD ESTATE LLC
13344-002	EMILY RUSHCHAK
13990-001	EMMITT MARTIN
53871-002	EN CANTON LLC
30223-002	EPS DEVELOPMENT LLC
710026-002	EQUAL CARE SERVICES LLC
31710-007 18913-004	EQUITY HOLDINGS GROUP LTD EQUITY TRUST CO CUST FBO DAVID SAYLER IRA
37023-002	ERIC EFOBI
31516-002	ERIC JOHNSON
51742-002	ERIC POTTS
6951-002	ERICA YOUTSEY
6598-004	ERICK BRENA
22180-004	ERNEST TORNERO
32366-004 30548-001	ESSAWI TRUCKING INC ESTELLA FRAZIER
14877-003	EVILIN MUNOZ BRAN DE MORALES
3397-003	FADIME ESCHEIK
10272-006	FADWA ALBHAISI
31953-007	FAME CITY PROPERTIES LLC
30666-003	FARRAH YEAGER
35432-004	FELICIA DARST
22894-005	FINDINGS LTD FIX PADS HOLDINGS LLC
21170-006 30296-001	FOTINE RAFAILEDES
16235-003	FRANCINE STEVENS
18896-003	FRANCINE STEVENS
856-006	FRANK MOON
3174-002	FRANK SWOGGER SR
13810-006	FRANK WARREN JR
30720-003 16109-004	FRANKLIN PERRINE FRARACCIO PROPERTIES LLC
16109-004 33379-002	FRED BUSTO
35107-001	FRED OROTLEFF SR
30920-005	FREDERICK IHEJIRIKA
25254-002	FREDERICK JARKA
13605-001	FREDERICK REAVES
22210-003	FREIDA WALKER
33761-002	FSI REVOCABLE TRUST
38628-001 29286-005	G D C MEYERS INVESTMENT CO G I LIOLIOS LLC
7288-003	GABRIELLA CLAIR
35184-003	GARRETT FREEH
26201-001	GARY COLLINS
9187-00i	GARY MAYLE
54203-002	GARY POWELL
50606-001	GATEWAY CHERRY LLC
50759-001 45332-002	GATEWAY CHERRY LLC GAY CARL
45352-002 35611-002	GAY GRAY
28613-003	GENESIS BENEFIT 401K TRUST
30522-008	GENEVA DAVIS

1124 EASTON ST NE	CANTON OH 44721	187.66	94,82	0	0
350 BEDFORD AVE NW	CANTON OH 44708	452	42.41	56.84	0
1816 9TH ST SW	CANTON OH 44706	1647.3	798.78	841.4	0
916 3RD ST SW DUPLEX-18	CANTON OH 44707	458.72	162.7	61.83	0
1269 WOODLAND AVE NW	CANTON OH 44703	47.43	7.5	10.1	0
1814 3RD ST NE	CANTON OH 44704	824.65	280.55	328.12	0
2127 PENN PL NE	CANTON OH 44704	276.12	66.83	10	0
1320 9TH ST NW	CANTON OH 44703	224.65	46,01	63.41	0
6485 HORSESHOE AVE NE	CANTON OH 44721	343.36	138.71	0	0
1204 12TH ST NE	CANTON OH 44705	40.58	6.25	8.62	0
4511 MARCELLUS ST NW	CANTON OH 44708	169.68	73.68	0	0
1817 GIBBS AVE NE	CANTON OH 44705	294,33	32.1	43,98	0
1394 CRESCENT RD SW	CANTON OH 44710	340.27	46.55	62.12	0
207 CARROLLDALE AVE NE	CANTON OH 44704	772.16	758.56	0	0
1105 TUSCARAWAS ST W	CANTON OH 44703	207.88	48.53	66.11	0
201 15TH ST SE	CANTON OH 44707	148.01	38.27	40.07	0
1609 17TH ST NW	CANTON OH 44703	186.67	29,79	39.64	0
216 PARKER AVE NE	CANTON OH 44704	65.11	61.71	0	0
2907 KIRBY AVE NE	CANTON OH 44705	353,74	72.5	86.83	0
1513 31ST ST NE	CANTON OH 44714	44.1	42.4	0	0
2941 FARMINGTON CIR SW	CANTON OH 44706	119.59	61.06	0	0
4858 14TH ST SW	CANTON OH 44710	115.55	17.4	õ	õ
1935 5TH ST SE	CANTON OH 44710	333.7	86.68	85.09	0
	CANTON OH 44707	250.83	40.2	53.4	ů
1915 4TH ST NE	CANTON OH 44714	363.5	75,1	99.2	ő
306 16TH ST NE	CANTON OH 44714 CANTON OH 44707	105.33	17.49	23,06	ŏ
1811 3RD ST SE	CANTON OH 44707 CANTON OH 44703	105.53	9.09	12.05	ő
413 NEWTON AVE NW	+ • • • • • • • • • • • • •			31.06	ő
915 WERTZ AVE SW	CANTON OH 44710	228.15	22.95		ŏ
1221 SPANGLER RD NE	CANTON OH 44714	155.35	150.25	0	
1508 FREDERICK AVE SW	CANTON OH 44706	257.1	57.42	74.85	0
341 COLUMBUS AVE NW	CANTON OH 44708	40.58	6.25	8.62	0
1515 PARKHILL PL NE	CANTON OH 44705	268.32	23.22	32.05	0
909 4TH ST NW	CANTON OH 44703	111.22	28.32	28.36	0
4605 9TH ST NW	CANTON OH 44708	37,19	35.49	0	0
325 WARNER RD SE	CANTON OH 44707	153.99	29.64	30.43	0
4042 CLEVELAND AVE SW	CANTON OH 44707	470.31	466.91	0	0
1514 17TH ST NW	CANTON OH 44703	274.19	47.61	61	0
2600 25TH ST NE SAN-S	CANTON OH 44705	1868.32	0	0	1311.38
1110 HIGH AVE NW	CANTON OH 44703	176.5	25.87	35.51	0
1624 22ND ST NE	CANTON OH 44714	298.74	27.91	37.86	0
4652 WOODLAND AVE NW	CANTON OH 44709	213.16	104.13	129.64	0
1421 11TH ST NW	CANTON OH 44703	197.64	39.8	55.25	0
5135 OAKVALE ST SW	CANTON OH 44706	330.32	275.18	0	0
4811 14TH ST SW	CANTON OH 44710	117.75	59.58	0	0
1613 FREDERICK AVE SW	CANTON OH 44705	252.37	34.99	37.61	0
1921 ENDROW AVE NE	CANTON OH 44705	169.26	31.88	44.13	0
633 HIGH AVE NW	CANTON OH 44703	25	15	10	0
1439 HOMER AVE NW	CANTON OH 44703	85.46	85.46	0	0
1116 4TH ST NE	CANTON OH 44704	275.25	107.35	19.73	0
3307 9TH ST SW	CANTON OH 44710	193.35	52.64	50.66	0
201 PARK AVE NW	CANTON OH 44708	254.86	22.51	31.56	0
811 ESSIG CT NW	CANTON OH 44703	169.19	22.81	31.92	0
1255 WORLEY AVE NW	CANTON OH 44703	427.41	144.33	146.94	0
3510 WESTVIEW AVE NW	CANTON OH 44709	114.94	25,14	33.68	0
1933 WILLOWROW AVE NE	CANTON OH 44705	205,72	27.24	26.91	0
1518 OHIO AVE NE	CANTON OH 44705	165.54	59.16	49.28	0
1217 16TH ST NW	CANTON OH 44703	30.97	8.34	10.62	0
703 14TH ST NE	CANTON OH 44714	733.12	273.6	321.68	0
2106 SNYDER AVE NE	CANTON OH 44714	338.41	40.73	52.99	0
1607 9TH ST SW	CANTON OH 44706	241,29	45.49	61.35	0
2832 10TH ST SW	CANTON OH 44710	874.96	291.34	343.11	0
1832 14TH ST SE	CANTON OH 44707	44.76	6.89	9.73	0
1326 WORLEY AVE NW	CANTON OH 44703	222.08	46.34	51.96	0
914 12TH ST NE-16	CANTON OH 44704	144.7	30.68	43.65	0
2033 FRANKLIN PL NW	CANTON OH 44709	228.57	152.12	49.18	0
1111 47TH ST NW	CANTON OH 44709	43.11	6.66	9,18	0
1221 HOOVER PL NW	CANTON OH 44703	266.87	41.79	54.18	0
3824 ENNIS CIR NE	CANTON OH 44705	157.14	148.64	0	0
1235 3RD ST SE	CANTON OH 44707	306.79	47.11	63,32	0
2202 20TH ST NE	CANTON OH 44705	458.94	124.88	140.55	0
1908 34TH ST NW	CANTON OH 44709	264.17	43,95	59,39	0
1440 WHIPPLE AVE NW	CANTON OH 44708	229.43	98.69	0	Ċ
2407 CLEVELAND AVE NW	CANTON OH 44709	35.08	13,32	18,36	Ū.
1309 DELAWARE AVE SW	CANTON OH 44710	934.93	916.23	0	Ő
1214 35TH ST NW	CANTON OH 44709	43.11	6,66	9.18	ō
3713 35TH ST NE	CANTON OH 44705	83.77	0.00	45.41	õ
503 HAZLETT AVE NW	CANTON OH 44703	214.16	62.16	73.59	0
3506 CHAGRIN AVE SW	CANTON OH 44708	160.97	122.57	0	o
1122 CHARLES EDE BLVD SE	CANTON OH 44700	58,68	9.03	12.76	ő
1632 CHERRY AVE SE	CANTON OH 44707	30.3	43,93	57.63	ő
4627 15TH ST NW	CANTON OH 44707	251.5	274.08	0	ő
3221 MARKET AVE N	CANTON OH 44708 CANTON OH 44714	422.31	124,17	83.3	ő
	CANTON OH 44714 CANTON OH 44703	78.39	21.6	20.57	ő
1736 CLEVELAND AVE NW 1200 15TH ST NW	CANTON ON 44703 CANTON OH 44703	143.99	36.89	29.73	ő
1500 TOLL 91 MAA	CASH ON ON 44705	440.00	53.65		v

40003-002	GEORGE KARAGINNIDES	4726 15TH ST NW	CANTON OH 44708	90,77	83.97	0	0
14994-005	GEORGE NEWSOME	918 5TH ST NE	CANTON OH 44704	607.19	188,55	216.65	0
		2704 12TH ST NW	CANTON OH 44708	961.05	347.46	574.92	0
11929-002	GEORGE PIREU		CANTON OH 44708	146.6	82.87	0	ŏ
12401-001	GERALD DOUGAN JR	4630 MARCELLUS ST NW			36.46	47.3	ő
53028-002	GERALD MILLER	1114 5TH ST NW DUPLEX-B	CANTON OH 44703	324.23			ő
32325-004	GERALD MILLER	805 9TH ST NW	CANTON OH 44703	264.62	32.53	43.92	
27593-002	GET RIGHT LLC	1338 LOGAN AVE NW	CANTON OH 44703	341.92	76,16	91.74	0
35159-002	GINA CALCEI	1525 34TH ST NW	CANTON OH 44709	359.57	79.38	93.89	0
17582-004	GLADYS ECKARD	1429 12TH ST NE	CANTON OH 44705	424.7	53.24	70.61	0
24850-003	GLEN SCHNEIDERS	1507 33RD ST NE	CANTON OH 44714	269.48	254.18	0	0
38599-001	GLENDALE PLAZA INC	1210 30TH ST NW	CANTON OH 44709	163.77	33.24	45.88	0
				299.18	34.04	47.6	0
9277-002	GLENN MILLER	112 FAWCETT CT NW	CANTON OH 44708				õ
2752-003	GLOBAL RENTAL PROPERTY LLC	634 EXETER AVE SW	CANTON OH 44710	328,98	41.05	53,84	
23736-007	GLORIA JETER	2820 HARMONT AVE NE	CANTON OH 44705	438.06	160.38	184.04	0
38302-003	GRACE KIBISU	3619 WHIPPLE AVE NW	CANTON OH 44718	90.49	59.82	Ô	C
22750-005	GRACE PARTNERS OHIO LLC	2442 16TH ST NE	CANTON OH 44705	657.3	209.04	244.29	0
13995-001	GRACIE WILLIAMS	407 HARTFORD AVE SE	CANTON OH 44707	670.66	232.17	301.17	0
32364-004		707 HIGH AVE NW	CANTON OH 44703	208,98	74.12	93.43	0
	GRAMM PROPERTIES INVESTMENTS LLC		CANTON OH 44705	248.41	67.66	84.93	0
17889-005	GRAYSON HOLDINGS LLC	1617 BONNOT PL NE					
15410-003	GREEN VICTORY SQUARE LLC	1206 LIPPERT RD NE	CANTON OH 44705	6431.32	1791.48	2688.43	697.35
15407-003	GREEN VICTORY SQUARE LLC	1209 8TH ST NE	CANTON OH 44704	6103.16	271.87	383.06	3912.59
15408-003	GREEN VICTORY SQUARE LLC	1223 8TH ST NE	CANTON OH 44704	5956.84	1425.65	2005.31	1039.12
16720-003	GREENBOCKS LLC	805 17TH ST NE	CANTON OH 44714	283.59	41.18	53.46	0
24967-002	GREG LANCE	3420 ROOSEVELT AVE NE	CANTON OH 44705	225.71	156,88	0	Û
7190-001	GREGG GRABER	5006 TUSCARAWAS ST W	CANTON OH 44708	24.65	22.95	0	0
		3245 6TH ST SE		168.7	96.41	ő	C
14767-002	GREGORY ADAMS		CANTON OH 44707				0
10061-004	GREGORY GUEST	200 AULTMAN AVE NW	CANTON OH 44708	186.06	44.42	57.27	
29133-002	GREGORY SALMEN	2304 CENTER CT NW	CANTON OH 44709	141.44	20.9	28.46	0
20407-001	GREGORY WILLIAMS	2120 7TH ST NE	CANTON OH 44704	100	15.93	21.94	G
32826-001	GRETCHEN HOLLAND	2514 45TH ST NW	CANTON OH 44709	14.98	14.57	0	0
		2144 2ND ST NE	CANTON OH 44704	179.11	30,63	40.64	0
19818-011	GURUPAL SANDHU	1504 GARFIELD AVE SW	CANTON OH 44706	6.35	1.37	1,84	0
4939-003	GUSTAVIUS ELFVIN						ő
260-004	GWENDOLYN SINGLETERRY	1001 6TH ST SW	CANTON OH 44707	1251.74	259.82	306.36	
2601-002	HARBORVIEW CAPITAL HOLDINGS LLC	2515 GRIGSBY PL SW	CANTON OH 44710	127.46	33,36	42.68	0
5599-008	HARCO TRANSIT LLC	1913 CLEVELAND AVE SW	CANTON OH 44707	98.68	46.94	53.78	0
4710-002	HARLEN FINNEY	2408 NAVARRE RD SW	CANTON OH 44706	297.82	69.22	73.54	0
28390-003	HARRISHUTCHESON	1821 FRAZER AVE NW	CANTON OH 44709	371.6	67.55	69,96	0
		2920 HARRISBURG RD NE	CANTON OH 44705	124.31	119.21	0	0
22624-004	HARRISBURG RD DRIVE THRU INC				169.68	õ	0
7277-004	HARRY CHAPLIN	145 DELAWARE AVE SW	CANTON OH 44710	140.79			*
15629-003	HARRY CHAPLIN JR TRUSTEE	705 9TH ST NE	CANTON OH 44704	57.29	12.24	16.91	0
33029-003	HARRY CHAPLIN TRUSTEE	2512 42ND ST NW	CANTON OH 44709	148.82	113,95	0	0
38954-004	HARVIE TUCK	2125 CLARENDON AVE NW	CANTON OH 44708	141.84	181.59	0	0
31741-004	HASAN MUHEISEN	821 RICHARD PL NW-23	CANTON OH 44703	608.39	143,58	165.49	291.46
2606-001	HATTIE WEISS	930 CLARENDON AVE SW	CANTON OH 44710	25	15	10	0
			CANTON OH 44706	214.98	95.38	92.27	0
5472-003	HEADLANDS ASSET MANAGEMENT FUND III SERIES E LP	311 25TH ST SW					0
33213-007	HEATHER CONRAD	2015 39TH ST NW	CANTON OH 44709	125.3	86.4	0	+
13300-001	HEDDLESON FAMILY REVC TRUST	4919 2ND ST NW	CANTON OH 44708	38,2	34.8	0	0
9160-004	HELEN COFFY	406 HAZLETT AVE NW	CANTON OH 44708	620.84	150.78	168.43	293,13
12456-005	HELEN REED	4535 EMMA PL NW	CANTON OH 44708	78.53	71.73	0	0
15549-004	HENRY JACKSON	843 CORRELL AVE NE	CANTON OH 44704	356.92	113.8	118.69	0
		2011 ALLEN AVE SE UNIT-B10	CANTON OH 44707	79.9	53.68	49.52	0
48430-005	HENSIS LLC			348.37	67.52	78.86	0
10519-002	HERBERT MCKEE, ETAL	2921 8TH ST NW	CANTON OH 44708				
3981-007	HINTON CAPITAL INVESTMENTS LLC	937 ROSLYN AVE SW	CANTON OH 44710	99.16	15.83	21.12	0
42479-001	HOLLY SHERIDAN	3335 ALLENFORD DR SE	CANTON OH 44707	693.94	13.43	542.32	0
22092-004	HOME RUN INVESTMENT PROPERTIES LLC	1828 OHIO AVE NE	CANTON OH 44705	250.6	43,13	58.45	0
11127-002	HOWARD BARBER	2910 ROSEWOOD PL NW	CANTON OH 44708	338,09	53.56	72.25	0
12011-002	IMARI THOMPSON	408 BROAD AVE NW	CANTON OH 44708	380.43	57,15	75.37	0
		1370 LEE CT SW	CANTON OH 44706	357.42	32.33	43.81	0
4522-006	INFINITE LLC					0	0
8929-003	IPAD MOBILE SOLUTIONS LLC	1239 FAIRLANE AVE SW	CANTON OH 44710	48.36	46.66	88.04	0
2961-004	IPLAN GROUP AGENT FOR CUSTODIAN FBO 3301080 IRA	2710 BLAIR PL SW	CANTON OH 44710	391.48	74.18		-
11201-006	IPLAN GROUP FBO 3301080	823 HALTER CT NW	CANTON OH 44708	426.4	62.81	78.83	0
32383-007	IRD HOLDINGS LLC	934 7TH ST NW	CANTON OH 44703	413.93	97.48	114.46	0
52384-003	ISAIAH WYATT	5963 QUARRY LAKE DR SE	E CANTON OH 44730	93.17	29.6	36.3	0
22212-004	IVAN TROYER	2205 20TH ST NE	CANTON OH 44705	264.77	22.98	31.53	0
	J & K RENTAL MANAGEMENT LLC	118 FAWCETT CT NW	CANTON OH 44708	275,37	25.67	35,82	0
9275-002		2505 11TH ST NW	CANTON OH 44708	291.93	27,68	37	ō
11660-006	J 15 LLC						ő
22981-006	171LC	1716 GRACE AVE NE	CANTON OH 44705	375.93	41.79	54.18	
24710-004	J SALEH PROPERTIES LLC	2969 MAPLE AVE NE	CANTON OH 44714	131.54	65.63	0	0
5695-005	J Y RENTALS LTO	501 14TH ST SE	CANTON OH 44707	340.22	42.95	56.16	0
3662-006	J-12 LLC	1152 MARYLAND AVE SW	CANTON OH 44710	399,91	51.6	65.67	0
10612-003	J-7 LLC	2821 11TH ST NW	CANTON OH 44708	358.75	65,67	67	0
		2504 31ST ST NE	CANTON OH 44705	826.33	518.22	0	0
25485-005	1-9 LLC		CANTON OH 44705	329.05	121.49	151.46	0 0
11726-004	1-9 LLC	838 CLARENDON AVE NW					+
14869-005	JABARI HARRIS	1123 3RD ST NE	CANTON OH 44704	272.9	55.22	62,93	0
28085-001	JACK HAWK	217 16TH ST NW	CANTON OH 44703	24.66	6.47	8.28	Q
11890-004	JACOB DENNIS	1015 CLARENDON AVE NW	CANTON OH 44708	90.54	14.15	19.28	0
30697-004	JACQUELYN BRUCE	808 13TH ST NW	CANTON OH 44703	244,64	146.96	181.32	0
	JAKE MILLER	3844 35TH ST NE	CANTON OH 44705	16,5	2.54	3.51	0
25896-005			CANTON OH 44708	107.28	43.65	24,02	0
38108-003	JAMAR FLEMING	1449 VIOLA PKWY NW					0
46878-004	JAMES ABRAHAMSON	925 BRIARVIEW AVE NW	NORTH CANTON OH 44720	468.09	458.51	0	
10000 000	JAMES HOOD	2617 MAPLE AVE NE	CANTON OH 44714	86.22	13.32	18.36	0
18802-003							^
42829-003	JAMES BROOMFIELD JR	4330 LAKE HEIGHTS RD NW	CANTON OH 44708	108,56	71.13	0	0
42829-003	JAMES BROOMFIELD JR JAMES DIROCCO	4330 LAKE HEIGHTS RD NW 1305 33RD ST NE	CANTON OH 44708 CANTON OH 44714	108,56 172,74	71.13 82,86	0	0

•

33282-001	JAMES MATHIE
11387-005	JAMES MCCOY III
39494-001	JAMES NICKAS
49873-001 36401-003	JAMES REED ENTERPRISES LLC JAMES ROBINSON JR
4860-001	JAMES SHANNON
3496-001	JAMES SIMMONS
6540-003	JAMES SPENCE
6451-001	JAMIE REED
34580-004	JAMIE PORTER
20861-005 22990-006	JAMIE SIKON JANAIRUL WILLIAMS
25239-002	JANAROE WILLIAMS
46977-001	JANET LASATER TRUSTEE
43452-003	JANICE FRAVEL
743-003	JARVIS FENTRESS
43403-004	JASON BAXTER
12776-003 14268-001	JASON BREWER JASON MARCHAND ETAL
34767-002	JASON MORGAN
35165-001	JEANANNE ARCHER
13575-004	JEFF FILLIEZ
245-004	JEFF WAICAK
4863-001 27425-009	JEFFERY WALSER
22439-009	JEFFREY DIAZ CEDILLO JEFFREY ZEIGLER
53359-002	JEFFRIES BROS EXCAVATING & PAVING
29114-001	JEFFRY STUTZ
20420-003	JENE CRABLE MORRIS
4769-005	JENNIFER EVANS
13137-004	JENNIFER MISERENDINO JEREMY GREEN
6019-003 27047-004	JEREMY GUMP
32475-005	JEREMY PERRY
22466-003	JERMAINE ASBERRY
34596-003	JEROLD PETTY
29062-008	JERRY BROWN
16607-002 32048-001	JERRY GORDON ET AL JERRY MCCOURY
21295-003	JERRY MORRIS
50-003	JESSE DELGADO
33390-002	JESSICA STEVENS
11434-007	JESUS MARTINEZ GARCIA
9587-003 23388-002	JEWELANN ROUSH JILL SHIMEK
21461-004	JILLION GILLESPIE
881-001	JOAN ROUBANES
20883-002	JOANN GUARDADO
25413-001	JOANNE BABER
5242-004 13269-001	JOANNE DAVIS JOANNE VETTE
6753-003	JOHN JOHNSON II
48749-002	JOHN CABRERA
11198-002	JOHN CHIARELLI
298-003	JOHN CHIARELLI
5569-001 40260-002	JOHN FORADAS JOHN FORADAS
36525-001	JOHN FRANK
26793-004	JOHN HORAK
15952-004	JOHN KANAM
23964-001	JOHN KLINGAMAN
35575-003 32768-002	John Knight John Knight
13672-001	JOHN NIMEN
2139-009	JOHN ROBERTSON
3770-004	JOHN SCHLEIG
16021-002	JONATHAN MATHEWSON
44366-002	JONATHAN STOCK JONNIE SMITH-JACKSON
20299-003 32280-005	JORDAN HERMAN
43568-003	JORDAN SCHEN
19420-002	JOSALETA BUCH
13978-002	JOSE ALLEN
21989-008	JOSE DEMICHELIS AZEVES
23936-004 8205-002	JOSE LARA ROMERO JOSEPH RAMBAUD
3001-002	JOSEPH BOWER
26673-001	JOSEPH MANACK
35483-004	JOSEPH MINOR
37471-003	JOSEPH MOEGUN
12481-003 21962-001	JOSEPH WOODBURN JOSEPHINE SIMPSON
21962-001	JOSEPHINE SIMPSON
19069-004	JOSHUA DAUGHERTY

2229 38TH ST NW	CANTON OH 44709	163.13	168.65	85,65	0
600 ARLINGTON AVE NW	CANTON OH 44708	369.73	48.08	60.6	0
1711 CORRIB AVE NW	CANTON OH 44708	24.65	22,95	0	0
1807 ALLEN AVE SE 15	CANTON OH 44707	163.92	42.33	56.67	0
131 47TH ST NW	CANTON OH 44709	199.2	30.62	40.18	0
1615 17TH ST SW	CANTON OH 44706	5.07	0.79	1.08	0
3010 9TH ST SW	CANTON OH 44710	110.88	24.42	31.92	0
1818 SANDWITH AVE SW	CANTON OH 44706	256.27	31,88	42.43	0
1637 WERTZ AVE SW	CANTON OH 44706	45.85	8.34	11.8	0
1121 415T ST NW	CANTON OH 44709	674.27	222.53	242.45	0
2203 15TH ST NE	CANTON OH 44705	93.17	29.6	36.3	0
1658 GRACE AVE NE	CANTON OH 44705	941.19	274.46	332.58	0
3727 ROOT AVE NE	CANTON OH 44705	369.66	362,86	0	0
7115 MARKET AVE N	CANTON OH 44721	117,53	83.22	0	Q
1340 STARDUST AVE NW	CANTON OH 44708	101.56	102.15	0	0
1100 CLEVELAND AVE SW	CANTON OH 44707	131.61	23.68	29,52	0
5936 DRENTA CIR SW	NAVARRE OH 44662	217.35	208.85	0	0
5071 AURORA ST NW	CANTON OH 44708	36.16	32.76	0	0
309 TYLER AVE SE	CANTON OH 44707	128.05	37.13	47.26	0
1715 41ST ST NW	CANTON OH 44709	290.86	77.04	98.17	0
1606 35TH ST NW	CANTON OH 44709	231,48	35.27	47	0
1524 2ND ST SE	CANTON OH 44707	231.72	51.6	65.67	0
1119 6TH ST SW	CANTON OH 44707	441.4	78.53	87.34	0
1644 CLARK AVE SW	CANTON OH 44706	219.24	33.53	33.62	0
306 16TH ST NE	CANTON OH 44714	230.67	64.94	75.22	0
2112 23RD ST NE	CANTON OH 44705	52,76	8.65	11.2	0
1575 TRUMP AVE NE	E CANTON OH 44730	1768.16	305.64	377.28	0
1315 22ND ST NW	CANTON OH 44709	289.46	57.47	67.02	0
2030 7TH ST NE	CANTON OH 44704	276.1	30.14	38.81	0
1614 STARK AVE SW	CANTON OH 44706	100	36.08	47.38	0
222 MOHAWK AVE NW	CANTON OH 44708	245.4	134.86	0	0
3059 WINDSOR PL SW	CANTON OH 44710	348.37	67,52	78.86	0
926 6TH ST NW	CANTON OH 44703	122.32	20.33	26.05	0
1017 9TH ST NW	CANTON OH 44703	57.29	12.24	16.91	0
2109 24TH ST NE	CANTON OH 44705	334.45	34.51	47,18	0
3816 ARNOLD AVE NW	CANTON OH 44709	330.21	61.48	77.07	0
1345 21ST ST NW	CANTON OH 44709	507.97	184.94	207.45	0
1206 KISTLER PL NE	CANTON OH 44705	579,91	136.89	152,11	0
710 HIGH AVE NW	CANTON OH 44703	109.3	22.07	30.13	0
3031 FLETCHER AVE NE	CANTON OH 44705	399.79	118.93	140.44	0
1002 2ND ST SW	CANTON OH 44707	25	15	10	0
2128 38TH ST NW	CANTON OH 44709	167.33	81.73	103.39	0
2409 6TH ST NW	CANTON OH 44708	257.53	26.18	35.87	0
4122 2ND ST NW	CANTON OH 44708	43.11	6,66	9.18 9.73	0
2310 MORRIS AVE NE	CANTON OH 44705	44.76	6.89	50.73	0
2951 KIRBY AVE NE	CANTON OH 44705	191.96	45.9		0
609 PROSPECT AVE SW	CANTON OH 44705	265.42	22.83	31.45	0
2343 15TH ST NE	CANTON OH 44705	275.05 258.87	24.16 243.97	33.31 0	0
2826 BRUSH PL NE	CANTON OH 44705 CANTON OH 44706	258.87	118.76	143.43	397
1911 HAMMOND AVE SW	CANTON OH 44708	368.51	227,18	143.45	0
4910 3RD ST NW	CANTON OH 44708 CANTON OH 44710	98.49	15.74	20.97	ů
3219 ARBOR RD SW	CANTON OH 44720	315.16	366.24	20.97	0
5533 TRINITY AVE NE 809 HALTER CT NW	CANTON OH 44721 CANTON OH 44708	493.78	50.39	65.98	o
	CANTON OH 44708	383.78	48.03	61.47	0 0
1402 6TH ST SW 2734 CLEVELAND AVE SW	CANTON OH 44707	255.29	80.62	0	ŏ
	CANTON OH 44707 CANTON OH 44714	176.96	107.75	ő	ŏ
3032 MARTINDALE RD NE	CANTON OH 44708	90.49	59,82	ů ů	ŏ
3918 DARLINGTON RD NW 424 FULTON RD NW	CANTON OH 44703	127.81	60.79	81.02	ŏ
611 HARTUNG PL NE	CANTON OH 44703	720.59	131.23	165.25	ő
2635 DALEFORD AVE NE	CANTON OH 44704	75.33	10.61	14.02	ŏ
721 30TH ST NW	CANTON OH 44709	197.02	29.24	39.46	ő
4439 HARRISON AVE NW	CANTON OH 44709	186.03	249.53	0	ő
1600 4TH ST SE	CANTON OH 44707	60.08	28.32	28.36	0
2314 STRASSER PL SW	CANTON OH 44705	371.54	62.13	83,79	õ
1134 SHADYSIDE AVE SW	CANTON OH 44710	138,49	37.29	46.2	Ŭ
916 HIGHLAND RD NE	CANTON OH 44704	417.05	57.11	74.67	ů,
3803 LINCOLN ST E	CANTON OH 44707	128.37	52.64	0	0
2537 7TH ST NE	CANTON OH 44704	330.52	0	ŏ	330.52
720 SHORB AVE NW	CANTON OH 44703	44.76	6,89	9,73	0
5853 ROYAL HILL CIR NE	CANTON OH 44721	426.39	228.72	0	0
1830 3RD ST NE	CANTON OH 44704	420.23	56,95	73.52	ō
217 HARTFORD AVE SE	CANTON OH 44707	279,4	25.97	35.05	ů
2013 MIDWAY AVE NE	CANTON OH 44705	203.83	34.13	46.05	ō
2706 DALEFORD AVE NE	CANTON OH 44705	351.94	49.43	67.53	ŏ
2935 FARMINGTON CIR SW	CANTON OH 44706	75,96	74.26	0	ō
1216 HOMEWOOD AVE SW	CANTON OH 44710	308.46	65.02	79,02	ŏ
1026 3RD ST NW	CANTON OH 44703	255,31	73.81	85.01	o
739 34TH ST NW	CANTON OH 44709	767.95	253.33	331.51	ō
2923 15TH ST NW	CANTON OH 44708	152.54	58.38	31,92	0
4545 3RD ST NW	CANTON OH 44708	154.6	89.73	0	0
2224 MIDWAY AVE NE	CANTON OH 44705	27.71	6.66	8.26	0
2211 FLETCHER AVE NE	CANTON OH 44705	469,08	87.59	105.23	263.02
1408 MAPLE AVE NE	CANTON OH 44705	25	15	10	0

27289-002	JOSHUA KAMP
25760-003	JOSHUA SOMMERS
13377-002 23963-002	JOSHUA WHITE JR FREEDOM PROPERTIES LLC
3282-005	JS & RG LLC
6763-005	J-TEN LLC
33506-001	JUDITH HUDSON
37488-003	JUDITH JENSEN
4536-005 19540-004	JUELZ DAVID JULIA GRAY
6911-003	JULIE WINKHART
15472-002	JULIETTE BRADFORD
33234-002	JUMANA SALEH
33233-002 33232-002	JUMANA SALEH JUMANA SALEH
13113-003	JUSTIN MARCOALDI
26180-003	JUSTIN RIEMENSCHNEIDER
30967-004	K S YOAK ENTERPRISES LLC
1356-003 22434-007	KA'ANI PERRETTA
24669-004	KAITLYN DEBORD KAREN HASLAR
7650-001	KAREN MCFADDEN
20047-005	KARRIE HOOKEY
710034-001	KASEY GRIFFITH
52453-003 50378-005	KASNER FAMILY LIMITED PARTNERSHIP KATHERINE LOPEZ QUINTERO
12009-005	KATHERINE PIGOTT
22855-002	KATHLEEN MAYLE
485-002	KATIE CHANDLER
3571-006 1188-009	KAYLA RAUSCHENBACH KAYLA SHEETS
32487-004	KEENAN PHILLIPS
31379-002	KELLY THOMAS
18554-004	KEN WU PROPERTIES
16155-004	KENNETH BAILEY
21873-006 54200-002	KENNETH CHANDLER KENNETH HENDERSON SR
13008-003	KENNYN JACOBO ESCOBAR
1151-009	KENZ REALTY LLC
7549-005	KEVIN BILLER
20087-001 54787-001	KEVIN HIGH KEVIN MULLET
29352-002	KIATINA ANTHONY
41170-002	KIMBERLY DELERBI
40134-002	KIRIAKY COŁON
10264-006 53861-001	KODY SCHAFFNER KOLP DEVELOPMENT CORP
41457-003	KOLP MANAGEMENT CORP
18746-003	KONSTANTINA KOINOGLOU
16868-005	KRAMERICA PROPERTIES INC
5913-004 9780-005	KRISTI BURGE KRISTINA MANOS
6317-005	KRISTINE BECHER
12618-003	KRISTOPHER SAMS
22966-003	KUNTA KENYATTA
25114-002 27624-004	KURTIS MINER KVB PROPERTIES LLC
4448-010	KVB PROPERTIES LLC
21854-003	KVB PROPERTIES LLC
32672-005	KVB PROPERTIES LLC
26775-002 2451-002	L R KING TRUSTEE LABREESKA ROWLANDS
46973-001	LAGRACE MOLDOVAN
14865-007	LAKEYSHA SWAN
16062-006	LANCE JONES
22713-001 25469-004	LARRY BASKIN LARRY CARPENTER
2884-005	LARRY DAYTON
1436-001	LARRY HARDESTY
5743-005	LATASHA JONES
15830-002 16921-005	LATASHA MINCY LAURA JOVANOVIC
16921-005 29641-003	LAURA OPPEL
7959-004	LAUREN WINLAND
2344-002	LAURIE MILLER
2292-002	LAWRENCE HARRIS
38048-004 31512-001	LAYTH AND AYAH PROPERTIES LLC LEE SHAW
14470-003	LEON GOODWIN
31925-007	LEONA SHAFFER-KNIGHT
4902-001	LEROY SKELTON
22631-002 22633-001	LEROY VAUGHT LEROY VAUGHT
33284-002	LES DENNIS

202 13TH ST NE 2514 REGENTVIEW AVE NE					
	CANTON OH 44714	192,45	23,25	32.1	0
	CANTON OH 44705	143.67	65.03	0	0
4611 8TH ST NW	CANTON OH 44708	128.95	122,15	0	0
2639 DALEFORD AVE NE	CANTON OH 44705	353.82	60.81	63.95	0
611 MARYLAND AVE SW	CANTON OH 44710	13.08	2.49	3.23	0
1411 CRESCENT RD SW	CANTON OH 44710	433.25	38.73	50.59	0
4628 WESTWOOD DR NW	CANTON OH 44709	231.71	23.25	32.1	0
1439 BROAD AVE NW	CANTON OH 44708	59.39	36.71	19.28	0
1360 SCOVILLE AVE SW	CANTON OH 44706	495.01	94.97	111.06	280,48
2026 2ND ST NE	CANTON OH 44704	109,3	22.07	30.13	0
4822 13TH ST SW	CANTON OH 44710	142.14	58.38	0	0
1515 LIPPERT RD NE	CANTON OH 44705	433.7	114.53	111.06	0
3817 PAIGE AVE NW	CANTON OH 44709	31.93	29,42	0	Ó
3819 PAIGE AVE NW-21	CANTON OH 44709	21.01	19.31	Ó	0
3823 PAIGE AVE NW	CANTON OH 44709	20,28	18,64	Ó	Ó
4335 7TH ST NW	CANTON OH 44708	231.08	112.51	Ō	ō
2900 RICHMOND AVE NE	CANTON OH 44705	1003.2	0	423.06	355.02
1137 13TH ST NW	CANTON OH 44703	93.69	36,74	29,37	0
937 PARK AVE SW	CANTON OH 44706	718,31	166.95	183.22	351.14
2205 23RD ST NE	CANTON OH 44705	268.54	23,25	32.1	0
1650 SPANGLER RD NE	CANTON OH 44714	145.39	65.56	0	o
1423 WESTERN AVE SW	CANTON OH 44710	44.14	42.44	ů	ŏ
338 HENRIETTA AVE NE	CANTON OH 44704	711.48	252.15	280.46	õ
3720 LESH ST NE	CANTON OH 44705	376,19	0	200.40	279.21
4238 42ND ST NW	CANTON OF 44721	97.75	65.92	ů	0
1229 5TH ST NE	CANTON OH 44721	348.92	79.41	97.31	0
416 BROAD AVE NW	CANTON ON 44704	280.69	29,61	39.92	ő
2102 WILLOWROW AVE NE	CANTON OH 44705	521.52	64.5	86.06	0 0
			123.91	143.21	0
719 RAYNOLDS PL SW	CANTON OH 44707	326.66		9.54	0
1138 CONCORD AVE SW	CANTON OH 44710	44.18	6.81	9.54 57.19	0
1022 DUEBER AVE SW	CANTON OH 44706	418.12	44.05		
1030 TROY PL NW	CANTON OH 44703	42.45	6.56	9.04	0
1247 ARNOLD AVE NW	CANTON OH 44703	44.76	6.89	9.73	0
1410 WABASH CT NE DUPLEX	CANTON OH 44705	98,77	32.39	43.99	0
500 15TH ST NE	CANTON OH 44714	930.47	250.67	141,94	525.47
1730 ROOSEVELT AVE NE	CANTON OH 44705	446.92	115.56	126.33	0
3115 BOETTLER ST NE	CANTON OH 44721	254.23	120.35	0	0
608 VALLEYVIEW AVE NW	CANTON OH 44708	412.96	413.71	0	0
1101 GARFIELD AVE SW	CANTON OH 44706	93,99	21.53	30,16	0
1418 MANOR AVE SW	CANTON OH 44710	689.75	334.35	0	0
436 HENRIETTA AVE NE	CANTON OH 44704	347.76	67.42	78.73	0
9711 DOLPHIN ST SW	STRASBURG OH 44680	157.85	149.35	0	0
1503 25TH ST NW	CANTON OH 44709	43.11	6.66	9.18	0
2604 20TH ST SW	CANTON OH 44706	143.97	53,28	63.42	0
4522 FAIRHAVEN AVE NW	CANTON OH 44709	193.14	0	67.39	0
306 PARK AVE NW-08	CANTON OH 44708	190.46	37.95	48.2	0
4457 NAVARRE RD SW UNIT I	CANTON OH 44705	219.46	205.86	0	0
2714 NAVARRE RD SW	CANTON OH 44706	118.95	21.93	30.73	0
1603 WARRICK PL NE	CANTON OH 44714	397.9	104.52	131.15	0
1715 GI88S AVE NE	CANTON OH 44705	141.29	34.55	44.52	0
1859 KIMBALL RD SE	CANTON OH 44707	166.61	42.04	53.87	
	CANTON OH 44708			00.01	0
119 LINWOOD AVE NW	CANTON OF 44706	339.14	84.43	101.58	0
1605 VINE AVE SW	CANTON OH 44708 CANTON OH 44706	12,22	1.89		0 0
				101.58	0
1605 VINE AVE SW	CANTON OH 44706	12,22	1.89	101.58 2.6	0 0
1605 VINE AVE SW 147 WOODLAWN AVE NW	CANTON OH 44706 CANTON OH 44708	12.22 208.51	1.89 106.38	101.58 2.6 0	0
1605 VINE AVE SW 147 WOODLAWN AVE NW 1834 GRACE AVE NE	CANTON OH 44706 CANTON OH 44708 CANTON OH 44705	12,22 208.51 44,34	1.89 106.38 23.68	101.58 2.6 0 29.52	0 0 0
1605 VINE AVE SW 147 WOODLAWN AVE NW 1834 GRACE AVE NE 2407 30TH ST NE	CANTON OH 44706 CANTON OH 44708 CANTON OH 44705 CANTON OH 44705	12,22 208.51 44.34 82	1.89 106.38 23.68 80.16	101.58 2.6 0 29.52 0	0 0 0 0
1605 VINE AVE SW 147 WOODLAWN AVE NW 1834 GRACE AVE NE 2407 30TH ST NE 1230 WOODLAND AVE NW	CANTON OH 44706 CANTON OH 44708 CANTON OH 44705 CANTON OH 44705 CANTON OH 44703	12.22 208.51 44.34 82 451.48	1.89 106.38 23.68 80.16 296.03	101.58 2.6 0 29.52 0 56.95 75.54 52.94	0 0 0 0 0 0
1606 VINE AVE SW 147 WOODLAWN AVE NW 1834 GRACE AVE NE 2407 30TH ST NE 1230 WOODLAND AVE NW 1381 HENRY AVE SW	CANTON OH 44706 CANTON OH 44708 CANTON OH 44705 CANTON OH 44703 CANTON OH 44703 CANTON OH 44706	12,22 208.51 44,34 82 451,48 412.11	1.89 106.38 23.68 80.16 296.03 59.2	101.58 2.6 0 29.52 0 56.95 75.54 52.94 32.1	0 0 0 0 0
1606 VINE AVE SW 147 WOODLAWN AVE NW 1834 GRACE AVE NE 2407 30TH ST NE 1230 WOODLAND AVE NW 1381 HENRY AVE SW 1734 OHIO AVE NE	CANTON OH 44706 CANTON OH 44708 CANTON OH 44705 CANTON OH 44705 CANTON OH 44703 CANTON OH 44706 CANTON OH 44705	12,22 208.51 44,34 82 451,48 412.11 339,46	1.89 106.38 23.68 80.16 296.03 59.2 39.68	101.58 2.6 0 29.52 0 56.95 75.54 52.94	0 0 0 0 0 0
1606 VINE AVE SW 147 WOODLAWN AVE NW 1834 GRACE AVE NE 2407 30TH ST NE 1230 WOODLAND AVE NW 1381 HENRY AVE SW 1734 OHIO AVE NE 1230 FORD CT NW	CANTON OH 44706 CANTON OH 44708 CANTON OH 44705 CANTON OH 44705 CANTON OH 44706 CANTON OH 44706 CANTON OH 44705 CANTON OH 44708	12,22 208.51 44,34 82 451,48 412.11 339.46 205.88	1.89 106.38 23.68 80.16 296.03 59.2 39.68 23.25	101.58 2.6 0 29.52 0 56.95 75.54 52.94 32.1	0 0 0 0 0 0 0 0
1605 VINE AVE SW 147 WOODLAWN AVE NW 1834 GRACE AVE NE 2407 30TH ST NE 1230 WOODLAND AVE NW 1381 HENRY AVE SW 1734 OHIO AVE NE 1230 FORD CT NW 411 HIGH AVE NW	CANTON OH 44706 CANTON OH 44708 CANTON OH 44705 CANTON OH 44705 CANTON OH 44706 CANTON OH 44706 CANTON OH 44705 CANTON OH 44708 CANTON OH 44703	12,22 208.51 44,34 82 451,48 412.11 339.46 205.88 485.26	1.89 106.38 23.68 80.16 296.03 59.2 39.68 23.25 140.38	101.58 2.6 0 29.52 0 56.95 75.54 52.94 32.1 171.87	0 0 0 0 0 0 0 0 0
1605 VINE AVE SW 147 WOODLAWN AVE NW 1834 GRACE AVE NE 2407 30TH ST NE 1230 WOODLAND AVE NW 1381 HENRY AVE SW 1734 OHIO AVE NE 1230 FORD CT NW 411 HIGH AVE NW 1021 ARLINGTON AVE SW	CANTON OH 44706 CANTON OH 44708 CANTON OH 44705 CANTON OH 44705 CANTON OH 44703 CANTON OH 44706 CANTON OH 44705 CANTON OH 44708 CANTON OH 44703 CANTON OH 44703	12.22 208.51 44.34 82 451.48 412.11 339.46 205.88 485.26 288.81	1.89 106.38 23.68 80.16 296.03 59.2 39.68 23.25 140.38 23.14	101.58 2.6 0 29.52 0 56.95 75.54 52.94 32.1 171.87 31.87	
1606 VINE AVE SW 147 WOODLAWN AVE NW 1834 GRACE AVE NE 2407 30TH ST NE 1230 WOODLAND AVE NW 1381 HENRY AVE SW 1734 OHIO AVE NE 1230 FORD CT NW 411 HIGH AVE NW 1021 ARLINGTON AVE SW 1216 LAS OLAS BLVD NW	CANTON OH 44706 CANTON OH 44708 CANTON OH 44705 CANTON OH 44705 CANTON OH 44703 CANTON OH 44706 CANTON OH 44706 CANTON OH 44708 CANTON OH 44708 CANTON OH 44706 NORTH CANTON OH 44720	12.22 208.51 44.34 82 451.48 412.11 339.46 205.88 485.26 288.81 136.61	1.89 106.38 23.68 80.16 296.03 59.2 39.68 23.25 140.38 23.14 133.21	101.58 2.6 0 29.52 0 56.95 75.54 52.94 32.1 171.87 31.87 0	
1606 VINE AVE SW 147 WOODLAWN AVE NW 1834 GRACE AVE NE 2407 30TH ST NE 1230 WOODLAND AVE NW 1381 HENRY AVE SW 1734 OHIO AVE NE 1230 FORD CT NW 411 HIGH AVE NW 1021 ARLINGTON AVE SW 1216 LAS OLAS BLVD NW 1109 3RD ST NE	CANTON OH 44706 CANTON OH 44708 CANTON OH 44705 CANTON OH 44705 CANTON OH 44703 CANTON OH 44706 CANTON OH 44706 CANTON OH 44708 CANTON OH 44708 CANTON OH 44703 CANTON OH 44706 NORTH CANTON OH 44720 CANTON OH 44704	12.22 208.51 44.34 82 451.48 412.11 339.46 205.88 485.26 288.81 136.61 316.69	1.89 106.38 23.68 80.16 296.03 59.2 39.68 23.25 140.38 23.14 133.21 44.63	101.58 2.6 0 29.52 0 56.95 75.54 52.94 32.1 171.87 31.87 0 50.62	
1606 VINE AVE SW 147 WOODLAWN AVE NW 1834 GRACE AVE NE 2407 30TH ST NE 1230 WOODLAND AVE NW 1381 HENRY AVE SW 1734 OHIO AVE NE 1230 FORD CT NW 411 HIGH AVE NW 1021 ARLINGTON AVE SW 1216 LAS OLAS BLVD NW 1109 3RD ST NE 1134 PLAIN AVE NE	CANTON OH 44706 CANTON OH 44708 CANTON OH 44705 CANTON OH 44705 CANTON OH 44703 CANTON OH 44706 CANTON OH 44706 CANTON OH 44708 CANTON OH 44703 CANTON OH 44706 NORTH CANTON OH 44720 CANTON OH 44704	12,22 208.51 44.34 82 451.48 412.11 339.46 205.88 445.26 288.81 136.61 316.69 820.84	1.89 106.38 23.68 80.16 296.03 59.2 39.68 23.25 140.38 23.14 133.21 44.63 261.75	101.58 2.6 0 29.52 0 56.95 75.54 52.94 32.1 171.87 31.87 0 50.62 298.54	
1606 VINE AVE SW 147 WOODLAWN AVE NW 1834 GRACE AVE NE 2407 30TH ST NE 1230 WOODLAND AVE NW 1381 HENRY AVE SW 1734 OHIO AVE NE 1230 FORD CT NW 411 HIGH AVE NW 1021 ARLINGTON AVE SW 1216 LAS OLAS BLVO NW 1109 3RD ST NE 1134 PLAIN AVE NE 2111 21ST ST NE	CANTON OH 44706 CANTON OH 44708 CANTON OH 44705 CANTON OH 44705 CANTON OH 44705 CANTON OH 44706 CANTON OH 44706 CANTON OH 44708 CANTON OH 44703 CANTON OH 44706 NORTH CANTON OH 44704 CANTON OH 44704 CANTON OH 44704	12,22 208.51 44.34 82 451.48 412.11 339.46 205.88 485.26 288.81 136.61 316.69 820.84 98.6	1.89 106.38 23.68 80.16 296.03 59.2 39.68 23.25 140.38 23.14 133.21 44.63 261.75 28.99	101.58 2.6 0 29.52 0 56.95 75.54 52.94 32.1 171.87 31.87 31.87 0 50.62 298.54 28.27	
1606 VINE AVE SW 147 WOODLAWN AVE NW 1834 GRACE AVE NE 2407 30TH ST NE 1230 WOODLAND AVE NW 1381 HENRY AVE SW 1734 OHIO AVE NE 1230 FORD CT NW 411 HIGH AVE NW 1021 ARLINGTON AVE SW 1216 LAS OLAS BLVD NW 1109 3RD ST NE 1134 PLAIN AVE NE 2111 21ST ST NE 2635 30TH ST NE	CANTON OH 44706 CANTON OH 44708 CANTON OH 44705 CANTON OH 44705 CANTON OH 44703 CANTON OH 44706 CANTON OH 44705 CANTON OH 44708 CANTON OH 44708 CANTON OH 44705 CANTON OH 44704 CANTON OH 44705 CANTON OH 44705 CANTON OH 44705	12.22 208.51 44.34 82 451.48 412.11 333.46 205.88 485.26 288.81 136.61 316.69 820.84 98.6 203.18	1.89 106.38 23.68 80.16 296.03 59.2 39.68 23.25 140.38 23.14 133.21 44.63 261.75 28.99 131.14	101.58 2.6 0 29.52 56.95 75.54 32.1 171.87 31.87 0 50.62 298.54 28.27 0	
1606 VINE AVE SW 147 WOODLAWN AVE NW 1834 GRACE AVE NE 2407 30TH ST NE 1230 WOODLAND AVE NW 1381 HENRY AVE SW 1734 OHIO AVE NE 1230 FORD CT NW 411 HIGH AVE NW 1021 ARLINGTON AVE SW 1021 ALLINGTON AVE SW 1216 LAS OLAS BLVD NW 1109 3RD ST NE 1134 PLAIN AVE NE 2111 21ST ST NE 2635 30TH ST NE 1140 DARTMOUTH AVE SW	CANTON OH 44706 CANTON OH 44708 CANTON OH 44705 CANTON OH 44705 CANTON OH 44703 CANTON OH 44703 CANTON OH 44706 CANTON OH 44708 CANTON OH 44706 NORTH CANTON OH 44706 NORTH CANTON OH 44704 CANTON OH 44704 CANTON OH 44705 CANTON OH 44705 CANTON OH 44705 CANTON OH 44705	12.22 208.51 44.34 82 451.48 412.11 339.46 205.88 485.26 288.81 136.61 316.69 820.84 98.6 203.18 571.08	1.89 106.38 23.68 80.16 296.03 59.2 39.68 23.25 140.38 23.14 133.21 44.63 261.75 28.99 131.14 105.46	101.58 2.6 0 29.52 56.95 75.54 52.94 32.1 171.87 0 50.62 298.54 28.27 0 126.63	0 0 0 0 0 0 0 0 0 0 0 0 0 0 0 0 0 0 0
1606 VINE AVE SW 147 WOODLAWN AVE NW 1834 GRACE AVE NE 2407 30TH ST NE 1230 WOODLAND AVE NW 1381 HENRY AVE SW 1734 OHIO AVE NE 1230 FORD CT NW 411 HIGH AVE NW 1021 ARLINGTON AVE SW 1216 LAS OLAS BLVD NW 1109 3RD ST NE 1134 PLAIN AVE NE 2113 21S TS NE 2635 30TH ST NE 1140 DARTMOUTH AVE SW 1111 GREENFIELD AVE SW	CANTON OH 44706 CANTON OH 44708 CANTON OH 44705 CANTON OH 44705 CANTON OH 44703 CANTON OH 44706 CANTON OH 44706 CANTON OH 44708 CANTON OH 44708 CANTON OH 44703 CANTON OH 44704 CANTON OH 44704 CANTON OH 44704 CANTON OH 44705 CANTON OH 44705 CANTON OH 44710 CANTON OH 44710	12,22 208.51 44.34 82 451,48 412.11 339.46 205.88 485.26 288.81 136.61 316.69 820.84 98.6 203.18 571.08 161.19	1.89 106.38 23.68 80.16 296.03 59.2 39.68 23.25 140.38 23.14 133.21 44.63 261.75 28.99 131.14 105.46 38.73	101.58 2.6 0 29.52 0 56.95 75.54 52.94 32.1 171.87 0 50.62 298.54 28.54 28.54 28.54 28.54 28.54 28.54	0 0 0 0 0 0 0 0 0 0 0 0 0 0 0 0 0 0 0
1606 VINE AVE SW 147 WOODLAWN AVE NW 1834 GRACE AVE NE 2407 30TH ST NE 1230 WOODLAND AVE NW 1381 HENRY AVE SW 1734 OHIO AVE NE 1230 FORD CT NW 411 HIGH AVE NW 1021 ARLINGTON AVE SW 1216 LAS OLAS BLVD NW 1109 3RD ST NE 1134 PLAIN AVE NE 2111 21ST ST NE 2635 30TH ST NE 1140 DARTMOUTH AVE SW 1111 GREENFIELD AVE SW 414 WATSON PL SE	CANTON OH 44706 CANTON OH 44708 CANTON OH 44705 CANTON OH 44705 CANTON OH 44703 CANTON OH 44706 CANTON OH 44706 CANTON OH 44708 CANTON OH 44708 CANTON OH 44703 CANTON OH 44704 CANTON OH 44704 CANTON OH 44704 CANTON OH 44705 CANTON OH 44705 CANTON OH 44706 CANTON OH 44706 CANTON OH 44707	12,22 208.51 44.34 82 451.48 412.11 339.46 205.88 485.26 288.81 136.69 820.84 98.6 203.18 571.08 161.19 242.36	1.89 106.38 23.68 80.16 296.03 59.2 39.68 23.25 140.38 23.14 133.21 44.63 261.75 28.99 131.14 105.46 38.73 63.63	101.58 2.6 0 29.52 56.95 75.54 32.1 171.87 31.87 0 50.62 298.54 28.27 0 126.63 48.06 62.27	0 0 0 0 0 0 0 0 0 0 0 0 0 0 0 0 0 0 0
1606 VINE AVE SW 147 WOODLAWN AVE NW 1834 GRACE AVE NE 2407 30TH ST NE 1230 WOODLAND AVE NW 1381 HENRY AVE SW 1734 OHIO AVE NE 1230 FORD CT NW 411 HISH AVE NW 1021 ARLINGTON AVE SW 1216 LAS OLAS BLVD NW 1109 3RD ST NE 1134 PLAIN AVE NE 2111 21ST ST NE 2635 30TH ST NE 1140 DARTMOUTH AVE SW 1111 GREENFIELD AVE SW 414 WATSON PL SE 717 LAWRENCE RD NE	CANTON OH 44706 CANTON OH 44708 CANTON OH 44708 CANTON OH 44705 CANTON OH 44703 CANTON OH 44703 CANTON OH 44705 CANTON OH 44705 CANTON OH 44703 CANTON OH 44706 NORTH CANTON OH 44704 CANTON OH 44704 CANTON OH 44705 CANTON OH 44705 CANTON OH 44705 CANTON OH 44706 CANTON OH 44707 CANTON OH 44707	12.22 208.51 44.34 82 451.48 412.11 339.46 205.88 425.26 288.81 136.61 316.69 820.84 98.6 203.18 571.08 161.19 242.36 43.11	1.89 106.38 23.68 80.16 296.03 59.2 39.68 23.25 140.38 23.14 133.21 44.63 261.75 28.99 131.14 105.46 38.73 63.63 6.66	101.58 2.6 0 29.52 50 56.95 75.54 32.1 171.87 31.87 0 50.62 298.54 288.54 28.27 0 126.63 48.66 62.27 9.18	0 0 0 0 0 0 0 0 0 0 0 0 0 0 0 0 0 0 0
1606 VINE AVE SW 147 WOODLAWN AVE NW 1834 GRACE AVE NE 2407 30TH ST NE 1230 WOODLAND AVE NW 1381 HENRY AVE SW 1734 OHIO AVE NE 1230 FORD CT NW 411 HIGH AVE NW 1021 ARLINGTON AVE SW 1216 LAS OLAS BLVO NW 1109 3RD ST NE 1134 PLAIN AVE NE 2111 21ST ST NE 2635 30TH ST NE 1140 DARTMOUTH AVE SW 1111 GREENFIELD AVE SW 414 WATSON PL SE 717 LAWRENCE RD NE 719 SPANGLER RD NE	CANTON OH 44706 CANTON OH 44708 CANTON OH 44705 CANTON OH 44705 CANTON OH 44703 CANTON OH 44703 CANTON OH 44706 CANTON OH 44706 CANTON OH 44708 CANTON OH 44706 NORTH CANTON OH 44706 CANTON OH 44704 CANTON OH 44705 CANTON OH 44705 CANTON OH 44705 CANTON OH 44705 CANTON OH 44706 CANTON OH 44707 CANTON OH 44707 CANTON OH 44704 CANTON OH 44704	12,22 208.51 44.34 82 451,48 412.11 333.46 205.88 485.26 288.81 136.61 316.69 820.84 98.6 203.18 571.08 161.19 242.36 43.11 215.9	1.89 106.38 23.68 80.16 296.03 59.2 39.68 23.25 140.38 23.14 133.21 44.63 261.75 28.99 131.14 105.46 38.73 63.63 6.66 104.17	101.58 2.6 0 29.52 56.95 75.54 52.94 32.1 171.87 31.87 0 50.62 298.54 28.27 0 126.63 48.06 62.27 9.18 0	0 0 0 0 0 0 0 0 0 0 0 0 0 0 0 0 0 0 0
1606 VINE AVE SW 147 WOODLAWN AVE NW 1834 GRACE AVE NE 2407 30TH ST NE 1230 WOODLAND AVE NW 1381 HENRY AVE SW 1734 OHIO AVE NE 1230 FORD CT NW 411 HIGH AVE NW 1021 ARLINGTON AVE SW 1216 LAS OLAS BLVD NW 1109 3RD ST NE 1134 PLAIN AVE NE 2111 21ST ST NE 2635 30TH ST NE 1140 DARTMOUTH AVE SW 1111 GREENFIELD AVE SW 414 WATSON PL SE 717 LAWRENCE RD NE 2761 STOWELL AVE NW	CANTON OH 44706 CANTON OH 44708 CANTON OH 44705 CANTON OH 44705 CANTON OH 44703 CANTON OH 44703 CANTON OH 44706 CANTON OH 44706 CANTON OH 44706 NORTH CANTON OH 44706 CANTON OH 44704 CANTON OH 44704 CANTON OH 44705 CANTON OH 44705 CANTON OH 44705 CANTON OH 44706 CANTON OH 44707 CANTON OH 44707 CANTON OH 44704 CANTON OH 44704 CANTON OH 44704 CANTON OH 44704 CANTON OH 44704	12,22 208.51 44.34 82 451,48 412.11 339.46 205.88 485.26 288.81 136.61 316.69 820.84 98.6 203.18 571.08 161.19 242.36 43.11 215.9 15.87	1.89 106.38 23.68 80.16 296.03 59.2 39.68 23.25 140.38 23.14 133.21 44.63 261.75 28.99 131.14 105.46 38.73 63.63 6.66 104.17 3.28	101.58 2.6 0 29.52 50.95 75.54 52.94 32.1 171.87 0 50.62 298.54 28.27 0 126.63 48.06 62.27 9.18 48.06 62.27 9.18	0 0 0 0 0 0 0 0 0 0 0 0 0 0 0 0 0 0 0
1606 VINE AVE SW 147 WOODLAWN AVE NW 1834 GRACE AVE NE 2407 30TH ST NE 1230 WOODLAND AVE NW 1381 HENRY AVE SW 1734 OHIO AVE NE 1230 FORD CT NW 411 HIGH AVE NW 1021 ARLINGTON AVE SW 1216 LAS OLAS BLVD NW 1109 3RD ST NE 1134 PLAIN AVE NE 2111 21ST ST NE 2635 30TH ST NE 1140 DARTMOUTH AVE SW 1111 GREENFIELD AVE SW 414 WATSON PL SE 717 LAWRENCE RD NE 2761 STOWELL AVE NW 2020 HOLLAND AVE SW	CANTON OH 44706 CANTON OH 44708 CANTON OH 44705 CANTON OH 44705 CANTON OH 44703 CANTON OH 44703 CANTON OH 44706 CANTON OH 44708 CANTON OH 44708 CANTON OH 44708 CANTON OH 44704 CANTON OH 44704 CANTON OH 44704 CANTON OH 44705 CANTON OH 44705 CANTON OH 44706 CANTON OH 44707 CANTON OH 44704 CANTON OH 44704 CANTON OH 44704 CANTON OH 44704 CANTON OH 44709 CANTON OH 44709 CANTON OH 44709	12,22 208.51 44.34 82 451.48 412.11 339.46 205.88 485.26 288.81 136.61 316.69 820.84 98.6 203.18 571.08 161.19 242.36 43.11 215.9 15.87 43.11	1.89 106.38 23.68 80.16 296.03 59.2 39.68 23.25 140.38 23.14 133.21 44.63 261.75 28.99 131.14 105.46 38.73 63.63 6.66 104.17 3.28 6.66	101.58 2.6 0 29.52 0 56.95 75.54 32.1 171.87 31.87 0 0 50.62 298.54 28.27 0 126.63 48.06 62.27 9.18 0 3.67 9.18	0 0 0 0 0 0 0 0 0 0 0 0 0 0 0 0 0 0 0
1606 VINE AVE SW 147 WOODLAWN AVE NW 1834 GRACE AVE NE 2407 30TH ST NE 1230 WOODLAND AVE NW 1381 HENRY AVE SW 1734 OHIO AVE NE 1230 FORD CT NW 411 HIGH AVE NW 1021 ARLINGTON AVE SW 1216 LAS OLAS BLVD NW 1109 3RD ST NE 1134 PLAIN AVE NE 2111 21ST ST NE 2635 30TH ST NE 1140 DARTMOUTH AVE SW 1111 GREENFIELD AVE SW 414 WATSON PL SE 717 LAWRENCE RD NE 719 SPANGLER RD NE 2761 STOWELL AVE SW 2000 HOLLAND AVE SW 2405 ANDERSON PL SW	CANTON OH 44706 CANTON OH 44708 CANTON OH 44705 CANTON OH 44705 CANTON OH 44705 CANTON OH 44706 CANTON OH 44706 CANTON OH 44708 CANTON OH 44708 CANTON OH 44703 CANTON OH 44704 CANTON OH 44704 CANTON OH 44704 CANTON OH 44705 CANTON OH 44705 CANTON OH 44705 CANTON OH 44706 CANTON OH 44707 CANTON OH 44707 CANTON OH 44709 CANTON OH 44709 CANTON OH 44709 CANTON OH 44706 CANTON OH 44706 CANTON OH 44706 CANTON OH 44706 CANTON OH 44706	12.22 208.51 44.34 82 451.48 412.11 339.46 205.88 445.26 288.81 136.61 316.69 820.84 98.6 203.18 571.08 161.19 242.36 43.11 215.9 15.87 43.11 86.22	1.89 106.38 23.68 80.16 296.03 59.2 39.68 23.25 140.38 23.14 133.21 44.63 261.75 28.99 131.14 105.46 38.73 63.63 6.66 104.17 3.28 6.66 104.27	101.58 2.6 0 29.52 5 5.95 75.54 52.94 32.1 171.87 31.87 0 298.54 28.27 0 126.63 48.06 62.27 9.18 0 3.67 9.18 18.36	0 0 0 0 0 0 0 0 0 0 0 0 0 0 0 0 0 0 0
1606 VINE AVE SW 147 WOODLAWN AVE NW 1834 GRACE AVE NE 2407 30TH ST NE 1230 WOODLAND AVE NW 1381 HENRY AVE SW 1734 OHIO AVE NE 1230 FORD CT NW 411 HIGH AVE NW 1021 ARLINGTON AVE SW 1216 LAS OLAS BLVD NW 109 3RD ST NE 1134 PLAIN AVE NE 2111 21ST ST NE 2635 30TH ST NE 1140 DARTMOUTH AVE SW 1111 GREENFIELD AVE SW 1111 GREENFIELD AVE SW 1111 GREENFIELD AVE SW 2117 LAWRENCE RD NE 719 SPANGLER RD NE 2761 STOWELL AVE NW 2020 HOLLAND AVE SW 2405 ANDERSON PL SW 1032 SMITH AVE SW	CANTON OH 44706 CANTON OH 44708 CANTON OH 44705 CANTON OH 44705 CANTON OH 44703 CANTON OH 44703 CANTON OH 44705 CANTON OH 44705 CANTON OH 44708 CANTON OH 44703 CANTON OH 44704 CANTON OH 44704 CANTON OH 44705 CANTON OH 44705 CANTON OH 44705 CANTON OH 44705 CANTON OH 44707 CANTON OH 44707 CANTON OH 44707 CANTON OH 44707 CANTON OH 44707 CANTON OH 44707 CANTON OH 44709 CANTON OH 44710 CANTON OH 44710 CANTON OH 44710 CANTON OH 44710	12.22 208.51 44.34 82 451.48 412.11 333.46 205.88 485.26 288.81 136.61 316.69 820.84 98.6 203.18 571.08 161.19 242.36 43.11 215.9 15.87 43.11 86.22 417.84	1.89 106.38 23.68 80.16 296.03 59.2 39.68 23.25 140.38 23.14 133.21 44.63 261.75 28.99 131.14 105.46 38.73 63.63 6.66 104.17 3.28 6.66 103.32 102.68	101.58 2.6 0 29.52 5 5.95 75.54 52.94 32.1 171.87 31.87 0 50.62 298.54 28.27 0 126.63 48.06 62.27 9.18 0 3.67 9.18 18.36 128.25	0 0 0 0 0 0 0 0 0 0 0 0 0 0 0 0 0 0 0
1606 VINE AVE SW 147 WOODLAWN AVE NW 1834 GRACE AVE NE 2407 30TH ST NE 1230 WOODLAND AVE NW 1381 HENRY AVE SW 1734 OHIO AVE NE 1230 FORD CT NW 411 HIGH AVE NW 1021 ARLINGTON AVE SW 1216 LAS OLAS BLVD NW 1109 3RD ST NE 1134 PLAIN AVE NE 2111 21ST ST NE 2635 30TH ST NE 1140 DARTMOUTH AVE SW 1111 GREENFIELD AVE SW 414 WATSON PL SE 717 LAWRENCE RD NE 719 SPANGLER RD NE 2761 STOWELL AVE NW 2020 HOLLAND AVE SW 2405 ANDERSON PL SW 2012 ARBORETUM CIR NW-14	CANTON OH 44706 CANTON OH 44708 CANTON OH 44705 CANTON OH 44705 CANTON OH 44703 CANTON OH 44703 CANTON OH 44706 CANTON OH 44706 CANTON OH 44706 CANTON OH 44706 CANTON OH 44704 CANTON OH 44705 CANTON OH 44705 CANTON OH 44705 CANTON OH 44705 CANTON OH 44706 CANTON OH 44706 CANTON OH 44704 CANTON OH 44704 CANTON OH 44704 CANTON OH 44705 CANTON OH 44704 CANTON OH 44704 CANTON OH 44704 CANTON OH 44706 CANTON OH 44706 CANTON OH 44706 CANTON OH 44706 CANTON OH 44706	12.22 208.51 44.34 82 451,48 412.11 333.46 205.88 485.26 288.81 136.61 316.69 820.84 98.6 203.18 571.08 161.19 242.36 43.11 215.9 15.87 43.11 86.22 417.84 211	1.89 106.38 23.68 80.16 296.03 59.2 39.68 23.25 140.38 23.14 133.21 44.63 261.75 28.99 131.14 105.46 38.73 6.66 104.17 3.28 6.66 13.32 102.68 131.2	101.58 2.6 0 29.52 0 56.95 75.54 52.94 32.11 171.87 0 50.62 298.54 28.27 0 126.63 48.06 62.27 9.18 0 3.67 9.18 18.36 128.25 0	0 0 0 0 0 0 0 0 0 0 0 0 0 0 0 0 0 0 0
1606 VINE AVE SW 147 WOODLAWN AVE NW 1834 GRACE AVE NE 2407 30TH ST NE 1230 WOODLAND AVE NW 1381 HENRY AVE SW 1734 OHIO AVE NE 1230 FORD CT NW 411 HIGH AVE NW 1021 ARLINGTON AVE SW 1216 LAS OLAS BLVD NW 1109 3RD ST NE 1134 PLAIN AVE NE 2111 21ST ST NE 2635 30TH ST NE 1140 DARTMOUTH AVE SW 1111 GREENFIELD AVE SW 1111 GREENFIELD AVE SW 1111 GREENFIELD AVE SW 2111 AWRENCE RD NE 2761 STOWELL AVE NW 2020 HOLLAND AVE SW 2405 ANDERSON PL SW 1032 SMITH AVE SW 2912 ARBORETUM CIR NW-14 1520 11TH ST NW	CANTON OH 44706 CANTON OH 44708 CANTON OH 44705 CANTON OH 44705 CANTON OH 44703 CANTON OH 44703 CANTON OH 44706 CANTON OH 44706 CANTON OH 44706 CANTON OH 44706 CANTON OH 44704 CANTON OH 44704 CANTON OH 44705 CANTON OH 44705 CANTON OH 44705 CANTON OH 44705 CANTON OH 44706 CANTON OH 44707 CANTON OH 44707 CANTON OH 44709 CANTON OH 44710 CANTON OH 44718 CANTON OH 44718	12,22 208.51 44.34 82 451,48 412.11 333.46 205.88 485.26 288.81 136.61 316.69 820.84 98.6 203.18 571.08 161.19 242.36 43.11 215.9 15.87 43.11 86.22 417.84 211 155.3	1.89 106.38 23.68 80.16 296.03 59.2 39.68 23.25 140.38 23.14 133.21 44.63 261.75 28.99 131.14 105.46 38.73 63.63 6.66 104.17 3.28 6.66 13.32 102.68 131.2 32.54	101.58 2.6 0 29.52 56.95 75.54 52.94 32.1 171.87 0 50.62 298.54 28.54 28.54 0 126.63 48.06 62.27 9.18 18.65 0 3.67 9.18 18.825 0 43.25	0 0 0 0 0 0 0 0 0 0 0 0 0 0 0 0 0 0 0
1606 VINE AVE SW 147 WOODLAWN AVE NW 1834 GRACE AVE NE 2407 30TH ST NE 1230 WOODLAND AVE NW 1381 HENRY AVE SW 1734 OHIO AVE NE 1230 FORD CT NW 411 HIGH AVE NW 1021 ARLINGTON AVE SW 1216 LAS OLAS BLVD NW 1109 3RD ST NE 1134 PLAIN AVE NE 2111 21ST ST NE 2635 30TH ST NE 1140 DARTMOUTH AVE SW 1111 GREENFIELD AVE SW 414 WATSON PL SE 717 LAWRENCE RD NE 2761 STOWELL AVE NW 2020 HOLLAND AVE SW 2405 ANDERSON PL SW 2405 ANDERSON PL SW 2405 ANDERSON PL SW 2405 ANDERSON PL SW 2912 ARBORETUM CIR NW-14 1520 11TH ST NW 2121 3RD ST SE	CANTON OH 44706 CANTON OH 44708 CANTON OH 44705 CANTON OH 44705 CANTON OH 44703 CANTON OH 44703 CANTON OH 44706 CANTON OH 44706 CANTON OH 44708 CANTON OH 44703 CANTON OH 44703 CANTON OH 44704 CANTON OH 44704 CANTON OH 44705 CANTON OH 44705 CANTON OH 44705 CANTON OH 44706 CANTON OH 44707 CANTON OH 44709 CANTON OH 44709 CANTON OH 44706 CANTON OH 44706 CANTON OH 44706 CANTON OH 44706 CANTON OH 44706 CANTON OH 44706 CANTON OH 44707 CANTON OH 44706 CANTON OH 44706 CANTON OH 44707	12,22 208.51 44.34 82 451,48 412.11 339.46 205.88 485.26 288.81 136.61 316.69 820.84 98.6 203.18 571.08 161.19 242.36 43.11 215.9 15.87 43.11 86.22 417.84 211 155.3 141.5	1.89 106.38 23.68 80.16 296.03 59.2 39.68 23.25 140.38 23.14 133.21 44.63 261.75 28.99 131.14 105.46 38.73 63.63 6.66 103.73 6.66 13.32 102.68 131.2 32.54 41.05	101.58 2.6 0 29.52 0 56.95 75.54 32.1 171.87 31.87 0 298.54 28.27 0 126.63 48.06 62.27 9.18 0 3.67 9.18 18.36 128.25 0 43.25 0 43.25 52.92	0 0 0 0 0 0 0 0 0 0 0 0 0 0 0 0 0 0 0
1606 VINE AVE SW 147 WOODLAWN AVE NW 1834 GRACE AVE NE 2407 30TH ST NE 1230 WOODLAND AVE NW 1381 HENRY AVE SW 1734 OHIO AVE NE 1230 FORD CT NW 411 HISH AVE NW 1021 ARLINGTON AVE SW 1216 LAS OLAS BLVD NW 1109 3RD ST NE 1134 PLAIN AVE NE 2111 21ST ST NE 2635 30TH ST NE 1140 DARTMOUTH AVE SW 1111 GREENFIELD AVE SW 1111 GREENFIELD AVE SW 1111 GREENFIELD AVE SW 1111 GREENFIELD AVE SW 2139 SPANGLER RD NE 2717 LAWRENCE RD NE 2716 STOWELL AVE SW 2020 HOLLAND AVE SW 2030 ANDERSON PL SW 1032 SMITH AVE SW 2031 SMITH AVE SW 2032 SMITH AVE SW 2032 OLLAND AVE SW 2032 SMITH AVE SW 2032 SMITH AVE SW 2031 ST SE 915 TROY PL NW	CANTON OH 44706 CANTON OH 44708 CANTON OH 44705 CANTON OH 44705 CANTON OH 44703 CANTON OH 44703 CANTON OH 44703 CANTON OH 44705 CANTON OH 44703 CANTON OH 44703 CANTON OH 44704 CANTON OH 44704 CANTON OH 44705 CANTON OH 44705 CANTON OH 44705 CANTON OH 44705 CANTON OH 44705 CANTON OH 44707 CANTON OH 44707 CANTON OH 44707 CANTON OH 44707 CANTON OH 44706 CANTON OH 44710 CANTON OH 44703	12.22 208.51 44.34 82 451.48 412.11 339.46 205.88 485.26 288.81 136.61 316.69 820.84 98.6 203.18 571.08 161.19 242.36 43.11 215.9 15.87 43.11 86.22 417.84 211 155.3 141.5	1.89 106.38 23.68 80.16 296.03 59.2 39.68 23.25 140.38 23.14 133.21 44.63 261.75 28.99 131.14 105.46 38.73 63.63 6.66 104.17 3.28 6.66 104.17 3.28 6.66 104.27 3.254 41.06 275.7	101.58 2.6 0 29.52 56.95 75.54 32.1 171.87 31.87 0 50.62 298.54 28.54 28.27 0 126.63 48.06 62.27 9.18 18.36 128.25 0 43.25 0 43.25 0 43.25 0 43.25 0 43.25 0 43.25 0 43.25 0 43.25 0 43.25 0 43.25 0 43.25 0 43.25 0 43.25 0 43.25 0 43.25 0 43.25 0 43.25 0 43.27 0 128.54 129.55 129.55	0 0 0 0 0 0 0 0 0 0 0 0 0 0 0 0 0 0 0
1606 VINE AVE SW 147 WOODLAWN AVE NW 1834 GRACE AVE NE 2407 30TH ST NE 1230 WOODLAND AVE NW 1381 HENRY AVE SW 1734 OHIO AVE NE 1230 FORD CT NW 411 HIGH AVE NW 1021 ARLINGTON AVE SW 1216 LAS OLAS BLVO NW 1109 3RD ST NE 1134 PLAIN AVE NE 2111 21ST ST NE 2635 30TH ST NE 1140 DARTMOUTH AVE SW 1111 GREENFIELD AVE SW 414 WATSON PL SE 719 SPANGLER RD NE 719 SPANGLER RD NE 2761 STOWELL AVE NW 2020 HOLLAND AVE SW 2010 HOLLAND AVE SW 2012 ARBORETUM CIR NW-14 1520 11TH ST NW 2121 3RD ST SE 915 TROY PL NW 1601 CLARK AVE SW	CANTON OH 44706 CANTON OH 44708 CANTON OH 44705 CANTON OH 44705 CANTON OH 44703 CANTON OH 44703 CANTON OH 44706 CANTON OH 44706 CANTON OH 44708 CANTON OH 44706 CANTON OH 44706 CANTON OH 44704 CANTON OH 44705 CANTON OH 44705 CANTON OH 44705 CANTON OH 44705 CANTON OH 44705 CANTON OH 44706 CANTON OH 44706 CANTON OH 44706 CANTON OH 44710 CANTON OH 44703 CANTON OH 44703 CANTON OH 44703 CANTON OH 44703 CANTON OH 44703 CANTON OH 44703	12.22 208.51 44.34 82 451.48 412.11 333.46 205.88 485.26 288.81 136.61 316.69 820.84 98.6 203.18 571.08 161.19 242.36 43.11 215.9 15.87 43.11 86.22 417.84 211 155.3 141.5 761.91 343.07	1.89 106.38 23.68 80.16 296.03 59.2 39.68 23.25 140.38 23.14 133.21 44.63 261.75 28.99 131.14 105.46 38.73 63.63 6.66 104.17 3.28 6.66 103.32 102.68 133.2 102.68 131.2 32.54 41.06 275.7 66.67	101.58 2.6 0 29.52 50 56.95 75.54 32.1 171.87 31.87 0 50.62 298.54 28.27 0 126.63 48.06 62.27 9.18 0 3.67 9.18 18.36 128.25 0 43.25 0 43.25 23.25 23.187 77.67	0 0 0 0 0 0 0 0 0 0 0 0 0 0 0 0 0 0 0
1606 VINE AVE SW 147 WOODLAWN AVE NW 1834 GRACE AVE NE 2407 30TH ST NE 1230 WOODLAND AVE NW 1381 HENRY AVE SW 1734 OHIO AVE NE 1330 FORD CT NW 411 HIGH AVE NW 1021 ARLINGTON AVE SW 1216 LAS OLAS BLVD NW 1109 3RD ST NE 1134 PLAIN AVE NE 2111 21ST ST NE 2655 30TH ST NE 1140 DARTMOUTH AVE SW 1111 GREENFIELD AVE SW 1111 GREENFIELD AVE SW 1111 GREENFIELD AVE SW 1111 GREENFIELD AVE SW 2111 LAWRENCE RD NE 719 SPANGLER RD NE 2761 STOWELL AVE NW 2020 HOLLAND AVE SW 2405 ANDERSON PL SW 2012 ARBORETUM CIR NW-14 1520 11TH ST NW 2121 3RD ST SE 915 TROY PL NW 1601 CLARK AVE SW 3007 HARRISBURG RD NE	CANTON OH 44706 CANTON OH 44708 CANTON OH 44705 CANTON OH 44705 CANTON OH 44703 CANTON OH 44703 CANTON OH 44706 CANTON OH 44706 CANTON OH 44706 CANTON OH 44706 CANTON OH 44704 CANTON OH 44704 CANTON OH 44704 CANTON OH 44705 CANTON OH 44705 CANTON OH 44705 CANTON OH 44706 CANTON OH 44706 CANTON OH 44706 CANTON OH 44706 CANTON OH 44706 CANTON OH 44706 CANTON OH 44707 CANTON OH 44706 CANTON OH 44707 CANTON OH 44703 CANTON OH 44703 CANTON OH 44703 CANTON OH 44706 CANTON OH 44707 CANTON OH 44707 CANTON OH 44707 CANTON OH 44703 CANTON OH 44706 CANTON OH 44706	12,22 208,51 44,34 82 451,48 412,11 333,46 205,88 485,26 288,81 136,61 316,69 820,84 98,6 203,18 571,08 161,19 242,36 43,11 215,9 15,87 43,11 86,22 417,84 211 155,3 141,5 761,91 343,07 905,97	1.89 106.38 23.68 80.16 296.03 59.2 39.68 23.25 140.38 23.25 140.38 23.25 140.38 23.25 144.63 261.75 28.99 131.14 105.46 38.73 6.66 104.17 3.28 6.66 13.32 102.68 131.2 32.54 41.06 275.7 66.67 895.85	101.58 2.6 0 29.52 0 56.95 75.54 52.94 32.11 171.87 0 50.62 298.54 28.27 0 126.63 48.06 62.27 0 126.63 48.06 62.27 9.18 0 3.67 9.18 18.86 0 3.67 9.18 18.86 128.25 0 43.25 52.92 321.87 77.67 0	0 0 0 0 0 0 0 0 0 0 0 0 0 0 0 0 0 0 0

6547-003	LESLIE BERARD
30969-003 54328-001	LESLIE FREDA LESLIE WASHINGTON
15679-001	LESSIE ANTHONY
21871-003	LFL RENTALS LLC
15043-004	LIESHA BRACK
9538415-001 33327-002	LILLYWHITE PROPERTIES LLC LINDA CORBITT
46614-003	LINDA KITTLESON
15082-004	LINDA NAPIER
37311-003	LINDSAY MIRAGLIA
4984-006	
33897-002 25635-003	LISA NOBLE LISA SMITH
22778-008	LIVINGSTON PROPERTIES OF OHIO LLC
19827-002	LORENA BRYANT TRUSTEE
31399-005	LORI SMITH
28753-003 21440-001	LORRAINE WAIBEL LOUIS FORMEN
47464-005	LP HOLDINGS GROUP LLC
38253-001	LUBA SPURRIER
15019-001	LUCILLE FRAZIER
19412-001	
16891-004 25888-001	LUKE BOSWELL LYNELL CHENAULT
19856-004	M SIDOTE CAPITAL LLC
41946-002	M&J LAND GROUP, LLC.
33209-002	MAE COLLISION LLC
19433-007 48030-002	MAH CAPITAL LLC MALISSA CANTARERO
48050-002 5456-004	MANIFESTMENT INVESTING CO LLC
16963-002	MAQUITTA STOKES
2365-002	MARC JACOBS
10588-001	MARCELLA AUSTIN
30059-001 19729-002	MARCIA MANN MARCUS GREEN
29418-001	MARGARET COMSIA
16121-004	MARGIE BOWLES REALTY GROUP LLC
23200-001	MARIAN KELLEY
26417-002 52496-003	MARION PLAZA INC MARION PLAZA INC
26414-004	MARION PLAZA INC
4252-006	MARK CAIN
16004-004	MARK FONTES
4536-004	MARK GIBBS
35049-002 15999-003	MARK SIGLER MARQUES JACKSON
23579-002	MARTHA BUCKLAND
17482-003	MARTHA FORLENZA
3152-006	MARTIN BONILLA
30524-002 22650-002	MARTIN CARR MARY BOYLE
44180-002	MARY BRACK
19674-001	MARY TANNER
14668-002	MARY WALLS
13271-001	MARY WELCH
25564-002 30178-003	MATTHEW STEWART RINALDO MATTHEW BURNER
54130-004	MATTHEW FROWNFELTER
39491-004	MATTHEW HODGE
21513-005	MATTHEW WATTS
9043-004 24557-003	MATTHEW WILSON MAURICE PULLIN
14598-004	MAURICE ROBINSON
22842-005	MAURILIO PEREZ
33609-002	MAX VILAYSENG
42507-001 2790-003	MAXINE SNYDER MEF REALTY INVESTMENTS LLC
3155-005	MEGA RENTALS LTD
34496-002	MEGAN MAYLE
25056-003	MEGAN PRITCHETT
21589-008	MEGAN ZORGER
11912-005 32855-002	MELANA KRUECK MELANA KRUECK
22806-004	MELINDA NORRIS
26186-004	MELISSA BAILEY
32796-003	MELIŞSA BRAGG TRUSTEE
28019-003 561-001	MELISSA LAVY MELISSA NOLAN
6164-002	MELISSA NOLAN MELISSA OHLER
28024-002	MELISSA RAMIREZ
13214-001	MELODY HAMMA-SMITH
27247-009 14155-005	MELODY SIMON MERCEDES BROWN
14133-003	MENCES BROWN

1704 SANDWITH AVE SW	CANTON OH 44706	260.03	85.99	97.12	0
1127 13TH ST NW	CANTON OH 44703	48.72	8,88	12.57	0
2122 WINDHAM ST NE	CANTON OH 44721	193.34	188.24	0	ō
919 STRUBLE AVE NE	CANTON OH 44705	292.37	40.7	51.16	ŏ
	CANTON OH 44705				o
1736 ROOSEVELT AVE NE		43.11	6,66	9.18	
633 WALKER CT NE	CANTON OH 44704	130.27	56.68	65.09	0
2830 CLEVELAND AVE NW	CANTON OH 44709	168	168	0	0
3752 EDGEHILL CIR NW	CANTON OH 44709	40.76	6.27	8,65	Q
4414 DALBURY AVE NE	CANTON OH 44714	293.54	34.25	40.1	0
715 6TH ST NE	CANTON OH 44704	265.41	23.16	31.65	0
2517 8ROAD AVE NW	CANTON OH 44708	108.33	65.26	0	0
1511 HARRISON AVE SW	CANTON OH 44706	93.68	21.66	19.18	0
1806 MT VERNON BLVD NW	CANTON OH 44709	204.51	84,34	104.08	Ō
	CANTON OH 44705	735.14	306.29	0	0
3014 WILLOWROW AVE NE					
1615 ROYAL AVE NE	CANTON OH 44705	268.54	23,25	32.1	0
2149 2ND ST NE	CANTON OH 44704	342.55	65.01	85.04	0
1111 OBY PL NW	CANTON OH 44703	219.99	26.21	35.55	0
710 21ST ST NW	CANTON OH 44709	299.22	133.23	159,99	0
2712 ELLIS AVE NE	CANTON OH 44705	295.52	23.25	32.1	0
1024 LILUAN ST SW	CANTON OH 44706	187.26	82.09	0	0
3884 36TH ST NW	CANTON OH 44718	194.55	146.71	0	0
1007 5TH ST NE	CANTON OH 44704	347,77	67,43	78.73	0
210 SCHWALM AVE NE	CANTON OH 44704	143.48	31.16	41.18	ō
905 18TH ST NE	CANTON OH 44714	441.13	47.92	61.36	ŏ
	CANTON OH 44705		97.04		ŏ
3719 35TH ST NE		394.19		123,58	
2208 3RD ST NE	CANTON OH 44704	44.76	6.89	9.73	0
3704 12TH ST NW	CANTON OH 44708	117.75	59,58	0	0
3905 CLEVELAND AVE NW	CANTON OH 44709	117.75	59.58	0	0
1708 3RD ST NE	CANTON OH 44704	60,81	17.28	16.26	0
4814 ELBERTA AVE NW	CANTON OH 44709	74.38	70.98	0	0
2135 BOLIVAR RD SW	CANTON OH 44705	47.43	7.5	10.1	0
1220 MILFORD ST NE	CANTON OH 44714	180.18	110,42	0	0
2317 CLYDE PL SW	CANTON OH 44705	355.11	70.19	82.93	0
					ŏ
1011 BROAD AVE NW	CANTON OH 44708	9,93	1.03	5.77	
1422 23RD ST NW	CANTON OH 44709	256.41	33.22	46.63	0
126 FREEDOM AVE NE	CANTON OH 44704	47,43	8.11	10.86	0
1430 26TH ST NW	CANTON OH 44709	274.28	34.76	45.92	0
1204 12TH ST NE	CANTON OH 44705	373.94	67.52	78.86	0
2505 WILLOWROW AVE NE	CANTON OH 44705	144,18	53.62	48.35	0
3008 ATLANTIC BLVD NE	CANTON OH 44705	152.89	36.78	50.16	0
3010 ATLANTIC BLVD NE UNIT A	CANTON OH 44705	124,65	28.41	38.74	0
3018 ATLANTIC BLVD NE	CANTON OH 44705	74.14	35.02	35,72	0
2010 MUDANING DEVD NE	CARLON OIL 41/00	(1, 47			¥
1100 OFNEVIN AVE ENV	CANTON OU 44740	274.10	32.10	21 07	0
1123 BENSKIN AVE SW	CANTON OH 44710	274.19	23.15	31.87	0
816 HIGHLAND RD NE	CANTON OH 44704	175.34	52.85	65.38	0
816 HIGHLAND RD NE 1360 SCOVILLE AVE SW	CANTON OH 44704 CANTON OH 44706	175.34 397.94	52.85 153.22	65.38 177.88	0 0
816 HIGHLAND RD NE	CANTON OH 44704	175.34	52.85	65.38	0
816 HIGHLAND RD NE 1360 SCOVILLE AVE SW	CANTON OH 44704 CANTON OH 44706	175.34 397.94	52.85 153.22	65.38 177.88	0 0
816 HIGHLAND RD NE 1360 SCOVILLE AVE SW 1525 49TH ST NW	CANTON OH 44704 CANTON OH 44706 CANTON OH 44709	175.34 397.94 43,11	52.85 153.22 6.66	65.38 177.88 9.18	0 0 0
816 HIGHLAND RD NE 1360 SCOVILLE AVE SW 1525 49TH ST NW 802 HIGHLAND RO NE•REAR	CANTON OH 44704 CANTON OH 44706 CANTON OH 44709 CANTON OH 44704	175.34 397.94 43,11 40.58	52.86 153.22 6.66 6.25	65.38 177.88 9.18 8.62	0 0 0
816 HIGHLAND RD NE 1360 SCOVILLE AVE SW 1525 49TH ST NW 802 HIGHLAND RD NE-REAR 2116 HARMONT AVE NE	CANTON OH 44704 CANTON OH 44706 CANTON OH 44709 CANTON OH 44704 CANTON OH 44705	175.34 397.94 43,11 40.58 821.44 268.34	52.85 153.22 6.66 6.25 119.68 23.23	65.38 177.88 9.18 8,62 145.73	0 0 0 359.66
816 HIGHLAND RD NE 1360 SCOVILLE AVE SW 1525 49TH ST NW 802 HIGHLAND RD NE-REAR 2116 HARMONT AVE NE 1122 28TH ST NE 2810 BLAIR PL SW	CANTON OH 44704 CANTON OH 44706 CANTON OH 44709 CANTON OH 44704 CANTON OH 44705 CANTON OH 44714 CANTON OH 44710	175.34 397.94 43.11 40.58 821.44 268.34 291.41	52.85 153.22 6.66 6.25 119.68 23.23 112.79	65.38 177.88 9.18 8,62 145.73 32.05 137.15	0 0 0 359.66 0 0
816 HIGHLAND RD NE 1360 SCOVILLE AVE SW 1525 49TH ST NW 802 HIGHLAND RD NE-REAR 2116 HARMONT AVE NE 1122 28TH ST NE 2810 BLAIR PL SW 1208 15TH ST NW	CANTON OH 44704 CANTON OH 44706 CANTON OH 44709 CANTON OH 44704 CANTON OH 44705 CANTON OH 44714 CANTON OH 44710 CANTON OH 44710	175.34 397.94 43.11 40.58 821.44 268.34 291.41 469.05	52.85 153.22 6.66 6.25 119.68 23.23 112.79 79.38	65.38 177.88 9.18 8.62 145.73 32.05 137.15 102.96	0 0 0 359.66 0 0 0
816 HIGHLAND RD NE 1360 SCOVILLE AVE SW 1525 49TH ST NW 802 HIGHLAND RD NE-REAR 2116 HARMONT AVE NE 1122 28TH ST NE 2810 BLAIR PL SW 1208 15TH ST NW 2117 HARMON ST NE	CANTON OH 44704 CANTON OH 44706 CANTON OH 44709 CANTON OH 44704 CANTON OH 44705 CANTON OH 44710 CANTON OH 44710 CANTON OH 44703 CANTON OH 44705	175.34 397.94 43.11 40.58 821.44 268.34 291.41 469.05 153.13	52.86 153.22 6.66 6.25 119.68 23.23 112.79 79.38 83.07	65.38 177.88 9.18 8.62 145.73 32.05 137.15 102.96 0	0 0 359.66 0 0 0 0
816 HIGHLAND RD NE 1360 SCOVILLE AVE SW 1525 49TH ST NW 802 HIGHLAND RD NE-REAR 2116 HARMONT AVE NE 1122 28TH ST NE 2810 BLAIR PL SW 1208 15TH ST NW 2117 HARMON ST NE 6155 SANDALWOOD AVE NE	CANTON OH 44704 CANTON OH 44706 CANTON OH 44709 CANTON OH 44704 CANTON OH 44705 CANTON OH 44710 CANTON OH 44710 CANTON OH 44705 CANTON OH 44705 CANTON OH 44721	175.34 397.94 43.11 40.58 821.44 268.34 291.41 469.05 153.13 435.34	52.86 153.22 6.66 6.25 119.68 23.23 112.79 79.38 83.07 425.14	65.38 177.88 9.18 8.62 145.73 32.05 137.15 102.96 0 0	0 0 359.66 0 0 0 0 0
816 HIGHLAND RD NE 1360 SCOVILLE AVE SW 1525 49TH ST NW 802 HIGHLAND RD NE-REAR 2116 HARMONT AVE NE 1122 28TH ST NE 2810 BLAIR PL SW 1208 15TH ST NW 2117 HARMON ST NE 6155 SANOALWOOD AVE NE 412 MONROE AVE NE	CANTON OH 44704 CANTON OH 44706 CANTON OH 44709 CANTON OH 44704 CANTON OH 44705 CANTON OH 44714 CANTON OH 44710 CANTON OH 44703 CANTON OH 44705 CANTON OH 44705 CANTON OH 44721 CANTON OH 44704	175.34 397.94 43.11 40.58 821.44 268.34 291.41 469.05 153.13 435.34 339.93	52.86 153.22 6.66 6.25 119.68 23.23 112.79 79.38 83.07 425.14 112.15	65.38 177.88 9.18 8.62 145.73 32.05 137.15 102.96 0 0 102.84	0 0 359.66 0 0 0 0
816 HIGHLAND RD NE 1360 SCOVILLE AVE SW 1525 49TH ST NW 802 HIGHLAND RD NE-REAR 2116 HARMONT AVE NE 1122 28TH ST NE 2810 BLAIR PL SW 1208 15TH ST NW 2117 HARMON ST NE 6155 SANDALWOOD AVE NE	CANTON OH 44704 CANTON OH 44706 CANTON OH 44709 CANTON OH 44704 CANTON OH 44705 CANTON OH 44710 CANTON OH 44710 CANTON OH 44705 CANTON OH 44705 CANTON OH 44721	175.34 397.94 43.11 40.58 821.44 268.34 291.41 469.05 153.13 435.34	52.86 153.22 6.66 6.25 119.68 23.23 112.79 79.38 83.07 425.14 112.15 25.87	65.38 177.88 9.18 8.62 145.73 32.05 137.15 102.96 0 0	0 0 359.66 0 0 0 0 0 0 0
816 HIGHLAND RD NE 1360 SCOVILLE AVE SW 1525 49TH ST NW 802 HIGHLAND RD NE-REAR 2116 HARMONT AVE NE 1122 28TH ST NE 2810 BLAIR PL SW 1208 15TH ST NW 2117 HARMON ST NE 6155 SANOALWOOD AVE NE 412 MONROE AVE NE	CANTON OH 44704 CANTON OH 44706 CANTON OH 44709 CANTON OH 44704 CANTON OH 44705 CANTON OH 44714 CANTON OH 44710 CANTON OH 44703 CANTON OH 44705 CANTON OH 44705 CANTON OH 44721 CANTON OH 44704	175.34 397.94 43.11 40.58 821.44 268.34 291.41 469.05 153.13 435.34 339.93	52.86 153.22 6.66 6.25 119.68 23.23 112.79 79.38 83.07 425.14 112.15	65.38 177.88 9.18 8.62 145.73 32.05 137.15 102.96 0 0 102.84	0 0 359.66 0 0 0 0 0
816 HIGHLAND RD NE 1360 SCOVILLE AVE SW 1525 49TH ST NW 802 HIGHLAND RD NE-REAR 2116 HARMONT AVE NE 1122 28TH ST NE 2810 BLAIR PL SW 1208 15TH ST NW 2117 HARMON ST NE 6155 SANOALWOOD AVE NE 412 MONROE AVE NE 2120 TUSCARAWAS ST E	CANTON OH 44704 CANTON OH 44706 CANTON OH 44709 CANTON OH 44705 CANTON OH 44705 CANTON OH 44714 CANTON OH 44710 CANTON OH 44703 CANTON OH 44703 CANTON OH 44704 CANTON OH 44704 CANTON OH 44707	175.34 397.94 43.11 40.58 821.44 268.34 291.41 469.05 153.13 435.34 339.93 299.54	52.86 153.22 6.66 6.25 119.68 23.23 112.79 79.38 83.07 425.14 112.15 25.87	65.38 177.88 9.18 8.62 145.73 32.05 137.15 102.96 0 0 102.84 35.51	0 0 359.66 0 0 0 0 0 0 0
816 HIGHLAND RD NE 1360 SCOVILLE AVE SW 1525 49TH ST NW 802 HIGHLAND RD NE-REAR 2116 HARMONT AVE NE 1122 28TH ST NE 2810 BLAIR PL SW 1208 15TH ST NW 2117 HARMON ST NE 6155 SANDALWOOD AVE NE 412 MONROE AVE NE 2120 TUSCARAWAS ST E 194 PERRY DR NW	CANTON OH 44704 CANTON OH 44709 CANTON OH 44709 CANTON OH 44704 CANTON OH 44705 CANTON OH 44714 CANTON OH 44710 CANTON OH 44703 CANTON OH 44705 CANTON OH 44704 CANTON OH 44707 CANTON OH 44707	175.34 397.94 43.11 40.58 821.44 268.34 291.41 469.05 153.13 435.34 339.93 299.54 294.02	52.86 153.22 6.66 6.25 119.68 23.23 112.79 79.38 83.07 425.14 112.15 25.87 163.73	65.38 177.88 9.18 8.62 145.73 32.05 137.15 102.96 0 0 102.84 35.51 0	0 0 359.66 0 0 0 0 0 0 0 0 0 0 0 0
816 HIGHLAND RD NE 1360 SCOVILLE AVE SW 1525 49TH ST NW 802 HIGHLAND RD NE-REAR 2116 HARMONT AVE NE 1122 23TH ST NE 2810 BLAIR PL SW 1208 15TH ST NW 2117 HARMON ST NE 6155 SANDALWOOD AVE NE 412 MONROE AVE NE 2120 TUSCARAWAS ST E 134 PERRY DR NW 3019 ENDROW AVE NE	CANTON OH 44704 CANTON OH 44706 CANTON OH 44709 CANTON OH 44704 CANTON OH 44705 CANTON OH 44714 CANTON OH 44710 CANTON OH 44703 CANTON OH 44703 CANTON OH 44705 CANTON OH 44707 CANTON OH 44707 CANTON OH 44708 CANTON OH 44708	175.34 397.94 43.11 40.58 821.44 268.34 291.41 469.05 153.13 435.34 339.93 299.54 294.02 279.62	52.86 153.22 6.66 6.25 119.68 23.23 112.79 79.38 83.07 425.14 112.15 25.87 163.73 291.44	65.38 177.88 9.18 8.62 145.73 32.05 137.15 102.96 0 0 102.84 35.51 0 0	0 0 359.66 0 0 0 0 0 0 0 0 0 0 0 0
816 HIGHLAND RD NE 1360 SCOVILLE AVE SW 1525 49TH ST NW 802 HIGHLAND RD NE-REAR 2116 HARMONT AVE NE 1122 28TH ST NE 2810 BLAIR PL SW 1208 15TH ST NW 2117 HARMON ST NE 6155 SANDALWOOD AVE NE 412 MONROE AVE NE 2120 TUSCARAWAS ST E 194 PERRY DR NW 3019 ENDROW AVE NE 1205 17TH ST NW	CANTON OH 44704 CANTON OH 44706 CANTON OH 44709 CANTON OH 44709 CANTON OH 44705 CANTON OH 44705 CANTON OH 44710 CANTON OH 44710 CANTON OH 44705 CANTON OH 44705 CANTON OH 44707 CANTON OH 44705 CANTON OH 44705 CANTON OH 44705 CANTON OH 44705 CANTON OH 44705	175.34 397.94 43.11 40.58 821.44 268.34 291.41 469.05 153.13 435.34 339.93 299.54 294.02 279.62 182.85	52.86 153.22 6.66 6.25 119.68 23.23 112.79 79.38 83.07 425.14 112.15 25.87 163.73 291.44 43.72	65.38 177.88 9.18 8.62 145.73 32.05 137.15 102.96 0 0 0 102.84 35.51 0 0 0 0 0 0 0 0 0 0 0 0 0 0 0 0 0 0 0	0 0 359.66 0 0 0 0 0 0 0 0 0 0 0 0 0 0 0 0 0 0
816 HIGHLAND RD NE 1360 SCOVILLE AVE SW 1525 49TH ST NW 802 HIGHLAND RD NE-REAR 2116 HARMONT AVE NE 1122 28TH ST NE 2810 BLAIR PL SW 1208 15TH ST NW 2117 HARMON ST NE 6155 SANDALWOOD AVE NE 412 MONROE AVE NE 2120 TUSCARAWAS ST E 194 PERRY DR NW 3019 ENDROW AVE NE 1205 17TH ST NW 1660 GATE HOUSE ST NE 1605 CORRIB AVE NW	CANTON OH 44704 CANTON OH 44706 CANTON OH 44709 CANTON OH 44705 CANTON OH 44705 CANTON OH 44705 CANTON OH 44714 CANTON OH 44703 CANTON OH 44703 CANTON OH 44704 CANTON OH 44704 CANTON OH 44707 CANTON OH 44705 CANTON OH 44705 CANTON OH 44703 CANTON OH 44703 CANTON OH 44703 CANTON OH 44703	175.34 397.94 43.11 40.58 821.44 268.34 291.41 469.05 153.13 435.34 339.93 299.54 294.02 279.62 182.85 21.01 104.37	52.86 153.22 6.66 6.25 119.68 23.23 112.79 79.38 83.07 425.14 112.15 25.87 163.73 291.44 43.72 19.31 100.97	65.38 177.88 9.18 8.62 145.73 32.05 137.15 102.96 0 0 102.84 35.51 0 0 0 60.07 0 0	0 0 359.66 0 0 0 0 0 0 0 0 0 0 0 0 0 0 0 0 0 0
816 HIGHLAND RD NE 1360 SCOVILLE AVE SW 1525 49TH ST NW 802 HIGHLAND RD NE-REAR 2116 HARMONT AVE NE 1122 23TH ST NE 2810 BLAIR PL SW 1208 15TH ST NW 2117 HARMON ST NE 6155 SANDALWOOD AVE NE 2120 TUSCARAWAS ST E 194 PERRY DR NW 3019 ENDROW AVE NE 1205 17TH ST NW 1660 GATE HOUSE ST NE 1605 CORRIB AVE NW 2322 INDIANA WAY NE	CANTON OH 44704 CANTON OH 44706 CANTON OH 44709 CANTON OH 44709 CANTON OH 44705 CANTON OH 44705 CANTON OH 44714 CANTON OH 44710 CANTON OH 44703 CANTON OH 44705 CANTON OH 44704 CANTON OH 44707 CANTON OH 44707 CANTON OH 44705 CANTON OH 44703 CANTON OH 44708 CANTON OH 44708 CANTON OH 44708 CANTON OH 44708 CANTON OH 44708	175.34 397.94 43.11 40.58 821.44 268.34 291.41 469.05 153.13 435.34 339.93 299.54 294.02 279.62 182.85 21.01 104.37 142.29	52.86 153.22 6.66 6.25 119.68 23.23 112.79 79.38 83.07 425.14 112.15 25.87 163.73 291.44 43.72 19.31 100.97 22.5	65.38 177.88 9.18 8.62 145.73 32.05 137.15 102.96 0 0 102.84 35.51 0 0 0 60.07 0 0 30.3	0 0 359.66 0 0 0 0 0 0 0 0 0 0 0 0 0 0 0 0 0 0
816 HIGHLAND RD NE 1360 SCOVILLE AVE SW 1525 49TH ST NW 802 HIGHLAND RD NE-REAR 2116 HARMONT AVE NE 1122 28TH ST NE 2810 BLAIR PL SW 1208 15TH ST NW 2117 HARMON ST NE 6155 SANDALWOOD AVE NE 2120 TUSCARAWAS ST E 194 PERRY DR NW 3019 ENDROW AVE NE 1205 17TH ST NW 1660 GATE HOUSE ST NE 1605 CORRIB AVE NW 2322 INDIANA WAY NE 6028 DRENTA CIR SW	CANTON OH 44704 CANTON OH 44706 CANTON OH 44709 CANTON OH 44704 CANTON OH 44705 CANTON OH 44705 CANTON OH 44710 CANTON OH 44703 CANTON OH 44705 CANTON OH 44704 CANTON OH 44707 CANTON OH 44708 CANTON OH 44705 CANTON OH 44705 CANTON OH 44703 CANTON OH 44705 CANTON OH 44705 CANTON OH 44705 CANTON OH 44705 CANTON OH 44705 CANTON OH 44705 NAVARRE OH 44662	175.34 397.94 43.11 40.58 821.44 268.34 291.41 469.05 153.13 435.34 339.93 299.54 294.02 279.62 182.85 21.01 104.37 142.29 112.79	52.86 153.22 6.66 6.25 119.68 23.23 112.79 79.38 83.07 425.14 112.15 25.87 163.73 291.44 43.72 19.31 100.97 22.5 55.72	65.38 177.88 9.18 8.62 145.73 32.05 137.15 102.96 0 0 0 102.84 35.51 0 0 0 0 0 0 0 0 0 0 0 0 0	0 0 359.66 0 0 0 0 0 0 0 0 0 0 0 0 0 0 0 0 0 0
816 HIGHLAND RD NE 1360 SCOVILLE AVE SW 1325 49TH ST NW 802 HIGHLAND RD NE-REAR 2116 HARMONT AVE NE 1122 28TH ST NE 2810 BLAIR PL SW 1208 15TH ST NW 2117 HARMON ST NE 6155 SANDALWOOD AVE NE 412 MONROE AVE NE 2120 TUSCARAWAS ST E 194 PERRY DR NW 3019 ENDROW AVE NE 1205 17TH ST NW 1660 GATE HOUSE ST NE 1605 CORRIB AVE NW 2322 INDIANA WAY NE 6028 DRENTA CIR SW 1111 32ND ST NE	CANTON OH 44704 CANTON OH 44709 CANTON OH 44709 CANTON OH 44704 CANTON OH 44705 CANTON OH 44705 CANTON OH 44710 CANTON OH 44710 CANTON OH 44703 CANTON OH 44705 CANTON OH 44707 CANTON OH 44707 CANTON OH 44705 CANTON OH 44705 CANTON OH 44703 CANTON OH 44703 CANTON OH 44703 CANTON OH 44703 CANTON OH 44705 CANTON OH 44705	175.34 397.94 43.11 40.58 821.44 268.34 291.41 469.05 153.13 435.34 339.93 299.54 294.02 279.62 182.85 21.01 104.37 142.29 112.79 165.5	52.86 153.22 6.66 6.25 119.68 23.23 112.79 79.38 83.07 425.14 112.15 25.87 163.73 291.44 43.72 19.31 100.97 22.5 55.72 71.55	65.38 177.88 9.18 8.62 145.73 32.05 137.15 102.96 0 0 0 102.84 35.51 0 0 0 0 0 0 0 0 0 0 0 0 0	0 0 359.66 0 0 0 0 0 0 0 0 0 0 0 0 0 0 0 0 0 0
816 HIGHLAND RD NE 1360 SCOVILLE AVE SW 1525 49TH ST NW 802 HIGHLAND RD NE-REAR 2116 HARMONT AVE NE 1122 28TH ST NE 2810 BLAIR PL SW 1208 15TH ST NW 2117 HARMON ST NE 6155 SANOALWOOD AVE NE 412 MONROE AVE NE 2120 TUSCARAWAS ST E 194 PERRY DR NW 3019 ENDROW AVE NE 1205 17TH ST NW 1660 GATE HOUSE ST NE 1605 CORRIB AVE NW 2322 INDIANA WAY NE 6028 DRENTA CIR SW 1111 32ND ST NE 308 BELDEN AVE SE	CANTON OH 44704 CANTON OH 44709 CANTON OH 44709 CANTON OH 44705 CANTON OH 44705 CANTON OH 44705 CANTON OH 44714 CANTON OH 44710 CANTON OH 44703 CANTON OH 44703 CANTON OH 44704 CANTON OH 44707 CANTON OH 44707 CANTON OH 44703 CANTON OH 44703 CANTON OH 44703 CANTON OH 44703 CANTON OH 44705 NAVARRE OH 44662 CANTON OH 44714 CANTON OH 44707	175.34 397.94 43.11 40.58 821.44 268.34 291.41 469.05 153.13 435.34 339.93 299.54 294.02 279.62 182.85 21.01 104.37 142.29 112.79 165.5 566.84	52.86 153.22 6.66 6.25 119.68 23.23 112.79 79.38 83.07 425.14 112.15 25.87 163.73 291.44 43.72 19.31 100.97 22.5 55.72 71.55 159.86	65.38 177.88 9.18 8.62 145.73 32.05 137.15 102.96 0 0 102.84 35.51 0 0 0 0 0 0 0 0 0 0 0 0 0	0 0 359.66 0 0 0 0 0 0 0 0 0 0 0 0 0 0 0 0 0 0
816 HIGHLAND RD NE 1360 SCOVILLE AVE SW 1525 49TH ST NW 802 HIGHLAND RD NE-REAR 2116 HARMONT AVE NE 1122 28TH ST NE 2810 BLAIR PL SW 1208 15TH ST NW 2117 HARMON ST NE 6155 SANOALWOOD AVE NE 412 MONROE AVE NE 2120 TUSCARAWAS ST E 194 PERRY DR NW 3019 ENDROW AVE NE 1205 17TH ST NW 1660 GATE HOUSE ST NE 1605 CORRIB AVE NW 2322 INDIANA WAY NE 6028 DRENTA CIR SW 1111 32ND ST NE 308 BELDEN AVE SE 3115 19TH ST NE	CANTON OH 44704 CANTON OH 44706 CANTON OH 44709 CANTON OH 44705 CANTON OH 44705 CANTON OH 44705 CANTON OH 44714 CANTON OH 44703 CANTON OH 44703 CANTON OH 44703 CANTON OH 44704 CANTON OH 44704 CANTON OH 44707 CANTON OH 44703 CANTON OH 44703 CANTON OH 44703 CANTON OH 44705 NAVARRE OH 44602 CANTON OH 44707 CANTON OH 44707 CANTON OH 44707 CANTON OH 44707 CANTON OH 44707 CANTON OH 44707 CANTON OH 44707	175.34 397.94 43.11 40.58 821.44 268.34 291.41 469.05 153.13 435.34 339.93 299.54 294.02 279.62 182.85 21.01 104.37 142.29 112.79 165.5 566.84 51.73	52.86 153.22 6.66 6.25 119.68 23.23 112.79 79.38 83.07 425.14 112.15 25.87 163.73 291.44 43.772 19.31 100.97 22.5 55.72 71.55 159.86 8.33	65.38 177.88 9.18 8.62 145.73 32.05 137.15 102.96 0 0 102.84 35.51 0 0 102.84 35.51 0 0 0 0 0 0 0 0 0 0 0 0 0	0 0 359.66 0 0 0 0 0 0 0 0 0 0 0 0 0 0 0 0 0 0
816 HIGHLAND RD NE 1360 SCOVILLE AVE SW 1525 49TH ST NW 802 HIGHLAND RD NE-REAR 2116 HARMONT AVE NE 1122 28TH ST NE 2810 BLAIR PL SW 1208 15TH ST NW 2117 HARMON ST NE 6155 SANOALWOOD AVE NE 412 MONROE AVE NE 2120 TUSCARAWAS ST E 194 PERRY DR NW 3019 ENDROW AVE NE 1205 17TH ST NW 1660 GATE HOUSE ST NE 1605 CORRIB AVE NW 2322 INDIANA WAY NE 6028 DRENTA CIR SW 1111 32ND ST NE 308 BELDEN AVE SE	CANTON OH 44704 CANTON OH 44709 CANTON OH 44709 CANTON OH 44705 CANTON OH 44705 CANTON OH 44705 CANTON OH 44714 CANTON OH 44710 CANTON OH 44703 CANTON OH 44703 CANTON OH 44704 CANTON OH 44707 CANTON OH 44707 CANTON OH 44703 CANTON OH 44703 CANTON OH 44703 CANTON OH 44703 CANTON OH 44705 NAVARRE OH 44662 CANTON OH 44714 CANTON OH 44707	175.34 397.94 43.11 40.58 821.44 268.34 291.41 469.05 153.13 435.34 339.93 299.54 294.02 279.62 182.85 21.01 104.37 142.29 112.79 165.5 566.84	52.86 153.22 6.66 6.25 119.68 23.23 112.79 79.38 83.07 425.14 112.15 25.87 163.73 291.44 43.72 19.31 100.97 22.5 55.72 71.55 159.86	65.38 177.88 9.18 8.62 145.73 32.05 137.15 102.96 0 0 102.84 35.51 0 0 0 0 0 0 0 0 0 0 0 0 0	0 0 359.66 0 0 0 0 0 0 0 0 0 0 0 0 0 0 0 0 0 0
816 HIGHLAND RD NE 1360 SCOVILLE AVE SW 1525 49TH ST NW 802 HIGHLAND RD NE-REAR 2116 HARMONT AVE NE 1122 28TH ST NE 2810 BLAIR PL SW 1208 15TH ST NW 2117 HARMON ST NE 6155 SANOALWOOD AVE NE 412 MONROE AVE NE 2120 TUSCARAWAS ST E 194 PERRY DR NW 3019 ENDROW AVE NE 1205 17TH ST NW 1660 GATE HOUSE ST NE 1605 CORRIB AVE NW 2322 INDIANA WAY NE 6028 DRENTA CIR SW 1111 32ND ST NE 308 BELDEN AVE SE 3115 19TH ST NE	CANTON OH 44704 CANTON OH 44706 CANTON OH 44709 CANTON OH 44705 CANTON OH 44705 CANTON OH 44705 CANTON OH 44714 CANTON OH 44703 CANTON OH 44703 CANTON OH 44703 CANTON OH 44704 CANTON OH 44704 CANTON OH 44707 CANTON OH 44703 CANTON OH 44703 CANTON OH 44703 CANTON OH 44705 NAVARRE OH 44602 CANTON OH 44707 CANTON OH 44707 CANTON OH 44707 CANTON OH 44707 CANTON OH 44707 CANTON OH 44707 CANTON OH 44707	175.34 397.94 43.11 40.58 821.44 268.34 291.41 469.05 153.13 435.34 339.93 299.54 294.02 279.62 182.85 21.01 104.37 142.29 112.79 165.5 566.84 51.73	52.86 153.22 6.66 6.25 119.68 23.23 112.79 79.38 83.07 425.14 112.15 25.87 163.73 291.44 43.72 19.31 100.97 22.5 55.72 71.55 159.86 8.33 6.89 172.66	65.38 177.88 9.18 8.62 145.73 32.05 137.15 102.96 0 0 102.84 35.51 0 0 102.84 35.51 0 0 0 0 0 0 0 0 0 0 0 0 0	0 0 359.66 0 0 0 0 0 0 0 0 0 0 0 0 0 0 0 0 0 0
816 HIGHLAND RD NE 1360 SCOVILLE AVE SW 1525 49TH ST NW 802 HIGHLAND RD NE-REAR 2116 HARMONT AVE NE 1122 28TH ST NE 2810 BLAIR PL SW 1208 15TH ST NW 2117 HARMON ST NE 6155 SANDALWOOD AVE NE 2120 TUSCARAWAS ST E 194 PERY DR NW 3019 ENDROW AVE NE 1205 17TH ST NW 1660 GATE HOUSE ST NE 1605 CORRIB AVE NW 2322 INDIANA WAY NE 6028 DRENTA CIR SW 1111 32ND ST NE 303 BELDEN AVE SE 3115 19TH ST NE 2414 PENNINGTON ST NW	CANTON OH 44704 CANTON OH 44706 CANTON OH 44709 CANTON OH 44704 CANTON OH 44705 CANTON OH 44705 CANTON OH 44710 CANTON OH 44703 CANTON OH 44705 CANTON OH 44705 CANTON OH 44704 CANTON OH 44707 CANTON OH 44708 CANTON OH 44708 CANTON OH 44705 CANTON OH 44705 CANTON OH 44705 NAVARRE OH 44662 CANTON OH 44705 NAVARRE OH 44662 CANTON OH 44705 NAVARRE OH 446707 CANTON OH 44705 CANTON OH 44705	175.34 397.94 43.11 40.58 821.44 268.34 291.41 469.05 153.13 435.34 339.93 299.54 294.02 279.62 182.85 21.01 104.37 142.29 112.79 165.5 566.84 51.73 44.76	52.86 153.22 6.66 6.25 119.68 23.23 112.79 79.38 83.07 425.14 112.15 25.87 163.73 291.44 43.72 19.31 100.97 22.5 55.72 71.55 159.86 8.33 6.89	65.38 177.88 9.18 8.62 145.73 32.05 137.15 102.96 0 0 102.84 35.51 0 0 0 102.84 35.51 0 0 0 0 0 0 0 0 0 0 0 0 0	0 0 359.66 0 0 0 0 0 0 0 0 0 0 0 0 0 0 0 0 0 0
816 HIGHLAND RD NE 1360 SCOVILLE AVE SW 1325 49TH ST NW 802 HIGHLAND RD NE-REAR 2116 HARMONT AVE NE 1122 28TH ST NE 2810 BLAIR PL SW 1208 15TH ST NW 2117 HARMON ST NE 6155 SANDALWOOD AVE NE 2120 TUSCARAWAS ST E 194 PERRY DR NW 3019 ENDROW AVE NE 1205 17TH ST NW 1660 GATE HOUSE ST NE 1605 CORRIB AVE NE 1205 LOTH ST NE 6028 DRENTA CIR SW 1111 32ND ST NE 308 BELDEN AVE SE 3115 19TH ST NE 2414 PENNINGTON ST NW 1920 CLARENDON AVE NW	CANTON OH 44704 CANTON OH 44705 CANTON OH 44709 CANTON OH 44704 CANTON OH 44705 CANTON OH 44705 CANTON OH 44710 CANTON OH 44710 CANTON OH 44705 CANTON OH 44705 CANTON OH 44707 CANTON OH 44705 CANTON OH 44705 CANTON OH 44705 CANTON OH 44705 CANTON OH 44705 NAVARRE OH 44662 CANTON OH 44705 NAVARRE OH 44662 CANTON OH 44705 CANTON OH 44705 CANTON OH 44705 CANTON OH 44705 CANTON OH 44705 CANTON OH 44705 CANTON OH 44709 CANTON OH 44709 CANTON OH 44709	175.34 397.94 43.11 40.58 821.44 268.34 291.41 469.05 153.13 435.34 339.93 299.54 294.02 279.62 182.85 21.01 104.37 142.29 112.79 165.5 566.84 51.73 44.76 217.21	52.86 153.22 6.66 6.25 119.68 23.23 112.79 79.38 83.07 425.14 112.15 25.87 163.73 291.44 43.72 19.31 100.97 22.5 55.72 71.55 159.86 8.33 6.89 172.66	65.38 177.88 9.18 8.62 145.73 32.05 137.15 102.96 0 0 0 0 0 0 0 102.84 35.51 0 0 0 0 0 0 0 0 0 0 0 0 0	0 0 359.66 0 0 0 0 0 0 0 0 0 0 0 0 0 0 0 0 0 0
816 HIGHLAND RD NE 1360 SCOVILLE AVE SW 1325 49TH ST NW 802 HIGHLAND RD NE-REAR 2116 HARMONT AVE NE 1122 28TH ST NE 2810 BLAIR PL SW 1208 15TH ST NW 2117 HARMON ST NE 6155 SANDALWOOD AVE NE 412 MONROE AVE NE 2120 TUSCARAWAS ST E 194 PERRY DR NW 3019 ENDROW AVE NE 1205 17TH ST NW 1660 GATE HOUSE ST NE 1605 CORRIB AVE NE 2322 INDIANA WAY NE 6028 DRENTA CIR SW 1111 32ND ST NE 308 BELDEN AVE SE 3115 19TH ST NE 2414 PENNINGTON ST NW 1920 CLARENDON AVE NW	CANTON OH 44704 CANTON OH 44709 CANTON OH 44709 CANTON OH 44704 CANTON OH 44705 CANTON OH 44705 CANTON OH 44705 CANTON OH 44710 CANTON OH 44703 CANTON OH 44705 CANTON OH 44707 CANTON OH 44707 CANTON OH 44705 CANTON OH 44703 CANTON OH 44703 CANTON OH 44703 CANTON OH 44705 CANTON OH 44708 CANTON OH 44708	175.34 397.94 43.11 40.58 821.44 268.34 291.41 469.05 153.13 435.34 339.93 299.54 299.54 294.02 279.62 182.85 21.01 104.37 142.29 112.79 165.5 566.84 51.73 44.76 217.21 292.12	52.86 153.22 6.66 6.25 119.68 23.23 112.79 79.38 83.07 425.14 112.15 25.87 163.73 291.44 43.72 19.31 100.97 22.5 55.72 71.55 159.86 8.33 6.89 172.66 28.63	65.38 177.88 9.18 8.62 145.73 32.05 137.15 102.96 0 0 0 102.84 35.51 0 0 0 102.84 35.51 0 0 0 0 0 102.84 35.51 0 0 0 102.84 35.51 0 0 0 102.84 35.51 0 0 0 102.84 35.51 0 0 0 102.84 35.51 0 0 0 102.85 102.96 0 0 0 102.84 35.51 0 0 0 0 0 102.84 35.51 0 0 0 0 0 0 0 0 0 0 0 0 0	0 0 359.66 0 0 0 0 0 0 0 0 0 0 0 0 0 0 0 0 0 0
816 HIGHLAND RD NE 1360 SCOVILLE AVE SW 1325 49TH ST NW 802 HIGHLAND RD NE-REAR 2116 HARMONT AVE NE 1122 28TH ST NE 2810 BLAIR PL SW 1208 15TH ST NW 2117 HARMON ST NE 6155 SANOALWOOD AVE NE 412 MONROE AVE NE 2120 TUSCARAWAS ST E 194 PERRY DR NW 3019 ENDROW AVE NE 1205 17TH ST NW 1660 GATE HOUSE ST NE 1605 CORRIB AVE NW 2322 INDIANA WAY NE 6028 DRENTA CIR SW 1111 32ND ST NE 308 BELDEN AVE SE 3115 19TH ST NE 2414 PENNINGTON ST NW 1920 CLARENDON AVE NW 640 WERTZ AVE SW	CANTON OH 44704 CANTON OH 44709 CANTON OH 44709 CANTON OH 44705 CANTON OH 44705 CANTON OH 44705 CANTON OH 44703 CANTON OH 44710 CANTON OH 44703 CANTON OH 44703 CANTON OH 44704 CANTON OH 44704 CANTON OH 44707 CANTON OH 44703 CANTON OH 44703 CANTON OH 44703 CANTON OH 44703 CANTON OH 44703 CANTON OH 44703 CANTON OH 44705 NAVARRE OH 44662 CANTON OH 44707 CANTON OH 44707 CANTON OH 44707 CANTON OH 44707 CANTON OH 44707 CANTON OH 44709 CANTON OH 44709 CANTON OH 44709 CANTON OH 44710	175.34 397.94 43.11 40.58 821.44 268.34 291.41 469.05 153.13 435.34 339.93 299.54 294.02 279.62 182.85 21.01 104.37 142.29 112.79 165.5 566.84 51.73 44.76 217.21 292.12 292.74	52.86 153.22 6.66 6.25 119.68 23.23 112.79 79.38 83.07 425.14 112.15 25.87 163.73 291.44 43.72 19.31 100.97 22.5 55.72 71.55 159.86 8.33 6.89 172.66 28.63 22.22	65.38 177.88 9.18 8.62 145.73 32.05 137.15 102.96 0 0 102.84 35.51 0 0 0 0 0 0 0 0 0 0 0 0 0	0 0 359.66 0 0 0 0 0 0 0 0 0 0 0 0 0 0 0 0 0 0
816 HIGHLAND RD NE 1360 SCOVILLE AVE SW 1325 49TH ST NW 802 HIGHLAND RD NE-REAR 2116 HARMONT AVE NE 1122 28TH ST NE 2810 BLAIR PL SW 1208 15TH ST NW 2107 HARMON ST NE 6155 SANDALWOOD AVE NE 2120 TUSCARAWAS ST E 194 PERRY DR NW 3019 ENDROW AVE NE 1205 17TH ST NW 1660 GATE HOUSE ST NE 1605 CORRIB AVE NW 2322 INDIANA WAY NE 6028 DRENTA CIR SW 1111 32ND ST NE 308 BELDEN AVE SE 3115 19TH ST NE 2414 PENNINGTON ST NW 1920 CLARENDON AVE NW 640 WERTZ AVE SW 2730 BLAIR PL SW 3714 SHANABRUCK AVE NW 3205 ROYAL AVE NE	CANTON OH 44704 CANTON OH 44705 CANTON OH 44709 CANTON OH 44704 CANTON OH 44705 CANTON OH 44705 CANTON OH 44710 CANTON OH 44710 CANTON OH 44705 CANTON OH 44705 CANTON OH 44705 CANTON OH 44707 CANTON OH 44705 CANTON OH 44709 CANTON OH 44709	175.34 397.94 43.11 40.58 821.44 268.34 291.41 469.05 153.13 435.34 339.93 299.54 294.02 279.62 182.85 21.01 104.37 142.29 112.79 165.5 566.84 51.73 44.76 217.21 292.12 226.74 277.15 318.11	52.86 153.22 6.66 6.25 119.68 23.23 112.79 79.38 83.07 425.14 112.15 25.87 163.73 291.44 43.72 19.31 100.97 22.5 55.72 71.55 159.86 8.33 6.89 172.66 28.63 22.22 47.03 136.42	65.38 177.88 9.18 8.62 145.73 32.05 137.15 102.96 0 0 0 0 102.84 35.51 0 0 0 0 0 0 0 0 0 0 0 0 0	0 0 359.66 0 0 0 0 0 0 0 0 0 0 0 0 0 0 0 0 0 0
816 HIGHLAND RD NE 1360 SCOVILLE AVE SW 1325 49TH ST NW 802 HIGHLAND RD NE-REAR 2116 HARMONT AVE NE 1122 28TH ST NE 2810 BLAIR PL SW 1208 15TH ST NW 2117 HARMON ST NE 6155 SANDALWOOD AVE NE 2120 TUSCARAWAS ST E 194 PERRY DR NW 3019 ENDROW AVE NE 1205 17TH ST NW 1660 GATE HOUSE ST NE 1605 CORRIB AVE NE 2322 INDIANA WAY NE 6028 DRENTA CIR SW 1111 32ND ST NE 308 BELDEN AVE SE 3115 19TH ST NE 2414 PENNINGTON ST NW 1920 CLARENDON AVE NW 640 WERTZ AVE SW 2730 BLAIR PL SW 3714 SHANABRUCK AVE NW 3205 ROYAL AVE NE 2104 17TH ST NE	CANTON OH 44704 CANTON OH 44709 CANTON OH 44709 CANTON OH 44709 CANTON OH 44705 CANTON OH 44705 CANTON OH 44705 CANTON OH 44710 CANTON OH 44703 CANTON OH 44705 CANTON OH 44705 CANTON OH 44707 CANTON OH 44705 CANTON OH 44705 CANTON OH 44703 CANTON OH 44703 CANTON OH 44705 CANTON OH 44705 CANTON OH 44705 CANTON OH 44705 CANTON OH 44709 CANTON OH 44709 CANTON OH 44709 CANTON OH 44709 CANTON OH 44709 CANTON OH 44709 CANTON OH 44705 CANTON OH 44705	175.34 397.94 43.11 40.58 821.44 268.34 291.41 469.05 153.13 435.34 339.93 299.54 294.02 279.62 182.85 21.01 104.37 142.29 112.79 165.5 566.84 51.73 44.76 217.21 292.12 226.74 277.15 318.11 110.47	52.86 153.22 6.66 6.25 119.68 23.23 112.79 79.38 83.07 425.14 112.15 25.87 163.73 291.44 43.72 19.31 100.97 22.5 55.72 71.55 159.86 8.33 6.89 172.66 28.63 22.22 47.03 136.42 19.64	65.38 177.88 9.18 8.62 145.73 32.05 137.15 102.96 0 0 102.84 35.51 0 0 0 102.84 35.51 0 0 0 0 0 0 0 0 0 0 0 0 0	0 0 0 359.66 0 0 0 0 0 0 0 0 0 0 0 0 0 0 0 0 0 0
816 HIGHLAND RD NE 1360 SCOVILLE AVE SW 1325 49TH ST NW 802 HIGHLAND RD NE-REAR 2116 HARMONT AVE NE 1122 28TH ST NE 2810 BLAIR PL SW 1208 15TH ST NW 2117 HARMON ST NE 6155 SANDALWOOD AVE NE 412 MONROE AVE NE 2120 TUSCARAWAS ST E 194 PERRY DR NW 3019 ENDROW AVE NE 1205 17TH ST NW 1660 GATE HOUSE ST NE 1660 GATE HOUSE ST NE 1660 GATE HOUSE ST NE 1660 CARIE AVE SE 3115 19TH ST NE 2414 PENNINGTON ST NW 1920 CLARENDON AVE NW 640 WERTZ AVE SW 2730 BLAIR PL SW 3714 SHANABRUCK AVE NW 3205 ROYAL AVE NE 2014 17TH ST NE 2014 17TH ST NE 2014 17TH ST NE 2014 17TH ST NE	CANTON OH 44704 CANTON OH 44709 CANTON OH 44709 CANTON OH 44705 CANTON OH 44705 CANTON OH 44705 CANTON OH 44705 CANTON OH 44710 CANTON OH 44703 CANTON OH 44703 CANTON OH 44704 CANTON OH 44704 CANTON OH 44704 CANTON OH 44707 CANTON OH 44703 CANTON OH 44703 CANTON OH 44703 CANTON OH 44703 CANTON OH 44703 CANTON OH 44705 CANTON OH 44705 CANTON OH 44705 CANTON OH 44708 CANTON OH 44707 CANTON OH 44707 CANTON OH 44708 CANTON OH 44707 CANTON OH 44708 CANTON OH 44708 CANTON OH 44709 CANTON OH 44709 CANTON OH 44709 CANTON OH 44705 CANTON OH 44705	175.34 397.94 43.11 40.58 821.44 268.34 291.41 469.05 153.13 435.34 339.93 299.54 299.54 294.02 279.62 182.85 21.01 104.37 142.29 112.79 165.5 566.84 51.73 44.76 217.21 292.12 226.74 277.15 318.11 110.47 953.18	52.86 153.22 6.66 6.25 119.68 23.23 112.79 79.38 83.07 425.14 112.15 25.87 163.73 291.44 43.72 19.31 100.97 22.5 55.72 71.55 159.86 8.33 6.89 172.66 28.63 22.22 47.03 136.42 19.64 175.79	65.38 177.88 9.18 8.62 145.73 32.05 137.15 102.96 0 0 0 102.84 35.51 0 0 0 102.84 35.51 0 0 0 0 0 0 0 0 0 0 0 0 0	0 0 359.66 0 0 0 0 0 0 0 0 0 0 0 0 0 0 0 0 0 0
816 HIGHLAND RD NE 1360 SCOVILLE AVE SW 1525 49TH ST NW 802 HIGHLAND RD NE-REAR 2116 HARMONT AVE NE 1122 28TH ST NE 2810 BLAIR PL SW 1208 15TH ST NW 2117 HARMON ST NE 6155 SANOALWOOD AVE NE 412 MONROE AVE NE 2120 TUSCARAWAS ST E 194 PERRY DR NW 3019 ENDROW AVE NE 1205 17TH ST NW 1660 GATE HOUSE ST NE 1605 CORRIB AVE NW 2322 INDIANA WAY NE 6028 DRENTA CIR SW 1111 32ND ST NE 308 BELDEN AVE SE 3115 19TH ST NE 2414 PENNINGTON ST NW 1920 CLARENDON AVE NW 640 WERTZ AVE SW 2730 BLAIR PL SW 3714 SHANABRUCK AVE NW 3205 ROYAL AVE NE 2104 17TH ST NE 2104 17TH ST NE 2105 ROYAL AVE NE 2104 17TH ST NE 2018 NICHOLAS PL NW 2612 WINTON PL NW	CANTON OH 44704 CANTON OH 44709 CANTON OH 44709 CANTON OH 44705 CANTON OH 44705 CANTON OH 44705 CANTON OH 44703 CANTON OH 44710 CANTON OH 44703 CANTON OH 44703 CANTON OH 44704 CANTON OH 44704 CANTON OH 44707 CANTON OH 44708 CANTON OH 44703 CANTON OH 44703 CANTON OH 44703 CANTON OH 44703 CANTON OH 44705 CANTON OH 44705 CANTON OH 44707 CANTON OH 44707 CANTON OH 44707 CANTON OH 44707 CANTON OH 44707 CANTON OH 44707 CANTON OH 44705 CANTON OH 44709 CANTON OH 44709 CANTON OH 44705 CANTON OH 44705 CANTON OH 44700 CANTON OH 44705 CANTON OH 44705	175.34 397.94 43.11 40.58 821.44 268.34 291.41 469.05 153.13 435.34 339.93 299.54 294.02 279.62 182.85 21.01 104.37 142.29 112.79 165.5 566.84 51.73 44.76 217.21 292.12 226.74 277.15 318.11 110.47 953.18 120.59	52.86 153.22 6.66 6.25 119.68 23.23 112.79 79.38 83.07 425.14 112.15 25.87 163.73 291.44 43.72 19.31 100.97 22.5 55.72 71.55 159.86 8.33 6.89 172.66 28.63 22.22 47.03 136.42 19.64 175.79 77.5	65.38 177.88 9.18 8.62 145.73 32.05 137.15 102.96 0 0 102.84 35.51 0 0 0 102.84 35.51 0 0 0 0 0 0 0 0 0 0 0 0 0	0 0 0 359.66 0 0 0 0 0 0 0 0 0 0 0 0 0 0 0 0 0 0
816 HIGHLAND RD NE 1360 SCOVILLE AVE SW 1325 49TH ST NW 802 HIGHLAND RD NE-REAR 2116 HARMONT AVE NE 1122 28TH ST NE 2810 BLAIR PL SW 1208 15TH ST NW 2107 HARMON ST NE 6155 SANDALWOOD AVE NE 2127 HARMON ST NE 6155 SANDALWOOD AVE NE 2120 TUSCARAWAS ST E 194 PERRY DR NW 3019 ENDROW AVE NE 1205 17TH ST NW 1660 GATE HOUSE ST NE 1605 CORRIB AVE NW 2322 INDIANA WAY NE 6028 DRENTA CIR SW 1111 32ND ST NE 2014 PENNINGTON ST NW 1920 CLARENDON AVE NW 640 WERTZ AVE SW 2730 BLAIR PL SW 2714 SHANABRUCK AVE NW 3205 ROYAL AVE NE 2104 17TH ST NE 2018 NICHOLAS PL NW 2612 WINTON PL NW 2612 WINTON PL NW 2614 INDIANA WAY NE	CANTON OH 44704 CANTON OH 44705 CANTON OH 44709 CANTON OH 44705 CANTON OH 44705 CANTON OH 44705 CANTON OH 44705 CANTON OH 44703 CANTON OH 44705 CANTON OH 44705 CANTON OH 44704 CANTON OH 44705 CANTON OH 44707 CANTON OH 44708 CANTON OH 44705 CANTON OH 44709 CANTON OH 44709 CANTON OH 44709 CANTON OH 44709 CANTON OH 44709 CANTON OH 44705 CANTON OH 44709 CANTON OH 44705 CANTON OH 44709 CANTON OH 44705 CANTON OH 44709 CANTON OH 44705 CANTON OH 44709 CANTON OH 44709	175.34 397.94 43.11 40.58 811.44 268.34 291.41 469.05 153.13 435.34 339.93 299.54 294.02 279.62 182.85 21.01 104.37 142.29 112.79 165.5 566.84 51.73 44.76 217.21 292.12 226.74 277.15 318.11 110.47 953.18 120.59 1431.44	52.86 153.22 6.66 6.25 119.68 23.23 112.79 79.38 83.07 425.14 112.15 25.87 163.73 291.44 43.72 19.31 100.97 22.5 55.72 71.55 159.86 8.33 6.89 172.66 28.63 22.22 47.03 136.42 19.64 19.64 175.79 77.5 586.59	65.38 177.88 9.18 8.62 145.73 32.05 137.15 102.96 0 0 0 102.84 35.51 0 0 0 0 0 0 0 0 0 0 0 0 0	0 0 3559.66 0 0 0 0 0 0 0 0 0 0 0 0 0 0 0 0 0 0
816 HIGHLAND RD NE 1360 SCOVILLE AVE SW 1325 49TH ST NW 802 HIGHLAND RD NE-REAR 2116 HARMONT AVE NE 1122 28TH ST NE 2810 BLAIR PL SW 1208 15TH ST NW 2117 HARMON ST NE 6155 SANDALWOOD AVE NE 2120 TUSCARAWAS ST E 194 PERRY DR NW 3019 ENDROW AVE NE 1205 17TH ST NW 1660 GATE HOUSE ST NE 1600 GATE HOUSE ST NE 1600 GATE HOUSE ST NE 1600 GATE HOUSE ST NE 1602 BDROW AVE NE 2322 INDLANA WAY NE 6028 DRENTA CIR SW 1111 32ND ST NE 308 BELDEN AVE SE 3115 19TH ST NE 2414 PENNINGTON ST NW 1920 CLARENDON AVE NW 640 WERTZ AVE SW 2730 BLAIR PL SW 3714 SHANABRUCK AVE NW 3205 ROYAL AVE NE 2104 17TH ST NE 2618 NICHOLAS PL NW 2612 WINTON PL NW 2414 (INDIANA WAY NE 2812 RICHMOND AVE NE	CANTON OH 44704 CANTON OH 44709 CANTON OH 44709 CANTON OH 44709 CANTON OH 44705 CANTON OH 44705 CANTON OH 44705 CANTON OH 44710 CANTON OH 44705 CANTON OH 44705 CANTON OH 44707 CANTON OH 44707 CANTON OH 44705 CANTON OH 44709 CANTON OH 44709 CANTON OH 44709 CANTON OH 44705 CANTON OH 44705	175.34 397.94 43.11 40.58 821.44 268.34 291.41 469.05 153.13 435.34 339.93 299.54 294.02 279.62 182.85 21.01 104.37 142.29 112.79 165.5 566.84 51.73 44.76 217.21 292.12 226.74 277.15 318.11 110.47 953.18 120.59 1431.44 346.45	52.86 153.22 6.66 6.25 119.68 23.23 112.79 79.38 83.07 425.14 112.15 25.87 163.73 291.44 43.72 19.31 100.97 22.5 55.72 71.55 159.86 8.33 6.89 172.66 28.63 22.22 47.03 136.42 19.64 175.79 586.59 5.66	65.38 177.88 9.18 8.62 145.73 32.05 137.15 102.96 0 0 0 102.84 35.51 0 0 0 0 0 0 0 0 0 0 0 0 0	0 3559.66 0 0 0 0 0 0 0 0 0 0 0 0 0
816 HIGHLAND RD NE 1360 SCOVILLE AVE SW 1325 49TH ST NW 802 HIGHLAND RD NE-REAR 2116 HARMONT AVE NE 1122 28TH ST NE 2810 BLAIR PL SW 1208 15TH ST NW 2117 HARMON ST NE 6155 SANDALWOOD AVE NE 412 MONROE AVE NE 2120 TUSCARAWAS ST E 194 PERRY DR NW 3019 ENDROW AVE NE 1205 17TH ST NW 1660 GATE HOUSE ST NE 1605 CORRIB AVE NE 2322 INDIANA WAY NE 6028 DRENTA CIR SW 1111 32ND ST NE 308 BELDEN AVE SE 3115 19TH ST NE 2414 PENNINGTON ST NW 1920 CLARENDON AVE NW 2414 HONABRUCK AVE NW 3205 ROYAL AVE NE 2104 17TH ST NE 2618 NICHOLAS PL NW 26112 WINTON PL NW 2612 WINTON PL NW 2612 WINTON PL NW 2614 INDIANA WAY NE 2618 NICHOLAS PL NW 2614 INDIANA WAY NE 2618 NICHOLAS PL NW 2614 INDIANA WAY NE 2618 CHMOND AVE NE	CANTON OH 44704 CANTON OH 44709 CANTON OH 44709 CANTON OH 44704 CANTON OH 44705 CANTON OH 44705 CANTON OH 44705 CANTON OH 44703 CANTON OH 44703 CANTON OH 44705 CANTON OH 44707 CANTON OH 44707 CANTON OH 44705 CANTON OH 44703 CANTON OH 44703 CANTON OH 44703 CANTON OH 44705 CANTON OH 44705 CANTON OH 44705 CANTON OH 44705 CANTON OH 44705 CANTON OH 44706 CANTON OH 44707 CANTON OH 44707 CANTON OH 44707 CANTON OH 44707 CANTON OH 44707 CANTON OH 44707 CANTON OH 44705 CANTON OH 44705	175.34 397.94 43.11 40.58 821.44 268.34 291.41 469.05 153.13 435.34 339.93 299.54 294.02 279.62 182.85 21.01 104.37 142.29 112.79 165.5 566.84 51.73 44.76 217.21 292.12 226.74 277.15 318.11 110.47 953.18 120.59 1431.44 346.45 151.96	52.86 153.22 6.66 6.25 119.68 23.23 112.79 79.38 83.07 425.14 112.15 25.87 163.73 291.44 43.72 19.31 100.97 22.5 55.72 71.55 159.86 8.33 6.89 172.66 28.63 22.22 47.03 136.42 19.64 175.79 77.5 58.65 95.666 102.56	65.38 177.88 9.18 8.62 145.73 32.05 137.15 102.96 0 0 0 102.84 35.51 0 0 0 102.84 35.51 0 0 0 0 0 0 0 0 0 0 0 0 0	0 0 0 359.66 0 0 0 0 0 0 0 0 0 0 0 0 0 0 0 0 0 0
816 HIGHLAND RD NE 1360 SCOVILLE AVE SW 1325 49TH ST NW 802 HIGHLAND RD NE-REAR 2116 HARMONT AVE NE 1122 28TH ST NE 2810 BLAIR PL SW 1208 15TH ST NW 2107 HARMON ST NE 6155 SANDALWOOD AVE NE 2120 TUSCARAWAS ST E 194 PERRY DR NW 3019 ENDROW AVE NE 1205 17TH ST NW 1660 GATE HOUSE ST NE 1600 CARTE HOUSE ST NE 1600 SCORRIB AVE NW 2322 INDLANA WAY NE 6028 DRENTA CIR SW 1111 32ND ST NE 308 BELDEN AVE SE 3115 19TH ST NE 2414 PENNINGTON ST NW 1920 CLARENDON AVE NW 2414 INDIANA WAY NE 2018 KICHOLAS PL NW 3205 ROYAL AVE NE 2104 17TH ST NE 2018 NICHOLAS PL NW 2414 INDIANA WAY NE 2018 NICHOLAS PL NW 2414 INDIANA WAY NE 2018 NICHOLAS PL NW 2414 INDIANA WAY NE 2618 NICHOLAS PL NW	CANTON OH 44704 CANTON OH 44709 CANTON OH 44709 CANTON OH 44709 CANTON OH 44705 CANTON OH 44705 CANTON OH 44705 CANTON OH 44710 CANTON OH 44705 CANTON OH 44705 CANTON OH 44707 CANTON OH 44707 CANTON OH 44705 CANTON OH 44709 CANTON OH 44709 CANTON OH 44709 CANTON OH 44705 CANTON OH 44705	175.34 397.94 43.11 40.58 821.44 268.34 291.41 469.05 153.13 435.34 339.93 299.54 294.02 279.62 182.85 21.01 104.37 142.29 112.79 165.5 566.84 51.73 44.76 217.21 292.12 226.74 277.15 318.11 110.47 953.18 120.59 1431.44 346.45	52.86 153.22 6.66 6.25 119.68 23.23 112.79 79.38 83.07 425.14 112.15 25.87 163.73 291.44 43.72 19.31 100.97 22.5 55.72 71.55 159.86 8.33 6.89 172.66 28.63 22.22 47.03 136.42 19.64 175.79 586.59 5.66	65.38 177.88 9.18 8.62 145.73 32.05 137.15 102.96 0 0 0 102.84 35.51 0 0 0 0 0 0 0 0 0 0 0 0 0	0 3559.66 0 0 0 0 0 0 0 0 0 0 0 0 0
816 HIGHLAND RD NE 1360 SCOVILLE AVE SW 1325 49TH ST NW 802 HIGHLAND RD NE-REAR 2116 HARMONT AVE NE 1122 28TH ST NE 2810 BLAIR PL SW 1208 15TH ST NW 2117 HARMON ST NE 6155 SANDALWOOD AVE NE 412 MONROE AVE NE 2120 TUSCARAWAS ST E 194 PERRY DR NW 3019 ENDROW AVE NE 1205 17TH ST NW 1660 GATE HOUSE ST NE 1605 CORRIB AVE NE 2322 INDIANA WAY NE 6028 DRENTA CIR SW 1111 32ND ST NE 308 BELDEN AVE SE 3115 19TH ST NE 2414 PENNINGTON ST NW 1920 CLARENDON AVE NW 2414 HONIANBRUCK AVE NW 3205 ROYAL AVE NE 2104 17TH ST NE 2618 NICHOLAS PL NW 2612 WINTON PL NW 2612 WINTON PL NW 2414 INDIANA WAY NE 2618 NICHOLAS PL NW 2414 INDIANA WAY NE 2618 CHOMON AVE NE 2104 17TH ST NE 2618 CHOMON AVE NE 2112 WINTON PL NW 2414 INDIANA WAY NE 2412 REAL SCHARDA VE NW 2414 INDIANA WAY NE 2412 REAL SCHARDA VE NW 2414 INDIANA WAY NE 2412 PACKARD AVE NW	CANTON OH 44704 CANTON OH 44709 CANTON OH 44709 CANTON OH 44704 CANTON OH 44705 CANTON OH 44705 CANTON OH 44705 CANTON OH 44703 CANTON OH 44703 CANTON OH 44705 CANTON OH 44707 CANTON OH 44707 CANTON OH 44705 CANTON OH 44703 CANTON OH 44703 CANTON OH 44703 CANTON OH 44705 CANTON OH 44705 CANTON OH 44705 CANTON OH 44705 CANTON OH 44705 CANTON OH 44706 CANTON OH 44707 CANTON OH 44707 CANTON OH 44707 CANTON OH 44707 CANTON OH 44707 CANTON OH 44707 CANTON OH 44705 CANTON OH 44705	175.34 397.94 43.11 40.58 821.44 268.34 291.41 469.05 153.13 435.34 339.93 299.54 294.02 279.62 182.85 21.01 104.37 142.29 112.79 165.5 566.84 51.73 44.76 217.21 292.12 226.74 277.15 318.11 110.47 953.18 120.59 1431.44 346.45 151.96	52.86 153.22 6.66 6.25 119.68 23.23 112.79 79.38 83.07 425.14 112.15 25.87 163.73 291.44 43.72 19.31 100.97 22.5 55.72 71.55 159.86 8.33 6.89 172.66 28.63 22.22 47.03 136.42 19.64 175.79 77.5 58.65 95.666 102.56	65.38 177.88 9.18 8.62 145.73 32.05 137.15 102.96 0 0 0 102.84 35.51 0 0 0 102.84 35.51 0 0 0 0 0 0 0 0 0 0 0 0 0	0 0 0 359.66 0 0 0 0 0 0 0 0 0 0 0 0 0 0 0 0 0 0
816 HIGHLAND RD NE 1360 SCOVILLE AVE SW 1325 49TH ST NW 802 HIGHLAND RD NE-REAR 2116 HARMONT AVE NE 1122 28TH ST NE 2810 BLAIR PL SW 1208 15TH ST NW 2117 HARMON ST NE 6155 SANOALWOOD AVE NE 412 MONROE AVE NE 2120 TUSCARAWAS ST E 194 PERRY DR NW 3019 ENDROW AVE NE 1205 17TH ST NW 1660 GATE HOUSE ST NE 1605 CORRIB AVE NE 1205 17TH ST NE 1605 CORRIB AVE NE 1205 17TH ST NE 308 BELDEN AVE SE 3115 19TH ST NE 2414 PENNINGTON ST NW 1920 CLARENDON AVE NW 1920 CLARENDON ST NW 1920 CLARENDON ST NW 1920 CLARENDON AVE NE 2104 17TH ST NE 2618 NICHOLAS PL NW 2612 WINTON PL NW 2612 WINTON PL NW 2612 RICHMOND AVE NE 2812 RICHMOND AVE NW 321 RICHMOND AVE NW 322 18TH ST NW 321 18TH ST NW	CANTON OH 44704 CANTON OH 44709 CANTON OH 44709 CANTON OH 44705 CANTON OH 44705 CANTON OH 44705 CANTON OH 44705 CANTON OH 44703 CANTON OH 44703 CANTON OH 44703 CANTON OH 44704 CANTON OH 44704 CANTON OH 44707 CANTON OH 44708 CANTON OH 44703 CANTON OH 44703 CANTON OH 44705 CANTON OH 44705 CANTON OH 44705 CANTON OH 44706 CANTON OH 44707 CANTON OH 44708 CANTON OH 44707 CANTON OH 44708 CANTON OH 44708 CANTON OH 44709 CANTON OH 44708 CANTON OH 44709 CANTON OH 44705 CANTON OH 44705	175.34 397.94 43.11 40.58 821.44 268.34 291.41 469.05 153.13 435.34 339.93 299.54 294.02 279.62 182.85 21.01 104.37 142.29 112.79 165.5 566.84 51.73 44.76 217.21 292.12 226.74 277.15 318.11 110.47 953.18 120.59 1431.44 346.45 151.96 43.11	52.86 153.22 6.66 6.25 119.68 23.23 112.79 79.38 83.07 425.14 112.15 25.87 163.73 291.44 43.72 19.31 100.97 22.5 55.72 71.55 159.86 8.33 6.89 172.66 28.63 22.22 47.03 136.42 19.54 175.79 77.5 586.59 5.666 102.55 6.666	65.38 177.88 9.18 8.62 145.73 32.05 137.15 102.96 0 0 102.84 35.51 0 0 0 0 0 0 0 0 0 0 0 0 0	0 0 359.66 0 0 0 0 0 0 0 0 0 0 0 0 0 0 0 0 0 0
816 HIGHLAND RD NE 1360 SCOVILLE AVE SW 1325 49TH ST NW 802 HIGHLAND RD NE-REAR 2116 HARMONT AVE NE 1122 28TH ST NE 2810 BLAIR PL SW 1208 15TH ST NW 2107 HARMON ST NE 6155 SANDALWOOD AVE NE 2120 TUSCARAWAS ST E 134 PERRY DR NW 3019 ENDROW AVE NE 1205 17TH ST NW 1660 GATE HOUSE ST NE 1605 CORRIB AVE NW 2322 INDIANA WAY NE 6028 DRENTA CIR SW 1111 32ND ST NE 2315 19TH ST NE 2414 PENNINGTON ST NW 1920 CLARENDON AVE SW 2730 BLAIR PL SW 3714 SHANABRUCK AVE NW 3205 ROYAL AVE NE 2108 INITH ST NE 2018 INICHOLAS PL NW 2414 INDIANA WAY NE 2618 NICHOLAS PL NW 2414 INDIANA WAY NE 2414 INDIANA WAY NE 2412 RICHMOND AVE NW 2414 INDIANA WAY NE	CANTON OH 44704 CANTON OH 44706 CANTON OH 44709 CANTON OH 44705 CANTON OH 44705 CANTON OH 44705 CANTON OH 44705 CANTON OH 44703 CANTON OH 44705 CANTON OH 44705 CANTON OH 44704 CANTON OH 44707 CANTON OH 44708 CANTON OH 44708 CANTON OH 44708 CANTON OH 44705 CANTON OH 44709 CANTON OH 44709 CANTON OH 44709 CANTON OH 44705 CANTON OH 44703 CANTON OH 44703 CANTON OH 44703 CANTON OH 44703	175.34 397.94 43.11 40.58 821.44 268.34 291.41 469.05 153.13 435.34 339.93 299.54 294.02 279.62 182.85 21.01 104.37 142.29 112.79 165.5 566.84 51.73 44.76 217.21 292.12 226.74 277.15 318.11 110.47 953.18 120.59 1431.44 346.45 151.96 43.11 409.15	52.86 153.22 6.66 6.25 119.68 23.23 112.79 79.38 83.07 425.14 112.15 25.87 163.73 291.44 43.72 19.31 100.97 22.5 55.72 71.55 159.86 8.33 6.89 172.66 28.63 22.22 47.03 136.42 19.64 19.64 175.58 586.59 5.66 102.56 6.66 44.35	65.38 177.88 9.18 8.62 145.73 32.05 137.15 102.96 0 0 0 0 102.84 35.51 0 0 0 0 0 0 0 0 0 0 0 0 0	0 0 0 359.66 0 0 0 0 0 0 0 0 0 0 0 0 0 0 0 0 0 0
816 HIGHLAND RD NE 1360 SCOVILLE AVE SW 1325 49TH ST NW 802 HIGHLAND RD NE-REAR 2116 HARMONT AVE NE 1122 28TH ST NE 2810 BLAIR PL SW 1208 15TH ST NW 2117 HARMON ST NE 6155 SANDALWOOD AVE NE 412 MONROE AVE NE 2120 TUSCARAWAS ST E 194 PERRY DR NW 3019 ENDROW AVE NE 1205 17TH ST NW 1660 GATE HOUSE ST NE 1605 CORRIB AVE NW 2322 INDIANA WAY NE 6028 DRENTA CIR SW 1111 32ND ST NE 308 BELDEN AVE SE 3115 19TH ST NE 2414 PENNINGTON ST NW 1920 CLARENDON AVE NW 3205 ROYAL AVE SW 3714 SHANABRUCK AVE NW 3205 ROYAL AVE NE 2104 17TH ST NE 2618 NICHOLAS PL NW 2612 WINTON PL NW 2612 WINTON PL NW 2612 WINTON PL NW 2612 RICHOND AVE NE 2110 IANA WAY NE 2618 NICHOLAS PL NW 2611 WINTON PL NW 2612 RICHOND AVE NE 2104 17TH ST NE 2618 NICHOLAS PL NW 2612 RICHOND AVE NE 2110 IANA WAY NE 2812 RICHMOND AVE NE 2812 RICHMOND A	CANTON OH 44704 CANTON OH 44709 CANTON OH 44709 CANTON OH 44709 CANTON OH 44705 CANTON OH 44705 CANTON OH 44705 CANTON OH 44703 CANTON OH 44705 CANTON OH 44705 CANTON OH 44707 CANTON OH 44707 CANTON OH 44705 CANTON OH 44703 CANTON OH 44703 CANTON OH 44705 CANTON OH 44705 CANTON OH 44705 CANTON OH 44705 CANTON OH 44705 CANTON OH 44709 CANTON OH 44705 CANTON OH 4470	175.34 397.94 43.11 40.58 821.44 268.34 291.41 469.05 153.13 435.34 339.93 299.54 294.02 279.62 182.85 21.01 104.37 142.29 112.79 165.5 566.84 51.73 44.76 217.21 292.12 226.74 277.15 318.11 110.47 953.18 120.59 1431.44 346.45 151.96 43.11 40.9.15 197.76 360.96	52.86 153.22 6.66 6.25 119.68 23.23 112.79 79.38 83.07 425.14 112.15 25.87 163.73 291.44 43.72 19.31 100.97 22.5 55.72 71.55 159.86 8.33 6.89 172.66 28.63 22.22 47.03 136.42 19.64 175.79 5.8659 5.66 102.55 6.666 44.35 65.42	65.38 177.88 9.18 8.62 145.73 32.05 137.15 102.96 0 0 0 0 102.84 35.51 0 0 0 0 0 0 0 0 0 0 0 0 0	0 3559.66 0 0 0 0 0 0 0 0 0 0 0 0 0
816 HIGHLAND RD NE 1360 SCOVILLE AVE SW 1325 49TH ST NW 802 HIGHLAND RD NE-REAR 2116 HARMONT AVE NE 1122 28TH ST NE 2810 BLAIR PL SW 1208 15TH ST NW 2117 HARMON ST NE 6155 SANDALWOOD AVE NE 412 MONROE AVE NE 2120 TUSCARAWAS ST E 194 PERRY DR NW 3019 ENDROW AVE NE 1205 17TH ST NW 1660 GATE HOUSE ST NE 1605 CORRIB AVE NE 2322 INDIANA WAY NE 6028 DRENTA CIR SW 1111 32ND ST NE 308 BELDEN AVE SE 3115 19TH ST NE 2414 PENNINGTON ST NW 1920 CLARENDON AVE NW 640 WERTZ AVE SW 2730 BLAIR PL SW 3714 SHANABRUCK AVE NW 3205 ROYAL AVE NE 2104 17TH ST NE 2618 NICHOLAS PL NW 2612 WINTON PL NW 2612 WINTON PL NW 2614 INDIANA WAY NE 2618 NICHOLAS PL NW 2614 INDIANA WAY NE 2618 NICHOLAS PL NW 2614 INDIANA WAY NE 2812 RCHMOND AVE NE 4521 PACKARD AVE NW 332 18TH ST NW 1011 SAYLER PL SW 310 18TH ST NW 301 PERRY DR NW	CANTON OH 44704 CANTON OH 44709 CANTON OH 44709 CANTON OH 44705 CANTON OH 44705 CANTON OH 44705 CANTON OH 44705 CANTON OH 44703 CANTON OH 44703 CANTON OH 44705 CANTON OH 44707 CANTON OH 44707 CANTON OH 44705 CANTON OH 44703 CANTON OH 44703 CANTON OH 44705 CANTON OH 4470	175.34 397.94 43.11 40.58 821.44 268.34 291.41 469.05 153.13 435.34 339.93 299.54 294.02 279.62 182.85 21.01 104.37 142.29 112.79 165.5 566.84 51.73 44.76 217.21 292.12 226.74 277.15 318.11 110.47 953.18 120.59 1431.44 346.45 151.96 43.11 409.15 197.76 360.96 19.1	52.86 153.22 6.66 6.25 119.68 23.23 112.79 79.38 83.07 425.14 112.15 25.87 163.73 291.44 43.72 19.31 100.97 22.5 55.72 71.55 159.86 8.33 6.89 172.66 28.63 22.22 47.03 136.42 19.64 175.79 77.5 586.59 5.66 102.56 6.666 44.35 65.42 96.99 17.4	65.38 177.88 9.18 8.62 145.73 32.05 137.15 102.96 0 0 102.84 35.51 0 0 0 102.84 35.51 0 0 0 0 0 0 0 0 0 0 0 0 0	0 0 0 359.66 0 0 0 0 0 0 0 0 0 0 0 0 0 0 0 0 0 0
816 HIGHLAND RD NE 1360 SCOVILLE AVE SW 1325 49TH ST NW 802 HIGHLAND RD NE-REAR 2116 HARMONT AVE NE 1122 28TH ST NE 2810 BLAIR PL SW 1208 15TH ST NW 2117 HARMON ST NE 6155 SANOALWOOD AVE NE 412 MONROE AVE NE 2120 TUSCARAWAS ST E 194 PERRY DR NW 3019 ENDROW AVE NE 1205 17TH ST NW 1660 GATE HOUSE ST NE 1605 CORRIB AVE NE 1205 17TH ST NE 1605 CORRIB AVE NE 1205 17TH ST NE 1605 CORRIB AVE NE 1205 17TH ST NE 308 BELDEN AVE SE 3115 19TH ST NE 2414 PENNINGTON ST NW 1920 CLARENDON AVE NW 2320 BLAIR PL SW 3714 SHANABRUCK AVE NW 3205 ROYAL AVE NE 2618 NICHOLAS PL NW 2612 WINTON PL NW 2614 UNTON PL NW 2614 UNDIANA WAY NE 2618 RICHOLAS PL NW 2612 WINTON PL NW 2614 INDIANA WAY NE 2618 RICHOLAS PL NW 2614 INDIANA WAY NE 2618 RICHOLAS PL NW 2614 INDIANA WAY NE 2612 WINTON PL NW 2614 INDIANA WAY NE 2613 RICHOLAS PL NW 2614 INDIANA WAY NE 2615 RICHOLAS PL NW 2614 INDIANA WAY NE 2615 RICHOLAS PL NW 2614 INDIANA WAY NE 2618 RICHOLAS PL NW 2614 INDIANA WAY NE 2618 RICHOLAS PL NW 2614 INDIANA WAY NE 2615 RICHOLAS PL NW 2614 NICHOLAS PL NW 2614 INDIANA WAY NE 2615 RICHOLAS PL NW 2614 INDIANA WAY NE 2615 RICHOLAS PL NW 2614 INDIANA WAY NE 2617 RICHONDA VE NW 3010 RERY DR NW 3010 RERY DR NW 910 WALNUT AVE NE	CANTON OH 44704 CANTON OH 44709 CANTON OH 44709 CANTON OH 44705 CANTON OH 44705 CANTON OH 44705 CANTON OH 44705 CANTON OH 44703 CANTON OH 44703 CANTON OH 44703 CANTON OH 44704 CANTON OH 44704 CANTON OH 44707 CANTON OH 44703 CANTON OH 44703 CANTON OH 44703 CANTON OH 44705 CANTON OH 44705 CANTON OH 44705 CANTON OH 44705 CANTON OH 44706 CANTON OH 44707 CANTON OH 44707 CANTON OH 44707 CANTON OH 44707 CANTON OH 44707 CANTON OH 44708 CANTON OH 44708 CANTON OH 44708 CANTON OH 44708 CANTON OH 44708 CANTON OH 44709 CANTON OH 44708 CANTON OH 44709 CANTON OH 44705 CANTON OH 44706 CANTON OH 44707 CANTON OH 44707 CANTON OH 44708 CANTON OH 44708	175.34 397.94 43.11 40.58 821.44 268.34 291.41 469.05 153.13 435.34 339.93 299.54 294.02 279.62 182.85 21.01 104.37 142.29 112.79 165.5 566.84 51.73 44.76 217.21 292.12 226.74 277.15 318.11 110.47 953.18 120.59 1431.44 346.45 151.96 43.11 409.15 197.76 360.96 19.1 25	52.86 153.22 6.66 6.25 119.68 23.23 112.79 79.38 83.07 425.14 112.15 25.87 163.73 291.44 43.72 19.31 100.97 22.5 55.72 71.55 159.86 8.33 6.89 172.66 28.63 22.22 47.03 136.42 19.64 175.79 77.5 586.59 5.66 102.56 6.66 44.35 65.42 96.99 17.4 15	65.38 177.88 9.18 8.62 145.73 32.05 137.15 102.96 0 0 102.84 35.51 0 0 0 0 0 0 0 0 0 0 0 0 0	0 0 0 0 359.66 0 0 0 0 0 0 0 0 0 0 0 0 0 0 0 0 0 0
816 HIGHLAND RD NE 1360 SCOVILLE AVE SW 1325 49TH ST NW 802 HIGHLAND RD NE-REAR 2116 HARMONT AVE NE 1122 28TH ST NE 2810 BLAIR PL SW 1208 15TH ST NW 2117 HARMON ST NE 6155 SANDALWOOD AVE NE 412 MONROE AVE NE 2120 TUSCARAWAS ST E 194 PERRY DR NW 3019 ENDROW AVE NE 1205 17TH ST NW 1660 GATE HOUSE ST NE 1605 CORRIB AVE NE 2322 INDIANA WAY NE 6028 DRENTA CIR SW 1111 32ND ST NE 308 BELDEN AVE SE 3115 19TH ST NE 2414 PENNINGTON ST NW 1920 CLARENDON AVE NW 640 WERTZ AVE SW 2730 BLAIR PL SW 3714 SHANABRUCK AVE NW 3205 ROYAL AVE NE 2104 17TH ST NE 2618 NICHOLAS PL NW 2612 WINTON PL NW 2612 WINTON PL NW 2614 INDIANA WAY NE 2618 NICHOLAS PL NW 2614 INDIANA WAY NE 2618 NICHOLAS PL NW 2614 INDIANA WAY NE 2812 RCHMOND AVE NE 4521 PACKARD AVE NW 332 18TH ST NW 1011 SAYLER PL SW 310 18TH ST NW 301 PERRY DR NW	CANTON OH 44704 CANTON OH 44709 CANTON OH 44709 CANTON OH 44705 CANTON OH 44705 CANTON OH 44705 CANTON OH 44705 CANTON OH 44703 CANTON OH 44703 CANTON OH 44705 CANTON OH 44707 CANTON OH 44707 CANTON OH 44705 CANTON OH 44703 CANTON OH 44703 CANTON OH 44705 CANTON OH 4470	175.34 397.94 43.11 40.58 821.44 268.34 291.41 469.05 153.13 435.34 339.93 299.54 294.02 279.62 182.85 21.01 104.37 142.29 112.79 165.5 566.84 51.73 44.76 217.21 292.12 226.74 277.15 318.11 110.47 953.18 120.59 1431.44 346.45 151.96 43.11 409.15 197.76 360.96 19.1	52.86 153.22 6.66 6.25 119.68 23.23 112.79 79.38 83.07 425.14 112.15 25.87 163.73 291.44 43.72 19.31 100.97 22.5 55.72 71.55 159.86 8.33 6.89 172.66 28.63 22.22 47.03 136.42 19.64 175.79 77.5 586.59 5.66 102.56 6.666 44.35 65.42 96.99 17.4	65.38 177.88 9.18 8.62 145.73 32.05 137.15 102.96 0 0 102.84 35.51 0 0 0 102.84 35.51 0 0 0 0 0 0 0 0 0 0 0 0 0	0 0 0 359.66 0 0 0 0 0 0 0 0 0 0 0 0 0 0 0 0 0 0

10472-002	MERLIN PROPERTIES OF STARK COUNTY LTD	2829 VERA PL NW
523-002	MICHAEL CROSTON	601 SAYLER PL SW
37988-002	MICHAEL DOMONKOS	3025 CROYDON DR NW
16103-003	MICHAEL CHADWICK	806 12TH ST NE
51828-002	MICHAEL CINDRIC	1782 SECRETARIAT STINE
24699-002	MICHAEL COLE	2930 ST ELMO AVE NE 3217 FRAZER AVE NW
35524-003 33977-002	MICHAEL EMERICK MICHAEL FAKELIS	2113 31 ST ST NW
12999-002	MICHAEL GALLAGHER	412 VALLEYVIEW AVE NW
23603-001	MICHAEL HENRY	2210 BROWNLEE AVE NE
21858-003	MICHAEL JAMES	1714 OHIO AVE NE
52896-001	MICHAEL JOHN	3015 23RD ST NW
27696-003	MICHAEL KELL	219 14TH ST NW
13974-005	MICHAEL KELL	1815 3RD ST SE
4805-005	MICHAEL KELL	1617 STARK AVE SW
22085-003	MICHAEL KELL	1809 ROOSEVELT AVE NE
12046-003 4387-003	MICHAEL KLINTWORTH MICHAEL KUHNS	119 MILES AVE NW 1801 NAVARRE RD SW-03
4587-005 21494-002	MICHAEL KORNS MICHAEL MOORE	2911 RICHMOND AVE NE
3630-002	MICHAEL SCHNELL	1209 CONCORD AVE SW
21940-004	MICHAEL SWOGGER	1824 ROOT AVE NE
31418-004	MICHAEL YODER	1232 13TH ST NW
5412-001	MICHELE KEMP	1700 HENRY AVE SW
48108-002	MICHELLE RYALS	4434 ORCHARD DALE DR NW
11768-007	MID WEST ACQUISITIONS LLC	511 BEDFORD AVE NW
26820-003	MIKEKELL	413 NEWTON AVE NW
3605-002	MILDRED WALLACE	1015 CONCORD AVE SW
47232-002 25037-002	MILTON KINDELL MITCHELL ROULSTON	2705 WOOD OWL ST NE 2306 COLUMBUS RD NE
39768-002	MONICA REOLFI	3543 PARKRIDGE CIR NW
20936-003	MONIQUE PRIVARA	2235 13TH ST NE
44375-001	MONOGRAM DEVELOPMENT V LTD	2574 EASTON ST NE
26350-001	MONOGRAM DEVELOPMENT V LTD	3030 MARKET AVE N
27788-002	MORGAN HENNING	311 23RD ST NW
39354-004	MORGAN STUART	4001 22ND ST NW
27673-005	MULTI FAMILY PURCHASES LLC	1411 YALE AVE NW
30513-001	NANCY JAMES	1139 15TH ST NW
7545-001	NANCY PREUSSER	1332 MANOR AVE SW
46494-005	NATHAN BAROSS	4804 PARWICH CIR NE 907 16TH ST NE
16827-007 11898-004	NATHAN MILLER NEO HOME BUYERS INC	2711 11TH ST NW
37171-002	NICHOLAS CARPINELLI	2311 BROAD AVE NW
3755-002	NICHOLAS MULLET	1242 SHADYSIDE AVE SW
17737-003	NICKY ACKERMAN	120 25TH ST NE
6045-003	NICOLE STEINER	1315 MARYLAND AVE SW
32769-006	NICOLE WILKS	4433 HARRISON AVE NW
46537-001	NOREEN FOX	1463 JOHN CT SE
10779-001	NORMA BILLMAN	1135 ROSLYN AVE NW
571-001	NORMA MORRIS	715 8TH ST SW
13726-005	NORMA SNOW	922 SHERRICK RD SE 630 WOODLAWN AVE NW
49942-003 19062-007	NORTH COAST GROUP VENTURES INC NORTHEAST CANTON PROPERTIES LLC	1328 MAPLE AVE NE
27207-007	NORTHEAST CANTON PROPERTIES LLC	936 REX AVE NE
32464-003	NORTHWEST CANTON PROPERTIES LLC	920 HARRIET AVE NW
28490-002	NP APARTMENTS LLC	1400 WOODLAND AVE NW
15023-003	N'TORI SMITH	503 THE O JAYS PKWY NE-05
22725-004	0 17 LLC	2105 20TH ST NE
23267-006	OAK TREE REAL ESTATE OHIO LLC	2802 DOROTHY AVE NE
13871-004	OHIO LEGACY RENTALS LLC	1523 SHERRICK RD SE
21534-001	OLLIE ALEXANDER	2339 INDIANA WAY NE
26130-005	ONE EASTON COMPANY LLC	2708 EASTON STINE
20010-001 21302-002	ORA STRAIN ORA STRAIN	2335 3RD ST NE 3821 30TH ST NE
18094-005	PALLADIUM-BROOMWELL HOLDINGS LLC	1521 OLIVE PL NE
20573-004	PALLADIUM-BROOMWELL HOLDINGS LLC	1810 EMERSON PL NE
20580-006	PALLADIUM-BROOMWELL HOLDINGS LLC	739 ROSS AVE NE
21214-006	PALM PROPERTY MANAGEMENT LLC	2233 16TH ST NE
39581-002	PAMELA PIERO	1404 DUNKEITH DR NW
11469-005	PANIMA GROUP LLC	807 BEDFORD AVE NW
32395-002	PARKS & MCDEWS PROPERTIES LLC	706 HARRIET AVE NW
44172-003	PARNELL NAUGHTON PROPERTIES LLC	3725 MIDDLEBRANCH AVE NE
54213-001	PATRICIA SITES	4850 OAKVALE ST SW
27414-001	PATRICIA STILLO	311 16TH ST NE 538 COLUMBUS AVE NW
11503-004 34089-002	PAUL TANSEL PEBBLESTONE PROPERTIES LLC	1608 39TH ST NW
34089-002 42104-004	PEGASUS HOLDINGS LTD	2824 WOODLAWN AVE NW
	PEGASUS HOLDINGS LTD PEGASUS HOLDINGS LTD	2824 WOODLAWN AVE NW
4449-007	PEGGY HENNING	1374 HEISING CT SW
42056-005	PEOPLES CHOICE STORAGE CANTON LLC	2765 MARET ST NE
28826-003	PERRY HOPSON	523 22ND ST NW
32323-002	PETE PANOPOULOS	711 9TH ST NW
18628-001	PHILIP JOHNSON	1721 MAPLE AVE NE
16851-005	PNG REAL ESTATE LTD	1604 MIAMI CT NE
27047-005	PREMIER HOMES INC	926 6TH ST NW

CANTON OH 44708	4,32	0.67	0.92	0
CANTON OH 44707	411.78	84.53	112.16	0
CANTON OH 44718	82.9	79.5	0	0
CANTON OH 44704	122.64	33.3	26.27	0
CANTON OH 44721	256.28	261.72	0	0
CANTON OH 44714	135	69.22	0	C
CANTON OH 44709	235.02	34,17	47.9	0
CANTON OH 44709	205.42	83.18	105.09	0
CANTON OH 44708	338,36	211.68	113.08	0
CANTON OH 44705	90.48	31.65	30,94	0
CANTON OH 44705	374.68	46.28	61.37	0
CANTON OH 44708	134.43	166.89	0	0
CANTON OH 44703	414.35	84.01	101.4	0
CANTON OH 44707	395,42	45.72	59.38	0
CANTON OH 44706	43.11	6,66	9.18	0
CANTON OH 44705	43.11	6.66	9,18	Ċ
CANTON OH 44708	85.46	85.46	0	0
				ő
CANTON OH 44705	232.57	101.81	122.26	
CANTON OH 44705	1099.64	23.25	32.1	0
CANTON OH 44710	55.07	11.84	15.95	0
CANTON OH 44705	354,39	67.24	86.68	0
CANTON OH 44703	197.02	29,24	39.46	0
CANTON OH 44706	301.65	63.06	75,18	0
CANTON OH 44709	18.37	16.67	0	0
CANTON OH 44708	309.32	59,64	50.43	0
CANTON OH 44703	43,11	6.66	9.18	0
CANTON OH 44710	474.48	126.66	145.83	ŏ
CANTON OH 44704	93.93	14.85	19.99	0
CANTON OH 44705	405.71	379,28	0	0
CANTON OH 44718	30.24	28.54	0	0
CANTON OH 44705	300.24	115,64	130.06	0
CANTON OH 44721	120.52	115.98	0	0
CANTON OH 44714	50.6	47.2	0	0
CANTON OH 44709	43.11	6.66	9.18	0
CANTON OH 44708	50.18	49.57	0	0
CANTON OH 44703	49.03	8.93	12.69	ō
				0
CANTON OH 44703	361.02	88.74	108.16	
CANTON OH 44710	54.1	17.4	0	0
CANTON OH 44705	43.11	6,66	9.18	0
CANTON OH 44714	276.33	200.8	239.17	0
CANTON OH 44708	68.11	21,66	19.18	0
CANTON OH 44708	93.89	63.33	0	0
CANTON OH 44710	165.65	48.95	53.82	0
CANTON OH 44714	293.09	91,52	116.4	0
CANTON OH 44710	216.13	74.25	75.54	0
CANTON OH 44709	117.52	73,68	0	0
CANTON OH 44705	142.77	58.76	50.74	ō
				0
CANTON OH 44708	2100	2060	40	
CANTON OH 44707	265.49	44,84	53,64	0
CANTON OH 44707	1417.72	339.67	399.54	0
CANTON OH 44708	19.1	17.4	0	0
CANTON OH 44705	355.91	89.74	106.4	0
CANTON OH 44704	294.66	80,56	82.65	0
CANTON OH 44703	225.68	56.64	66.65	0
CANTON OH 44703	432.94	85.25	101.66	0
CANTON OH 44704	123.77	25.42	34.3	0
CANTON OH 44705	402,59	42.47	57.02	0
CANTON OH 44705	226.48	241.41	0	ő
	301.38			ŏ
CANTON OH 44707		69.2	88.66	
CANTON OH 44705	323.36	50.15	46.73	0
CANTON OH 44721	137.55	75.57	0	0
CANTON OH 44704	1304.43	306.09	400.88	0
CANTON OH 44705	268.54	23.25	32.1	0
CANTON OH 44705	85.46	85.46	0	0
CANTON OH 44704	85.46	85.46	0	0
CANTON OH 44704	85,46	85.46	0	0
CANTON OH 44705	254.2	49.56	65,22	0
CANTON OH 44708	144.29	105.04	0	0
CANTON OH 44708	298.05	62.39	63.99	0
		26.98	25.33	ŏ
CANTON OH 44703	87.25			
CANTON OH 44705	141,17	59.82	0	0
CANTON OH 44706	395.48	64.36	0	0
CANTON OH 44714	336,34	114.46	125.94	0
CANTON OH 44708	493.94	92.17	110.26	277.91
CANTON OH 44709	95.14	25.87	35.51	0
CANTON OH 44708	1455.96	1452.06	0	0
CANTON OH 44708	819	819	0	0
CANTON OH 44706	25	15	10	0
CANTON OH 44705	190.46	190.46	0	0
CANTON OH 44709	364.03	81.34	105.19	0
			84.06	0
CANTON OH 44703	0	77.94		
CANTON OH 44705	112.71	28,71	28.67	0
CANTON OH 44714	295.11	28.39	38.35	0
CANTON OH 44703	565.31	220.54	254.28	0

24758-006	PREMIER HOMES INC	1724 31ST ST NE	CANTON OH 44714	138.69	72.44	0	0
23200-002	PRESTIGE REAL ESTATE INVESTMENT GROUP LLC	2505 WILLOWROW AVE NE	CANTON OH 44705	25	15	10	0
22340-005	PRIME HOLDINGS & MANAGEMENT LLC	2239 22ND ST NE	CANTON OH 44705	444.29	94.46	104.2	0
19926-002	PRINCESS BROWN	428 FREEDOM AVE NE	CANTON OH 44704	243.09	57.45	74.92	0
18730-001	PRISCILLA BARRINO	1614 27TH ST NE	CANTON OH 44714	468.17	117.85	147.97	0
						0	0
40761-003	PRISTINE REAL ESTATE LIMITED LIABILITY	4009 9TH ST NW	CANTON OH 44708	21.01	19.31		
30493-003	PRISTINE REAL ESTATE LLC	1130 AUBURN PL NW	CANTON OH 44703	205.88	23,25	32.1	0
30127-002	PRISTINE REAL ESTATE LLP	1328 18TH ST NW	CANTON OH 44703	230,17	44.64	40.43	0
					107.01	0	0
7363-003	PRISTINE REAL ESTATE LLP	1224 PERRY DR SW	CANTON OH 44710	118.91			-
53166-002	PROGRESSIVE HOUSING SOLUTIONS CORPORATION	3742 MARTINDALE RD NE	CANTON OH 44714	13.57	13.14	0	0
54508-002	PROPERTY 31 LLC	2467 DELAWARE AVE SW	CANTON OH 44706	177.05	87.04	D	0
	QUEST INNOVATIONS LLC			44.76	6.89	9.73	0
18054-005	• • • • • • • • • • • • • • • • • • • •	1613 16TH ST NE	CANTON OH 44705				-
22512-003	RACHEL KING	2014 25TH ST NE	CANTON OH 44705	548,12	121.65	134.7	278.17
2278-004	RACHEL MILLER	2218 10TH ST 5W	CANTON OH 44706	6.75	1.04	1.47	0
		123 32ND ST NE	CANTON OH 44714	238.22	133.12	0	0
24450-002	RAFE LAZAR						
9095-002	RAMON MASSIE	5867 DRENTA CIR SW	NAVARRE OH 44662	160.48	89,93	0	0
2675-004	RANDY BENEDICT	1201 CLARENDON AVE SW	CANTON OH 44710	528.79	135.48	165.01	0
21374-001	RANDY BENTLEY	2822 GILBERT AVE NE	CANTON OH 44705	425,27	53.31	70.79	0
21078-003	RANDY TURNER	1453 EASTVIEW AVE NE	CANTON OH 44705	230.88	29.64	30.43	0
6420-002	RAY BERTRAM	1387 IVYDALE AVE SW	CANTON OH 44710	529,83	114.21	141.33	0
16602-001	RAY FLEISHOUR	1211 SHERLOCK PL NE	CANTON OH 44705	94.05	14.65	20.43	0
1806-003	RAYMOND MAYNARD	248 SMITH AVE SW	CANTON OH 44706	60.36	10.01	12.85	0
47977-002	RAYMOND CAMPBELL TRUSTEE	5601 THUNDERBIRD CIR NW	CANTON OH 44721	184.21	119.3	0	0
29049-002	RAYMOND VANCE	1300 21ST ST NW	CANTON OH 44709	496.55	93.02	110.89	279,42
28523-006	RAYNARD CORR	1243 WOODLAND AVE NW	CANTON OH 44703	808.17	300.94	350.41	0
2400-002	READY RENTALS LLC	923 SMITH AVE SW	CANTON OH 44706	357.31	50.67	64.59	0
		3122 13TH ST SW	CANTON OH 44710	563.99	177.82	196.97	0
6051-006	REAL ESTATE SERVICES INTERNATIONAL LLC						
19394-002	REBECCA BROYLES	1744 2ND ST NE	CANTON OH 44704	919.3	590,49	98.43	0
4080-002	REBECCA LOWERY	1033 LINWOOD AVE SW	CANTON OH 44710	78.34	12.06	16.64	0
							Ō
52354-007	REBECCA WYETH	903 LIPPERT RD NE	CANTON OH 44704	107.52	37,22	37.94	
16980-002	REBIRTH PROPERTIES LLC	916 MILFORD ST NE	CANTON OH 44714	19.1	17.4	0	0
15715-004	RED LINE UNLIMITED LLC	1019 SYLVAN CT NE	CANTON OH 44705	735.19	201.35	230.28	338.26
52366-002	REMEL MOORE	926 11TH ST NW	CANTON OH 44703	312.19	119.51	141,26	0
1828-001	RENO MASON TRUSTEE	212 RAYMONT CT SW	CANTON OH 44706	465.89	89.29	115.94	0
5077-002	RHONDA WEST	1503 CLARENDON AVE SW	CANTON OH 44706	393.54	56,36	72.71	0
43873-003	RICHARD HAMILTON	801 12TH ST NW-B	CANTON OH 44703	5.88	1.07	1.55	o
30474-003	RICHARD HART SR	1309 15TH ST NW	CANTON OH 44703	389,35	96.58	117.96	0
		1027 SPRING AVE NE	CANTON OH 44704	348.37	67.52	78,86	0
15981-005	RICHARD JENNINGS						
28520-005	RICHARD JENNINGS	1261 WOODLAND AVE NW	CANTON OH 44703	61.42	19.52	23.93	C
275-002	RICHARD MIDAY	319 6TH ST SW	CANTON OH 44707	570.76	242.94	300.55	0
				181.79	106.57	0	0
19946-002	RICHARD OLIVER	215 DANE AVE NE	CANTON OH 44704				
39360-003	RICHARD OLIVER	3924 22ND ST NW	CANTON OH 44708	122,52	84.95	0	0
39298-007	RINO CONSTRUCTION LLC	1906 LAKESIDE AVE NW	CANTON OH 44708	42.02	38,62	0	C
				113.84	20.17	26.34	0
35834-004	RITER REMODELING LLC	238 31ST ST NW	CANTON OH 44709				
28156-005	RIYA INVESTMENTS INC	1604 YALE AVE NW	CANTON OH 44703	250.64	41,5	38,33	0
20905-007	RLA LLC	2323 WINFIELD WAY NE	CANTON OH 44705	398.55	89.67	87.55	0
22107-007	ROBBIE'S RENTALS & RENOVATIONS LLC	1804 HARRISBURG RD NE	CANTON OH 44705	574.79	83,12	102.64	0
14327-002	ROBERT COLLIER	216 TYLER AVE SE	CANTON OH 44707	243.65	35,82	38.46	C
14328-002	ROBERT COLLIER	220 TYLER AVE SE	CANTON OH 44707	185,54	29.15	29.28	0
							0
41178-003	ROBERT COX	1939 51ST ST NE	CANTON OH 44705	335.73	143	174.31	
10638-003	ROBERT CROSS	1137 BROAD AVE NW	CANTON OH 44708	462.19	104.33	128.29	0
3315-004	ROBERT EDWARDS SR	712 SHADYSIDE AVE SW	CANTON OH 44710	6.65	1,42	1,97	0
						0	ō
12735-002	ROBERT GREGORY	146 CAYUGA AVE NW	CANTON OH 44708	268.7	253.4		
34264-002	ROBERT LESSAK	3809 FRAZER AVE NW	CANTON OH 44709	551.91	175.71	205.89	0
23312-004	ROBERT MCCAULEY	2662 19TH ST NE	CANTON OH 44705	1032.75	339.04	402.97	277.14
							0
20704-002	ROBERT NEFF	1817 BERGER PL NE	CANTON OH 44705	672.04	82.02	104.57	
40129-002	ROBERT STOICA	840 47TH ST NW	CANTON OH 44709	193.14	0	67.39	0
11353-004	ROBERT THOMPSON	2346 11TH ST NW	CANTON OH 44708	239,37	37.2	51.42	0
			CANTON OH 44706	141.91	34.85	44.84	0
5046-003	ROBERT THOMPSON	1521 ALDEN AVE SW					
21888-004	ROBIN MAYLE	1739 EDWARDS AVE NE	CANTON OH 44705	985.34	375.01	424.71	0
1577-004	ROBYN FARRIS	803 AKIN CT SW	CANTON OH 44706	355,15	57.32	66.67	0
		1302 14TH ST NW	CANTON OH 44703	74.12	20.72	26.13	0
30903-001	ROCIO GUERRA						
14344-004	RODNEY KIMBROUGH	2054 HARVEY PL SE	CANTON OH 44707	392.51	69,45	70.12	0
30875-002	RODNEY WASHINGTON	1126 14TH ST NW	CANTON OH 44703	41.39	6.38	8.8	0
							0
16570-001	ROGER FLADING	1441 STRUBLE AVE NE	CANTON OH 44705	12,7	5.92	6.78	
30239-001	ROGER GRAHAM	1318 17TH ST NW	CANTON OH 44703	43.11	6.66	9.18	0
18874-001	ROGER WITMER	1528 20TH ST NE	CANTON OH 44714	277.23	75.63	85.19	0
							ŏ
24745-002	RONALD BROWN	1618 31ST ST NE	CANTON OH 44714	240.07	99,79	0	
13830-002	RONALD CLAYBOURNE	1612 11TH ST SE	CANTON OH 44707	305.6	36.68	49.22	0
53878-001	RONALD GUY JR	2446 EASTON ST NE	CANTON OH 44721	146.82	83.07	0	0
19864-001	RONALD HENTSCH II	2236 3RD ST NE	CANTON OH 44704	181.86	75.74	91.94	0
25255-002	RONDA ECKERT	3830 ENNIS CIR NE	CANTON OH 44705	482.79	193.57	0	0
22474-002	RONNIE WILSON	2127 24TH ST NE	CANTON OH 44705	358.05	67,43	69,11	0
21095-001	ROSE MORTON	2445 WINFIELD WAY NE	CANTON OH 44705	1627.79	659.58	813.2	0
19022-005	ROSE NERSESIAN	2218 MAPLE AVE NE	CANTON OH 44714	88.73	31.68	31.34	0
				23.99	22.29	0	0
13135-001	ROSEANN WOLF	4956 3RD ST NW	CANTON OH 44708				
25537-005	ROSIA KOLBS	2703 BRUSH PL NE	CANTON OH 44705	124.37	53.31	0	0
5881-001	ROSS CRADDOCK	1652 MARKET AVE S	CANTON OH 44707	658.93	113,94	137,55	0
							0
2237-001	RUTH ANN SPRINGER	2427 9TH ST SW	CANTON OH 44710	326.81	63.34	74.27	
9563-001	RUTH HALBOUTY	4131 GRAND DR NW	CANTON OH 44708	43,11	6.66	9.18	0
12459-001	RUTH LAB	4505 EMMA PL NW	CANTON OH 44708	19.1	17.4	0	0
32321-008	RYAN BAIR	800 9TH ST NW	CANTON OH 44703	187.87	49.45	47.97	0
25507-002	RYAN BERRY	3231 REGENT AVE NE	CANTON OH 44705	280.1	197.73	0	0
31026-006	RYAN ROGERS	1625 FULTON RD NW	CANTON OH 44703	673.87	67.53	71.85	0
21020-000		2020 / OCTOH ND MAY		0.0.07		. 2.00	~

00000 00F	
28592-005	RYAN SAVAGE
27046-005	RYAN WILSON
12295-004	SALLY RADANOVICH
25732-006 17352-001	SAMANTHA SHORTLAND SAMUEL CHAVERS
9993-004	SAMUEL FAYKUS
3165-004	SAMUEL MILLER
5254-007	SAMUEL TABI TANYI MBIANYOR
2450-004	SANDIPKUMAR PATEL
2852-003	SANDIPKUMAR PATEL
35991-003	SANDRA HOWARD SAPRINA ALLEN TTEE
16288-003 10454-003	SAPRINA ALLEN TTEE SARA PATRICK- RAMPEY
7108-001	SARAH AMSTUTZ
27888-004	SARAH TAYLOR-PECK
22752-001	SARAH THOMPSON
52181-003	SAVANNAH YACKLIN
3852-004	SCHON SCOTT
30508-005 6428-007	SCOTT GIAMMARCO SCOTT HOTCHKISS
41934-003	SEAN EDWARDS
33704-002	SEAN ULIK
21045-003	SETHDON DREXLER
41791-002	SHAELYN BROWN
4923-004	SHANE MATEER
33085-006	SHANE RICHARDSON SHANNON FOREHOPE
30534-004 32290-002	SHAUN PRICE
10468-002	SHAWN MCCREA
39073-002	SHAYNE ROWLANDS
2380-003	SHEFFIELD 18 LLC
3962-002	SHEILA BILLMAN
24349-004	SHELLY BROWN
19751-002 6331-003	SHELLY SPAHR SHELLY TUMLINSON
10153-003	SHERICE RIVERS
5373-002	SHIRLEY OSBORNE
1149-001	SHIRLEY PRICE-BARGER
9052-001	SHIRLEY SMITH
31221-003	SILVER HAMMER INVESTMENTS LLC
14223-003	SIMON CAMPBELL
41546-003 18168-002	SIRRAH PROPERTIES SKYLER MCCULLY
5423-001	SLOVAK HOME CLUB
8153-002	SMB INVESTMENTS LLC
50196-005	SNAVE PROPERTIES LLC
46804-001	SONYA CUTLER
39588-002 2896-007	SORA LAND COMPANY LLC
39588-002 2896-007 48817-002	SOUTHWEST CANTON PROPERTIES LLC
2896-007	SOUTHWEST CANTON PROPERTIES LLC
2896-007 48817-002	SOUTHWEST CANTON PROPERTIES LLC STACIE WHITACRE STACY DALTON STACY FAIRHURST
2896-007 48817-002 19146-002 28715-001 21013-004	SOUTHWEST CANTON PROPERTIES LLC STACIE WHITACRE STACY DALTON STACY FAIRHURST STARK COUNTY HOMES LLC
2896-007 48817-002 19146-002 28715-001 21013-004 24220-001	SOUTHWEST CANTON PROPERTIES LLC STACIE WHITACRE STACY DALTON STACY FAIRHURST STARK COUNTY HOMES LLC STARK METRO HSG AUTH
2896-007 48817-002 19146-002 28715-001 21013-004 24220-001 24246-003	SOUTHWEST CANTON PROPERTIES LLC STACIE WHITACRE STACY DALTON STACY FAIRHURST STARK COUNTY HOMES LLC STARK METRO HSG AUTH STARK RENTALS LLC
2896-007 48817-002 19146-002 28715-001 21013-004 24220-001 24246-003 25517-001	SOUTHWEST CANTON PROPERTIES LLC STACIE WHITACRE STACY DALTON STACY FAIRHURST STARK COUNTY HOMES LLC STARK METRO HSG AUTH STARK RENTALS LLC STELLA PHILABAUM
2896-007 48817-002 19146-002 28715-001 21013-004 24220-001 24246-003	SOUTHWEST CANTON PROPERTIES LLC STACIE WHITACRE STACY DALTON STACY FAIRHURST STARK COUNTY HOMES LLC STARK METRO HSG AUTH STARK RENTALS LLC
2896-007 48617-002 19146-002 28715-001 21013-004 24220-001 24246-003 25517-001 11214-007 17002-004 12870-003	SOUTHWEST CANTON PROPERTIES LLC STACIE WHITACRE STACY DALTON STACY DALTON STARK COUNTY HOMES LLC STARK METRO HSG AUTH STARK RENTALS LLC STELLA PHILABAUM STEPHANIE BENJAMIN STEPHANIE DIEKMANN STEPHANIE DIEKMANN STEPHANIE HEATHER
2896-007 48617-002 19146-002 28715-001 21013-004 24220-001 24246-003 25517-001 11214-007 17002-004 12870-003 38085-002	SOUTHWEST CANTON PROPERTIES LLC STACIE WHITACRE STACY DALTON STACY DALTON STARK COUNTY HOMES LLC STARK METRO HSG AUTH STARK RENTALS LLC STELLA PHILABAUM STEPHANIE BENJAMIN STEPHANIE DIEKMANN STEPHANIE DIEKMANN STEPHANIE HEATHER STEPHEN ALBERT
2896-007 48817-002 19146-002 28715-001 21013-004 24220-001 24246-003 25517-001 11214-007 17002-004 12870-003 38085-002 7148-001	SOUTHWEST CANTON PROPERTIES LLC STACIE WHITACRE STACY DALTON STACY DALTON STACY FAIRHURST STARK COUNTY HOMES LLC STARK METRO HSG AUTH STARK RENTALS LLC STELLA PHILABAUM STEPHANIE DIEKMANN STEPHANIE DIEKMANN STEPHANIE HEATHER STEPHEN ALBERT STEPHEN ATKINSON
2896-007 48617-002 19146-002 28715-001 21013-004 24220-001 24246-003 25517-001 11214-007 17002-004 12870-003 38085-002	SOUTHWEST CANTON PROPERTIES LLC STACIE WHITACRE STACY DALTON STACY DALTON STARK COUNTY HOMES LLC STARK METRO HSG AUTH STARK RENTALS LLC STELLA PHILABAUM STEPHANIE BENJAMIN STEPHANIE DIEKMANN STEPHANIE DIEKMANN STEPHANIE HEATHER STEPHEN ALBERT
2896-007 48817-002 19146-002 28715-001 21013-004 24220-001 24246-003 25517-001 11214-007 17002-004 12870-003 38085-002 7148-001 28178-007	SOUTHWEST CANTON PROPERTIES LLC STACIE WHITACRE STACY DALTON STACY DALTON STACY FAIRHURST STARK COUNTY HOMES LLC STARK METRO HSG AUTH STARK RENTALS LLC STELLA PHILABAUM STEPHANIE DIEKMANN STEPHANIE DIEKMANN STEPHANIE DIEKMANN STEPHANIE HEATHER STEPHEN ALBERT STEPHEN ALBERT STEPHEN ATKINSON
2896-007 48817-002 19146-002 28715-001 21013-004 24220-001 24246-003 25517-001 11214-007 17002-004 12870-003 38085-002 7148-001 28178-007 16903-003	SOUTHWEST CANTON PROPERTIES LLC STACIE WHITACRE STACY DALTON STACY DALTON STARK COUNTY HOMES LLC STARK METRO HSG AUTH STARK RENTALS LLC STELLA PHILABAUM STEPHANIE BENJAMIN STEPHANIE DENJAMIN STEPHANIE DIEKMANN STEPHANIE HEATHER STEPHEN ALBERT STEPHEN ALBERT STEPHEN CHEUVRONT STEPHEN CHEUVRONT STEPHEN ESWAY
2896-007 48817-002 19146-002 28715-001 21013-004 24220-001 24246-003 25517-001 11214-007 17002-004 12870-003 38085-002 7148-001 28178-007 16902-004 31995-002 19267-005	SOUTHWEST CANTON PROPERTIES LLC STACIE WHITACRE STACY DALTON STACY DALTON STACY FAIRHURST STARK COUNTY HOMES LLC STARK METRO HSG AUTH STARK RENTALS LLC STELLA PHILABAUM STEPHANIE BENJAMIN STEPHANIE BENJAMIN STEPHANIE DIEKMANN STEPHANIE HEATHER STEPHEN ALBERT STEPHEN ALBERT STEPHEN ALBERT STEPHEN SWAY STEPHEN ESWAY STEPHEN FILLIEZ STEPHEN FILLIEZ
2896-007 48617-002 19146-002 28715-001 21013-004 24220-001 24246-003 25517-001 11214-007 17002-004 12870-003 38085-002 7148-001 28178-001 28178-001 28178-001 31995-002 30669-002	SOUTHWEST CANTON PROPERTIES LLC STACIE WHITACRE STACY DALTON STACY FAIRHURST STARK COUNTY HOMES LLC STARK METRO HSG AUTH STARK RENTALS LLC STELLA PHILABAUM STEPHANIE BENJAMIN STEPHANIE DENJAMIN STEPHANIE DIEKMANN STEPHANIE HEATHER STEPHEN ALBERT STEPHEN ALBERT STEPHEN ALBERT STEPHEN CHEUVRONT STEPHEN CHEUVRONT STEPHEN FILLIEZ STEPHEN FILLIEZ STEPHEN FILLIEZ
2896-007 48817-002 19146-002 28715-001 24220-001 24246-003 25517-001 11214-007 17002-004 12870-003 38085-002 7148-001 28178-007 16903-003 16902-004 31995-002 19267-005 30668-002 31790-005	SOUTHWEST CANTON PROPERTIES LLC STACIE WHITACRE STACY DALTON STACY DALTON STARK COUNTY HOMES LLC STARK METRO HSG AUTH STARK RENTALS LLC STELLA PHILABAUM STEPHANIE DIEKMANN STEPHANIE DIEKMANN STEPHEN BENJAMIN STEPHEN ALBERT STEPHEN ALBERT STEPHEN CHEUVRONT STEPHEN CHEUVRONT STEPHEN CHEUVRONT STEPHEN FILLIEZ STEPHEN FILLIEZ STEPHEN FILLIEZ
2896-007 48817-002 19146-002 28715-001 24220-001 24220-001 24246-003 25517-001 11214-007 17002-004 12876-003 38085-002 7148-001 28178-007 16903-003 16902-004 31995-002 30669-002 31790-005 5147-004	SOUTHWEST CANTON PROPERTIES LLC STACIE WHITACRE STACY DALTON STACY FAIRHURST STARK COUNTY HOMES LLC STARK METRO HSG AUTH STARK RENTALS LLC STELLA PHILABAUM STEPHANIE BENJAMIN STEPHANIE DENJAMIN STEPHANIE DIEKMANN STEPHANIE HEATHER STEPHEN ALBERT STEPHEN ALBERT STEPHEN ALBERT STEPHEN CHEUVRONT STEPHEN CHEUVRONT STEPHEN FILLIEZ STEPHEN FILLIEZ STEPHEN FILLIEZ
2896-007 48817-002 19146-002 28715-001 24220-001 24246-003 25517-001 11214-007 17002-004 12870-003 38085-002 7148-001 28178-007 16903-003 16902-004 31995-002 19267-005 30668-002 31790-005	SOUTHWEST CANTON PROPERTIES LLC STACIE WHITACRE STACY DALTON STACY DALTON STARK COUNTY HOMES LLC STARK METRO HSG AUTH STARK COUNTY HOMES LLC STELA PHILABAUM STEPHANIE DIEKMANN STEPHANIE DIEKMANN STEPHANIE DIEKMANN STEPHANIE DIEKMANN STEPHEN ALBERT STEPHEN ALBERT STEPHEN ATKINSON STEPHEN ALBERT STEPHEN SWAY STEPHEN FILLIEZ STEPHEN FILLIEZ STEPHEN FILLIEZ STEPHEN FILLIEZ
2896-007 48817-002 19146-002 28715-001 21013-004 24220-001 24246-003 25517-001 11214-007 17002-004 12870-003 38085-002 7148-001 28178-007 16903-003 16902-004 31995-002 31790-005 5147-004 6659-004 6699-001 16482-005	SOUTHWEST CANTON PROPERTIES LLC STACIE WHITACRE STACY DALTON STACY FAIRHURST STARK COUNTY HOMES LLC STARK METRO HSG AUTH STARK RENTAIS LLC STELLA PHILABAUM STEPHANIE DERUJAWIN STEPHANIE DIEKMANN STEPHANIE DIEKMANN STEPHEN ERUJAWIN STEPHEN ALBERT STEPHEN ALBERT STEPHEN ALBERT STEPHEN CHEUVRONT STEPHEN CHEUVRONT STEPHEN FILLIEZ STEPHEN FILLIEZ
2896-007 48817-002 19146-002 28715-001 24220-001 24246-003 25517-001 11214-007 17002-004 12870-003 38085-002 7148-001 16903-003 16902-004 31995-002 19267-005 5147-004 6652-004 6990-001 16482-005	SOUTHWEST CANTON PROPERTIES LLC STACIE WHITACRE STACY DALTON STACY DALTON STARK COUNTY HOMES LLC STARK METRO HSG AUTH STARK COUNTY HOMES LLC STARK METRO HSG AUTH STARK RENTALS LLC STELLA PHILABAUM STEPHANIE DEKMANN STEPHANIE DEKMANN STEPHANIE DEKMANN STEPHEN ALBERT STEPHEN ALBERT STEPHEN ALBERT STEPHEN CHEUVRONT STEPHEN CHEUVRONT STEPHEN CHEUVRONT STEPHEN FILLIEZ STEPHEN MUTO STEPHEN MUTO STEPHEN MUTO
2896-007 48817-002 19146-002 28715-001 24220-001 24220-001 24246-003 25517-001 11214-007 17002-004 12870-003 38085-002 7148-001 28178-007 16903-003 16902-004 31995-002 30669-002 31790-005 5147-004 6652-004 6652-004 6652-004 6652-004 6652-004 6652-004	SOUTHWEST CANTON PROPERTIES LLC STACIE WHITACRE STACY DALTON STACY DALTON STARK COUNTY HOMES LLC STARK METRO HSG AUTH STARK RENTALS LLC STELLA PHILABAUM STEPHANIE DIEKMANN STEPHANIE DIEKMANN STEPHANIE DIEKMANN STEPHEN EDIEKMANN STEPHEN ALBERT STEPHEN ALBERT STEPHEN ALBERT STEPHEN ATKINSON STEPHEN FILLIEZ STEPHEN MAGGIORE STEPHEN MITO STEPHEN PHILIPPI STEPHEN FILLIEPI
2896-007 48817-002 19146-002 28715-001 21013-004 24220-001 24220-001 24246-003 25517-001 11214-007 17002-004 12870-003 38085-002 7148-001 28178-007 16903-003 316902-004 31995-002 31790-005 3147000 31470000 3147000000000000000000000000000000000000	SOUTHWEST CANTON PROPERTIES LLC STACIE WHITACRE STACY DALTON STACY DALTON STARK COUNTY HOMES LLC STARK METRO HSG AUTH STARK RENTALS LLC STELA PHILABAUM STEPHANIE BENJAMIN STEPHANIE BENJAMIN STEPHANIE DIEKMANN STEPHANIE DIEKMANN STEPHEN EILEATHER STEPHEN ALBERT STEPHEN ALBERT STEPHEN ALBERT STEPHEN ALBERT STEPHEN SWAY STEPHEN FILLIEZ STEPHEN FILLIEZ STEPHEN FILLIEZ STEPHEN FILLIEZ STEPHEN FILLIEZ STEPHEN FILLIEZ STEPHEN FILLIEZ STEPHEN FILLIEZ STEPHEN FILLIEZ STEPHEN MAGGIORE STEPHEN MUTO STEPHEN PHILIPI STEPHEN MUTO STEPHEN KING STEVE SOLINSKI
2896-007 48817-002 19146-002 28715-001 24220-001 24220-001 24246-003 25517-001 11214-007 17002-004 12870-003 38085-002 7148-001 28178-007 16903-003 16902-004 31995-002 30669-002 31790-005 5147-004 6652-004 6652-004 6652-004 6652-004 6652-004 6652-004	SOUTHWEST CANTON PROPERTIES LLC STACIE WHITACRE STACY DALTON STACY DALTON STARK COUNTY HOMES LLC STARK METRO HSG AUTH STARK RENTALS LLC STELLA PHILABAUM STEPHANIE DIEKMANN STEPHANIE DIEKMANN STEPHANIE DIEKMANN STEPHEN EDIEKMANN STEPHEN ALBERT STEPHEN ALBERT STEPHEN ALBERT STEPHEN ATKINSON STEPHEN FILLIEZ STEPHEN MAGGIORE STEPHEN MITO STEPHEN PHILIPPI
2896-007 48817-002 19146-002 28715-001 24245-003 25517-001 11214-007 11202-004 12870-003 38085-002 7148-001 28178-007 16903-003 16902-004 31995-002 31296-005 5147-004 6652-004 6652-004 6652-004 6652-004 6652-004 6652-004 6652-004 6652-004 6652-004 6652-004 6652-004 6652-004 6652-004 6652-004 6652-004 6652-004 6652-004 6652-004 6652-004 6590-001 16482-006 44631-002 2474-003 3813-002 34225-004	SOUTHWEST CANTON PROPERTIES LLC STACIE WHITACRE STACY DALTON STACY FAIRHURST STARK COUNTY HOMES LLC STARK METRO HSG AUTH STARK RENTAIS LLC STELLA PHILABAUM STEPHANIE BENJAMIN STEPHANIE BENJAMIN STEPHANIE DIEKMANN STEPHEN EBENJAMIN STEPHEN ALBERT STEPHEN ALBERT STEPHEN ALBERT STEPHEN ALBERT STEPHEN ALBERT STEPHEN ALBERT STEPHEN ALBERT STEPHEN ALBERT STEPHEN FILLIEZ STEPHEN MAGGIORE STEPHEN MAGGIORE STEPHEN MILT STEPHEN STEPHEN S
2896-007 48817-002 19146-002 28715-001 24220-001 24220-001 24246-003 25517-001 11214-007 17002-004 12870-003 38085-002 7148-001 28178-007 16903-003 16902-004 31995-002 31790-005 5147-004 6652-	SOUTHWEST CANTON PROPERTIES LLC STACIE WHITACRE STACY DALTON STACY DALTON STARK COUNTY HOMES LLC STARK METRO HSG AUTH STARK RENTALS LLC STELA PHILABAUM STEPHANIE DIEKMANN STEPHANIE DIEKMANN STEPHANIE DIEKMANN STEPHEN EDIEKMANN STEPHEN ALBERT STEPHEN ALBERT STEPHEN ALBERT STEPHEN ALBERT STEPHEN SWAY STEPHEN FILLIEZ STEPHEN PHILLIEZ STEPHEN PHILLIEZ STEPHEN PHILLIEZ STEPHEN PHILLIEZ STEPHEN MAGGIORE STEPHEN PHILLIEZ STEPHEN MAGGIORE STEPHEN PHILLIEZ STEPHEN PHILLIEZ
2896-007 48617-002 19146-002 28715-001 24245-003 25517-001 121214-007 17002-004 12870-003 38085-002 7148-001 28178-007 16903-003 16902-004 31995-002 31795-002 31790-005 5147-004 6652-004 6990-001 16482-006 44631-002 2474-003 1813-002 34225-004 23074-008 24794-002 34744-002 31737-004	SOUTHWEST CANTON PROPERTIES LLC STACIE WHITACRE STACY DALTON STACY FAIRHURST STARK COUNTY HOMES LLC STARK METRO HSG AUTH STARK RENTAIS LLC STERLA PHILABAUM STEPHANIE BENJAMIN STEPHANIE DENJAMIN STEPHANIE DIEKMANN STEPHANIE HEATHER STEPHEN ALBERT STEPHEN ALBERT STEPHEN ALBERT STEPHEN ALBERT STEPHEN ALBERT STEPHEN FILLIEZ STEPHEN MAGGIORE STEVEN MAGGIORE STEVEN DALTON STEVEN DALTON STEVEN MATHEWSON
2896-007 48817-002 19146-002 28715-001 24245-003 25517-001 11214-007 17002-004 12870-003 38085-002 7148-001 28178-007 16903-003 16902-004 31995-002 31790-005 5147-004 6659-001 16482-004 6659-001 16482-004 6659-001 16482-004 24744-002 24744-002 24744-002 34724-004 24794-002 34734-004 21187-004 21187-004	SOUTHWEST CANTON PROPERTIES LLC STACIE WHITACRE STACY DALTON STARK COUNTY HOMES LLC STARK COUNTY HOMES LLC STARK METRO HSG AUTH STARK RENTAIS LLC STELLA PHILABAUM STEPHANIE DIEKMANN STEPHANIE DIEKMANN STEPHANIE DIEKMANN STEPHEN ERJUAWIN STEPHEN ALBERT STEPHEN ALBERT STEPHEN ALBERT STEPHEN ALBERT STEPHEN ALBERT STEPHEN ALBERT STEPHEN CHEUVRONT STEPHEN FILLIEZ STEPHEN MAGGIORE STEVEN MATHEWSON STEVEN MATHEWSON
2896-007 48817-002 19146-002 28715-001 24220-001 24246-003 25517-001 11214-007 17002-004 12870-003 38085-002 7148-001 16903-003 16902-004 31995-002 31790-005 5147-004 6652-004 6990-001 16482-006 44631-002 2474-003 1813-002 34225-004 23074-008 24794-002 34737-004 21187-004 30358-004	SOUTHWEST CANTON PROPERTIES LLC STACIE WHITACRE STACY DALTON STACY FAIRHURST STARK COUNTY HOMES LLC STARK METRO HSG AUTH STARK COUNTY HOMES LLC STARK METRO HSG AUTH STARK RENTALS LLC STELLA PHILABAUM STEPHANIE DIEXMANN STEPHANIE DIEXMANN STEPHANIE DIEXMANN STEPHANIE DIEXMANN STEPHEN ALDERT STEPHEN ALDERT STEPHEN ALDERT STEPHEN CHEUVRONT STEPHEN CHEUVRONT STEPHEN FILLIEZ STEPHEN MUTO STEPHEN MUTO STEPHEN MUTO STEVEN DALTON STEVEN DALTON STEVEN MATHEWSON STEVEN ROBERSON STEVEN YODER
2896-007 48817-002 19146-002 28715-001 24245-003 25517-001 11214-007 17002-004 12870-003 38085-002 7148-001 28178-007 16903-003 16902-004 31995-002 31790-005 5147-004 6659-001 16482-004 6659-001 16482-004 6659-001 16482-004 24744-002 24744-002 24744-002 34724-004 24794-002 34734-004 21187-004 21187-004	SOUTHWEST CANTON PROPERTIES LLC STACIE WHITACRE STACY DALTON STARK COUNTY HOMES LLC STARK COUNTY HOMES LLC STARK METRO HSG AUTH STARK RENTAIS LLC STELLA PHILABAUM STEPHANIE DIEKMANN STEPHANIE DIEKMANN STEPHANIE DIEKMANN STEPHEN ERJUAWIN STEPHEN ALBERT STEPHEN ALBERT STEPHEN ALBERT STEPHEN ALBERT STEPHEN ALBERT STEPHEN ALBERT STEPHEN CHEUVRONT STEPHEN FILLIEZ STEPHEN MAGGIORE STEVEN MATHEWSON STEVEN MATHEWSON

1820 MINERVA CT NW	CANTON OH 44709	268.54	23.25	32.1
1008 6TH ST NW	CANTON OH 44703	519.63	133.4	148
4642 7TH ST NW	CANTON OH 44708	13,85	13.34	0
2575 CATHY DR NE 1521 ROWLAND AVE NE	CANTON OH 44705 CANTON OH 44705	121.63 176.16	118.19 52.93	0 66.22
332 POPLAR AVE NW	CANTON OH 44703 CANTON OH 44708	68.11	52.95 17.66	00.22 17.18
2831 BLAIR PL SW	CANTON OH 44708	497.47	111.32	134.15
1805 HAMMOND AVE SW	CANTON OH 44706	160,89	47.75	43.96
1025 ARLINGTON AVE SW	CANTON OH 44706	654.74	234,79	273.8
921 CLARENDON AVE SW	CANTON OH 44710	190.37	71.34	78.18
3415 YALE AVE NW	CANTON OH 44709	142.87	22.58	30,49
1450 PLAIN AVE NE	CANTON OH 44714	43.11	6.66	9.18
2903 6TH ST NW	CANTON OH 44708	282.12	23.23	32.05
5004 15TH ST SW	CANTON OH 44710	180.72	112.12	0
346 21ST ST NW	CANTON OH 44709	69,3	20.66	20.5
2540 16TH ST NE	CANTON OH 44705	123.11	30.99	31,26
2705 2ND ST SE	CANTON OH 44707	244.09	129.1	0
1215 SHADYSIDE AVE SW	CANTON OH 44710	406.17	37.54	49.21
1117 15TH ST NW-19	CANTON OH 44703	556.24	100.01	117.51
1351 IVYDALE AVE SW	CANTON OH 44710	206.18	43,49	48.53
4483 19TH ST NW	CANTON OH 44708	91.35	57.46	0
2113 WASHINGTON BLVD NW 1543 WAYNE AVE NE	CANTON OH 44709 CANTON OH 44705	116.83	26.54 72,49	29.75 85.87
817 IRONWOOD ST SW	CANTON OH 44705 CANTON OH 44705	381.34 19.1	17.4	85.67 0
1626 GARFIELD AVE SW	CANTON OF 44706	279.29	56.74	67.49
2510 41ST ST NW	CANTON OH 44709	96.6	65.76	0/.45
1432 HOMER AVE NW	CANTON OH 44703	130,69	46.5	55.68
711 8TH ST NW	CANTON OH 44703	346.75	45.75	63,79
2915 VERA PL NW	CANTON OH 44708	378.34	81.18	98.52
3104 FRANCIE AVE NW	CANTON OH 44718	381.64	618,02	0
2317 11TH ST SW	CANTON OH 44706	389.81	34.28	46.88
1028 ROSLYN AVE SW	CANTON OH 44710	334,52	42.87	56.91
3610 MARKET AVE N	CANTON OH 44714	48.01	30.35	15,96
2417 TUSCARAWAS ST E	CANTON OH 44707	52.54	8.61	11.42
1701 BRYAN AVE SW	CANTON OH 44706	441.4	113.04	133,72
1809 BECHEL PL NW	CANTON OH 44708	269.66	44.64	40.43
2118 TANNER AVE SW	CANTON OH 44706	43,11	6,66	9.18
1037 GARFIELD AVE SW	CANTON OH 44706	63.43	12.24	23.05
5947 DRENTA CIR SW	NAVARRE OH 44662	44.1	42.4	0
1228 MCGREGOR AVE NW	CANTON OH 44703	1127.57	464.78	573.09
511 BOYLAN AVE SE	CANTON OH 44707	257.09	35.67	47
517 HIGH AVE SW 2111 SPRING AVE NE	CANTON OH 44707 CANTON OH 44714	508.43 44.76	110.46 6.89	138.46 9.73
1814 HENRY AVE SW	CANTON OH 44714 CANTON OH 44706	162.55	95.4	119.45
2526 PERRY OR SW	CANTON OH 44706	134.27	82.71	115,45
6878 TIMBERCREEK AVE NE	CANTON OH 44721	391.62	219.44	ŏ
810 LAWRENCE RD NE	CANTON OH 44704	424.7	53,24	70,61
1335 WOODLAWN AVE NW	CANTON OH 44708	134.83	89.58	0
1122 DARTMOUTH AVE SW	CANTON OH 44710	353,11	67.1	68.57
5573 CARRIAGE LANE AVE NE	CANTON OH 44721	65.67	62.27	0
1714 MAPLE AVE NE	CANTON OH 44705	368,69	99.43	124.24
2019 KIRK CT NW	CANTON OH 44709	622.86	103.18	132.86
2701 ELROD AVE NE	CANTON OH 44705	997.99	382.84	453.23
2530 AVALON AVE NE	CANTON OH 44705	85.46	85.46	0
2630 BALDWIN AVE NE	CANTON OH 44705	320.68	60.06	60.62
3028 REGENT AVE NE	CANTON OH 44705	96.67	91,57	0
2221 9TH ST NW	CANTON OH 44708	9.19	2.22	2.9
1221 SPANGLER RD NE	CANTON OH 44714	172.55	58,95	0
4928 BARRIE AVE NW	CANTON OH 44708 CANTON OH 44708	177.17 97,02	107.92	0 20.43
1445 W VALENTINE CIR NW 1213 SARATOGA AVE SW	CANTON OH 44708	343.83	37.91 340.43	20.45
1516 VASSAR AVE NW	CANTON OH 44703	456,47	133.29	152.64
1024 19TH ST NE	CANTON OH 44714	185.12	122.35	29,73
1026 19TH ST NE	CANTON OH 44714	91.11	36.89	29.73
515 9TH ST NW-17	CANTON OH 44703	658.51	86,91	103,88
1311 3RD ST NE	CANTON OH 44704	471.74	69.32	78.87
1241 WORLEY AVE NW	CANTON OH 44703	417.1	54,37	71.6
1139 11TH ST NW	CANTON OH 44703	343.03	51.95	69.87
2809 16TH ST SW	CANTON OH 44706	291.32	30.8	43.07
1635 CLARENDON AVE SW	CANTON OH 44706	103.85	306.45	377.87
4841 ARBOR RD SW	CANTON OH 44710	138.01	155.59	0
1233 17TH ST NE	CANTON OH 44705	303.07	67,1	79,95
4329 DUEBER AVE SW	CANTON OH 44706	181.85	277	0 24 FA
910 BEDFORD AVE SW	CANTON OH 44710	331,66	34.58	47.45
245 SMITH AVE SW	CANTON OH 44706	43.11	6.66 6.66	9,18
806 38TH ST NW 2020 BOLLINGER AVE NE	CANTON OH 44709 CANTON OH 44705	43.11 351.74	6.66 84,68	9.18 103.14
2020 BOLLINGER AVE NE 1644 32ND ST NE	CANTON OH 44705	591.93	362.22	105.14
1616 41ST ST NW	CANTON OH 44714 CANTON OH 44709	11,81	1.83	2.52
812 12TH ST NW	CANTON OH 44703	347.35	81,28	100.49
2314 16TH ST NE	CANTON OH 44705	260.28	22.95	30.96
1128 16TH ST NW	CANTON OH 44703	63.01	13,63	18.6
1846 7TH ST NE	CANTON OH 44704	223.17	58.04	67.17
1206 WHIPPLE AVE NW	CANTON OH 44708	933.75	440,41	0

36685-001	SUBURBAN THOMAS COMPANY LLC	4037 HILLS & DALES RD NW	CANTON OH 44708	363.21	153.47	0	D
30601-004	SUMMIT AFFORDABLE HOUSING LLC	1404 OXFORD AVE NW	CANTON OH 44703	333.7	86.68	85.09	D
48827-003	SUNNY FLETCHER	6514 CANDLESTICK AVE NE	CANTON OH 44721	38.2	34.8	0	Ď
23844-001	SUPRIX CUNNINGHAM	3408 31ST ST NE	CANTON OH 44705	345.76	38.07	52.4	0
23990-004	SUSAN ABBONIZIO	2603 FLETCHER AVE NE	CANTON OH 44705	303.53	70,38	82.2	0
22816-005	SUSAN PRESTIER	2407 INDIANA WAY NE	CANTON OH 44705	344.01	35.67	47	0
36659-001	SUZANNE YINGLING	2825 MARLIN AVE NW	CANTON OH 44708	38.2	34.8	0	0
15538-001	SYLVESTER NEWKIRK	1040 HOFFMANN CT NE	CANTON OH 44705	276.53	25.97	36.34	0
11004-003	SYPOLT PROPERTIES LLC	2611 3RD ST NW	CANTON OH 44708	357.75	197.42	246.3	0
16964-006	TABATHA KIRKHAM	1214 MILFORD ST NE	CANTON OH 44714	181.92	91,27	0	0
24275-003	TALICIA WILLIAMS	2544 COVENTRY BLVD NE	CANTON OH 44705	291,35	32.44	44.1	0
13137-003	TAMMY BELKNAP	222 MOHAWK AVE NW	CANTON OH 44708	18.3	16.67	0	õ
							0
38726-002	TAMSAL LLC	2565 BLAKE AVE NW	CANTON OH 44718	94.36	38.64	0	
38727-002	TAMSALLLC	2573 BLAKE AVE NW	CANTON OH 44718	84.09	76.74	0	0
10758-003	TANYA WEBSTER	828 BELLFLOWER AVE NW	CANTON OH 44708	328.7	200,26	0	0
952-003	TAVON CASTLE	716 DUEBER AVE SW	CANTON OH 44706	26.18	5.83	7.38	0
39363-003	TAYLOR RUSS	3900 22ND ST NW	CANTON OH 44708	116.88	78.75	0	0
33056-001	TEDD BOL	4104 PAIGE AVE NW-06	CANTON OH 44709	90.49	59.82	0	0
22839-002	TERESA BAIR	3131 19TH ST NE	CANTON OH 44705	347.89	59.98	70.91	0
22226-001	TERESA MANN	2204 21ST ST NE	CANTON OH 44705	248.21	22.51	31.56	õ
19754-003	TERRY THOMPSON	204 CORNELIA AVE NE	CANTON OH 44704	168.11	38.55	41.51	0
29872-002	THE WILLIAM L KNOP III LIVING TRUST	1401 19TH ST NW	CANTON OH 44709	50	58.33	73.57	0
16118-002	THEADORE SMITH	1122 12TH ST NE	CANTON OH 44705	602.44	184.56	214.97	0
13104-001	THELMA SCHUMACHER	719 TERRACE AVE NW	CANTON OH 44708	21.01	19.14	0	0
17779-003	THEO PLOTHE	722 26TH ST NE	CANTON OH 44714	249,41	52,86	60,21	0
4429-001	THEODORE GALLAGHER	1338 HENRY AVE SW	CANTON OH 44706	48.72	8.88	12.57	0
35971-005	THOMAS DEMARCO	440 37TH ST NW	CANTON OH 44709	356.74	42.53	57.15	0
8446-002	THOMAS HUGHES	3720 TUSCARAWAS ST W	CANTON OH 44708	90.32			0
					46.47	40.45	
13837-001	THOMAS BENNETT	1210 WARNER RD SE	CANTON OH 44707	51.75	8.34	11.02	0
25517-002	THOMAS DALO	3028 REGENT AVE NE	CANTON OH 44705	154.5	90,26	Ô	0
23386-002	THOMAS FLORA	2322 MORRIS AVE NE	CANTON OH 44705	446.43	136.36	158.37	0
387-004	THOMAS GRAFTON	615 COOK AVE SW	CANTON OH 44707	645,18	151.68	179.2	300.08
26267-003	THOMAS SHAHAN	1210 WALLACE AVE SE	CANTON OH 44707	480.26	8.63	351.87	0
12652-004	THOMAS SHIVELY	163 VICTORIA AVE NW	CANTON OH 44708	24.4	22.7	0	0
2655-002	THOMAS SHOLL	2513 ANDERSON PL SW	CANTON OH 44710	226.82	58.68	57.93	0
17963-003	THOMAS WINTER	1420 23RD ST NE	CANTON OH 44714	40.58	6.25	8.62	0
45299-002	THOMAS WOOD	1311 CHANTILLY CIR NE	CANTON OH 44721	19.1	17.4	0	0
11413-003	THREE ARROWS ENTERPRISES LLC	501 ARLINGTON AVE NW	CANTON OH 44708	391.55	51.99	66.42	0
30958-002	TIFFANY DEMMEL	1237 13TH ST NW	CANTON OH 44703	43.11	6.66	9.18	0
3534-002	TIMOTHY BECK	3011 12TH ST SW	CANTON OH 44710	359.78	85.64	107,92	0
2850-003	TIMOTHY BECK	913 CLARENDON AVE SW	CANTON OH 44710	338.7	35.67	47	0
4430-001	TIMOTHY GALLAGHER	1342 HENRY AVE SW	CANTON OH 44706	296.02	48,53	60,45	0
22325-002	TIMOTHY JOHNSTON	2340 22ND ST NE	CANTON OH 44705	324.85	70.91	90.99	ő
25134-002	TIMOTHY KELL	3026 ROOSEVELT AVE NE	CANTON OH 44705	355.95	196.57	0	0
37936-001	TIMOTHY MULROY	2902 ACACIA DR NW	CANTON OH 44718	176.74	135.21	0	0
22808-002	TINA BELL	1644 SUPERIOR AVE NE	CANTON OH 44705	159.06	58.22	\$5.76	0
51474-002	TINA FORTUNE	848 34TH ST NW UNIT 3	CANTON OH 44709	283.31	105,91	127.74	0
39466-003	TINA KRANER	4945 DUNKEITH WOODS DR NW	CANTON OH 44708	139.3	224.14	0	0
11028-002	TIRON JESTER	2622 4TH ST NW	CANTON OH 44708	301.43	32.3	43,05	0
1547-005	TNG INVESTMENTS LLC	618 PARK AVE SW	CANTON OH 44706	1310.85	302.65	360,96	609.16
14596-003	TODD BAILEY	3219 4TH ST SE	CANTON OH 44707	209.64	134.87	0	0
51358-002	TODD BROWN	6740 BRIDGESTONE CIR NE	CANTON OH 44721	281.75	129.24	0	0
39413-003	TODD MILLER	2620 16TH ST NW	CANTON OH 44708	160.42	123	0	0
27282-006	TOMASA GONZALEZ	1314 PENROSE CT NE	CANTON OH 44714	726.97	274.7	355.11	0
31646-004	TONETTA LINTON	911 RIDGE RD NW	CANTON OH 44703	391.48	73.42	95.16	0
24689-004	TONYA SEPHUS	1623 SPANGLER RD NE	CANTON OH 44714	978.33	964.73	0	0
10135-007	TOP TIER PROPERTIES OHIO INC	515 KENNET CT NW	CANTON OH 44708	751.24	381.27	519.21	0
10678-005	TOWNSHIP HOMES LTD	1023 OAK AVE NW	CANTON OH 44708	753.37	383.22	196.07	0
1569-002	TRACY MYERS PARSON	2015 7TH ST SW	CANTON OH 44706	492.63	91.26	99.09	o
25146-003	TRACY PYLE	3222 ROYAL AVE NE	CANTON OH 44705	118.03	59.82	99.09 O	ŏ
11658-004	TRAVIS HARE	2437 11TH ST NW	CANTON OH 44708	448.36	32.39	43.99	0
2940-004	TRENT BROADHEAD	933 DARTMOUTH AVE SW	CANTON OH 44710	43.11	6.66	9.18	0
14284-003	TRINA MENEFEE	301 COLE AVE SE	CANTON OH 44707	194.91	82.09	0	0
44527-002	TRIPLE R ASSOCIATES LTD	4321 TUSCARAWAS ST W	CANTON OH 44708	197.78	71.91	34.21	0
28539-005	TRUE LEGACY HOMES LLC	1258 MINERVA CT NW	CANTON OH 44703	237.57	30,97	31,94	0
11585-002	TUNG NGUYEN	2411 9TH ST NW	CANTON OH 44708	43.11	6.66	9.18	0
19468-006	TWO DANS SYRACUSE PROPERTIES LLC	1710 4TH ST NE	CANTON OH 44704	604.15	156.57	188,8	0
29961-003	TYLER FLETCHER	1109 18TH ST NW	CANTON OH 44703	98.18	18.5	25.14	0 0
11023-006	TYLER GAMBLE	347 CLARENDON AVE NW	CANTON OH 44708	795.11	322.53	385.52	0
4607-009	TYLER SEELEY	1443 GARFIELD AVE SW	CANTON OH 44706	385.2	101.53	120.26	0
20298-001	UNITED STEEL WORKERS	733 HAMILTON AVE NE	CANTON OH 44704	36.37	13.7	19.27	0
23603-002	US BANK TRUST NATIONAL ASSOCIATION	2210 BROWNLEE AVE NE	CANTON OH 44705	73.69	24.76	22,59	0
10708-007	VAN EPPS HOMES LLC	1125 BRANT AVE NW	CANTON OH 44708	360.29	61.17	32.05	0
9315-002	VAN EPPS HOMES LLC	3120 2ND ST NW	CANTON OH 44708	311,4	38.42	50.23	0
21854-001	VERNON SMITH	1734 OHIO AVE NE	CANTON OH 44705	129.93	33,3	42.09	ō
31057-004	VESTER FRAZIER	1549 FULTON RD NW	CANTON OH 44703	895.41	74.72	89.35	719.44
3943-003	VICLOSEY	1120 ROSLYN AVE SW	CANTON OH 44710	25	15	10	715,44
29252-002	VICKI SHOENFELT	1588 25TH ST NW	CANTON OH 44709	404.68	40.3	54	0
21851-001	VICTORIA WAIDMAN	1730 BERNICE CT NE	CANTON OH 44705	291.62	32.47	44.16	0
2803-006	VINCE FRUSTACI	3001 7TH ST SW	CANTON OH 44710	572.05	61.72	71.57	431.96
19093-008	VPJD LLC	1815 VIRGINIA PL NE	CANTON OH 44705	430.51	58.03	73.21	0
22817-002	VPID LLC	2411 INDIANA WAY NE	CANTON OH 44705	321.09	44.32	54.86	0
31940-004	VPID LLC	811 TROY PL NW	CANTON OH 44708	183.06	26.18	35.87	0
	W W GRAINGER CO INC	1721 6TH ST SW	CANTON OH 44706	723.6	502.5	0	0
2220770-001		_,		,	55215	U	

25861-001	WALTER CRAVEN	3911 MIDDLEBRANCH AVE NE	CANTON OH 44705	68.86	63.76	0	0
21933-003	WALTER E MOORE	1923 ROOT AVE NE	CANTON OH 44705	523.13	98.12	126.31	0
54232-002	WALTER SIMMONS	337 33RD ST SW	CANTON OH 44706	144.03	80,79	0	o
31183-002	WARREN KETTLER	1255 PERKINS CT NW	CANTON OH 44703	48.06	7.58	10.31	0
24071-003	WAYNE MARION	2625 KIRBY AVE NE	CANTON OH 44705	97.82	16.99	24.12	C
16604-006	WE ARE THE CHAMPIONS LLC	1322 STRUBLE AVE NE	CANTON OH 44705	674,42	134.14	152,97	370.31
865-007	WEALTH CHOICES LLC	710 PROSPECT AVE SW	CANTON OH 44706	86.22	13.32	18.36	0
20533-013	WEALTH MAGNET LLC	1846 7TH ST NE	CANTON OH 44704	378.55	70.56	90.65	0
1844-003	WELCOME HOME PROPERTIES, LLC	110 ARLINGTON AVE SW	CANTON OH 44706	424,85	77.23	102.28	٥
41803-004	WESLEY PAYNE	513 CHARLOTTE AVE SE	CANTON OH 44707	0	103.89	0	0
1988-002	WESTERN STARK REALTY	3003 6TH ST SW	CANTON OH 44710	277.92	23.99	32,79	0
39298-006	WHATEVER IT TAKES ENTS LLC	1906 LAKESIDE AVE NW	CANTON OH 44708	1027.3	400.08	331.11	279.6
6542-004	WILBUR CROSTON	1806 SANDWITH AVE SW	CANTON OH 44706	709.33	167.44	198.8	0
35462-002	WILHELM FUSS	3441 NORMAN AVE NW	CANTON OH 44709	355.02	68.84	80.27	0
29542-004	WILLIAM CLARK	2020 FERNDALE RD NW	CANTON OH 44709	511.78	106.09	118.31	273,78
1208-002	WILLIAM CUPPLES	1919 10TH ST SW	CANTON OH 44706	342,72	104.61	121.35	0
30562-004	WILLIAM HENDRICKS	1418 PIPER CT NW	CANTON OH 44703	292.12	32.54	44.31	0
37479-002	WILLIAM HOLICK JR	1444 EDMEYER AVE NW	CANTON OH 44708	28.28	17.4	9.18	0
11232-005	WILLIAM MATHESS	620 SMITH AVE NW	CANTON OH 44708	307.41	32.3	43.05	0
42344-003	WILLIAM MORGAN II	2095 LONGFELLOW ST NE	CANTON OH 44721	170.35	102.77	0	0
33067-002	WILLIAM NORFOLK	2417 41ST ST NW	CANTON OH 44709	168.6	117.86	0	0
27677-004	WILLIAM SHARRARD	311 MASON PL NW	CANTON OH 44703	650.26	96.59	114.67	0
29296-002	WILLIAM SHARRARD	1335 25TH ST NW	CANTON OH 44709	153,44	42,52	45.66	0
43103-003	WILLIAM TURNBOW	1655 N POINTE DR NW	CANTON OH 44708	19.1	17.4	0	0
17430-002	WILLIAM WILSON JR	1600 ROWLAND AVE NE	CANTON OH 44705	246.95	24,44	32,88	0
25684-002	WOODLAND PROPERTY MANAGEMENT	2518 CATHY DR NE	CANTON OH 44705	205.69	109.26	0	0
25355-003	WOODLAND PROPERTY MANAGEMENT	2305 40TH ST NE	CANTON OH 44705	121.1	58.38	0	0
25783-004	WOODLAND PROPERTY MANAGEMENT	3826 ROYAL AVE NE	CANTON OH 44705	118.03	59.82	0	0
3259-002	XTREME CONCEPTS LLC	700 MARYLAND AVE SW	CANTON OH 44710	357.86	50.81	64.74	0
2403-003	YELLOWFIN PROPERTIES LLC	2311 GRIGSBY PL SW	CANTON OH 44705	267,69	23.89	32.24	0
40005-003	ZACHARY FRUCHEY	4715 13TH ST NW	CANTON OH 44708	19.67	18.92	0	0
22869-006	ZACHARY MITCHELL	2410 WILLOWROW AVE NE	CANTON OH 44705	433.01	67.57	80.19	0
1444-004	ZACHARY STEWART	1021 GREENFIELD AVE SW	CANTON OH 44706	27.75	4.29	5.91	0
18568-003	Z8R PROPERTIES LLC	1403 MAPLE AVE NE	CANTON OH 44705	117.64	44.9	39.92	0
41299-002	ZEST DEVELOPMENT LLC	2829 WHIPPLE AVE NW	CANTON OH 44708	44,1	42.4	0	0

WILLIAM V. SHERER II, MAYOR

9130) 24 C#

September 24, 2024

CITY OF CANTON, OHIO

Canton City Council Council Office Canton, OH 44702

RE: Request for Legislation – 34th Street NW Area Water Main Replacement and Roadway Improvements Project – Change Order No. 2 - Final

Dear Madam President and Honorable Members:

Last year, the City entered into contract with Wenger Excavating, Inc. in the amount of \$2,493,449.70 for the above-named project. Change Order No. 1 was approved after it had been determined to extend the paving of 34^{th} Street NW from Shanabruck Ave. to Frazer Ave, at a cost of \$114,771.40. In order to close the project out, it has been necessary to adjust item quantities to more accurately reflect actual field measured quantities required during the project. Change Order No. 2 – final is the net effect of a reduction to the Water Department's portion of \$72,183.29, and an increase to the Engineering Department's (Capital) portion of \$187,918.89. This has resulted in Change Order #2 - Final to be an overall increase of \$115,735.60, which brings the total cost of the project to \$2,723,956.70. An appropriation transfer is needed in order to cover the Capital portion of the project.

Therefore, I hereby request legislation that does the following:

- 1. Authorizes the Mayor and/or Director of Public Service to enter into contract Change Order No. 2 - final for the 34th Street NW Area Water Main Replacement and Roadway Improvements Project with Wenger Excavating, Inc. in the amount of \$115,735.60.
- 2. Authorizes and directs the Auditor to pay any and all moral obligations related to this change order that take place prior to the finalization of said change order.
- 3. Makes the following appropriation transfers amending Ordinance 61/2024 as amended:

FROM:	4501 202018	4 th St. SE Bridge Replac	(\$145,000.00)
FROM:	4501 202023	10 th St. NE Realign & Ckise W&L	(\$42,918.89)
TO:	4501 207067	34 th Str Area Wtr Mn Repl Proj – Other	\$187,918.89

4. Authorizes the Auditor to draw warrants upon receipt of vouchers duly approved by the proper department authority.



5. Declares this ordinance to be an emergency measure.

Please do not hesitate to contact me if you have any questions.

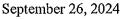
Respectfully,

John M. Highman, Jr. Director of Public Service

 cc: William V. Sherer II, Mayor Jason Reese, Law Director Mark Crouse, Finance Director Tyler Converse, Superintendent of Water Chris Barnes, City Engineer John Slebodnik, Chief Deputy Auditor Andrew Roth, Director of Purchasing







Canton City Council Council Chambers Canton, OH 44704

RE: Legislation Request -2024 Fair Housing Assistance Award

Dear Madame President and Honorable Members:

The City's Fair Housing Office was awarded \$67,900.00 in Fair Housing Assistance grant funds. These grant funds can only be utilized in the areas of Case Processing, Administrative Costs and Training. In order to spend these funds, a supplemental appropriation is necessary.

Therefore, I am hereby requesting legislation that does the following:

- 1. Authorizes the City to receive Fair Housing Assistance Grant Funds from the Department of Housing and Urban Development (HUD).
- 2. Makes the following supplemental appropriation amending Ord 61/2024 as amended:

FROM: Unappropriated balance of the 2215 Fair Housing Assistance Program Fund (\$67,900.00).

- TO: 2215 505010 Fair Housing Department Other \$67,900.00.
- 3. Authorizes the Auditor to draw his warrants upon receipt of vouchers duly approved by the proper departmental authority.
- 4. Declares this ordinance to be an emergency measure.

Due to the upcoming Council schedule, I respectfully request <u>second reading consideration of the</u> <u>ordinance resulting from this communication at Council's October 21, 2024 meeting.</u> Please do not hesitate to contact me if you have any questions. Thank you for your consideration.

Respectfully,

John M. Highman, Jr.

John M. Highman, Jr. Director of Public Service

 cc: William V Sherer II, Mayor Mark Crouse, Finance Director Jason P Reese, Law Director John Slebodnik, Chief Deputy Auditor Sherice L. Freeman, Director of Community Development Andrew Roth, Director of Purchasing



• 6 6 9

Phone: 330.489.3283 · www.cantonohio.gov